

Geological Survey of Canada

CURRENT RESEARCH 2001-F7

Baddeleyite U-Pb age of metadiabase near Key Harbour, Britt domain, Grenville Province, Ontario

A. Davidson and O. van Breemen





CURRENT RESEARCH RECHERCHES EN COURS 2001

Purchase pour acheter Titles Article Article

©Her Majesty the Queen in Right of Canada, 2001 Catalogue No. M44-2001/F7E-IN ISBN 0-662-30762-3

Available in Canada from the Geological Survey of Canada Bookstore website at: http://www.nrcan.gc.ca/gsc/bookstore (Toll-free: 1-888-252-4301)

A copy of this publication is also available for reference by depository libraries across Canada through access to the Depository Services Program's website at http://dsp-psd.pwgsc.gc.ca

Price subject to change without notice

All requests for permission to reproduce this work, in whole or in part, for purposes of commercial use, resale, or redistribution shall be addressed to: Earth Sciences Sector Information Division, Room 200, 601 Booth Street, Ottawa, Ontario K1A 0E8.

Baddeleyite U-Pb age of metadiabase near Key Harbour, Britt domain, Grenville Province, Ontario

A. Davidson and O. van Breemen

Continental Geoscience Division

Davidson, A. and van Breemen, O., 2001: Baddeleyite U-Pb age of metadiabase near Key Harbour, Britt domain, Grenville Province, Ontario; Radiogenic Age and Isotopic Studies: Report 14; Geological Survey of Canada, Current Research 2001-F7, 11 p.

Abstract

Many occurrences of metadiabase in the parautochthonous belt of the Grenville Province in Ontario have a geochemical signature indistinguishable from that of Sudbury diabase in the adjacent Superior and Southern provinces, and some bodies close to the Grenville Front are known to have the same ca. 1.24 Ga age. However, dating of baddeleyite in metadiabase with Sudbury-type chemistry from a small mass enclosed in orthogneiss near Key Harbour shows it to be at least 200 Ma older than Sudbury diabase, which casts doubt on the use of rock chemistry as a correlation tool for tracing the extent of Sudbury metadiabase within the parautochthon. Despite this, the common chemical signature of metadiabase of whatever age in the parautochthonous footwall of the allochthon boundary thrust zone serves as a distinction from the 1.17–1.15 Ga coronitic metagabbro in the hanging wall, the two being spatially mutually exclusive.

Résumé

De nombreuses métadiabases observées dans le Parautochtone de la Province de Grenville en Ontario présentent une signature géochimique qui ne peut être différenciée de celle des diabases de Sudbury présentes dans les secteurs limitrophes de la Province du lac Supérieur et de la Province du Sud. En outre, certaines de ces métadiabases situées à proximité du front de Grenville sont également du même âge (env. 1,24 Ga) que les diabases de Sudbury. Cependant, la datation de la baddeleyite contenue dans la métadiabase d'une petite masse encaissée dans des orthogneiss près de Key Harbour indique un âge plus ancien d'au moins 200 millions d'années que celui des diabases de Sudbury, bien que les deux lithologies présentent des compositions chimiques semblables. Ce résultat remet donc en question l'utilité de la composition chimique des roches comme outil de corrélation afin de définir l'étendue des diabases de Sudbury dans le Parautochtone. Malgré cela, la signature chimique habituelle des métadiabases de tous âges présentes dans le Parautochtone, dans le mur de la zone limite de chevauchement de l'Allochtone, permet de différencier celles-ci des métagabbros coronitiques âgés de 1,17 à 1,15 Ga que l'on observe dans le toit de cette zone tectonique, les deux groupes occupant des espaces distincts.

INTRODUCTION

It can be implied that where specific rock units are present on both sides of a tectonic boundary, the two blocks of crust containing them were adjacent to one another when these rocks were deposited or emplaced. Conversely, the restriction of a particular rock unit to one side of a tectonic boundary may indicate that one block is allochthonous with respect to the other. In the Grenville Province, the Grenville Front is an example of the first case, and the allochthon boundary thrust zone farther southeast within the province, an example of the second (Rivers et al., 1989). Bethune (1993, 1997) and Dudás et al. (1994) confirmed earlier suggestions (e.g. Palmer et al., 1977; Frarey, 1985) that olivine diabase dykes of the

Sudbury swarm occur on both sides of the Grenville Front, and Ketchum and Davidson (2000), using the distinctive chemistry of these dykes to trace them southeastward within the Grenville Province, established that they do not occur in the hanging wall of the allochthon boundary thrust.

In the Southern Province, southeast-trending, vertical, olivine diabase dykes of the Sudbury swarm (Fahrig et al., 1965) are unmetamorphosed and are deformed only to the extent that they are cut by faults that have only minor lateral offsets. Primary baddeleyite in diabase of this swarm has been dated at ca. 1.24 Ga (Krogh et al., 1987; Dudás et al., 1994), an age that precedes major deformation and metamorphism in the neighbouring part of the Grenville Province (**Fig. 1**). In the region between Georgian Bay and Sudbury, dykes of this swarm, despite disruption at the Grenville Front, can be traced for several kilometres into the Grenville Province where they become increasingly deformed and metamorphosed (Bethune, 1993, 1997; Bethune and Davidson, 1997). For metadiabase in the Grenville Front tectonic zone (Fig. 1), Dudás et al. (1994) reported U-Pb baddeleyite ages similar to those obtained for Sudbury diabase in the Southern Province, and late Grenvillian (ca. 1000 Ma) metamorphic ages on secondary zircon from the same rocks.

Whole-rock geochemistry of Sudbury diabase is distinctly enriched in K, Fe, P, Ba, S, light rare-earth elements and other high field-strength elements compared to diabase of most other dyke swarms in the Canadian Shield (Fahrig et al., 1965; Condie et al., 1987). Bethune (1993) showed that this characteristic chemistry is maintained in metadiabase in the hanging wall of the Grenville Front. Ketchum and Davidson (2000) used this characteristic among unconnected metadiabase masses and dyke remnants in Britt domain and elsewhere to extend the range of the Sudbury swarm for 100 km or more southeast of the front, far beyond the limit established on the basis of age determination (Fig. 1). They also showed that mafic rocks with this chemistry do not appear to continue beyond a major, southeast-dipping high-strain zone, above which coarse-grained coronitic metagabbro, itself absent in the footwall of this zone, has a different, less enriched whole-rock chemistry and whose age has been determined to be ca. 70 to 90 Ma

younger than Sudbury diabase (1170 \pm 30 Ma, Davidson and van Breemen, 1988; van Breemen and Davidson, 1990; 1152 \pm 2 Ma, Heaman and LeCheminant, 1993). This high-strain zone is also the locus of the first appearance, southeast of the front, of remnants of retrograded eclogite, and is taken as the locus of the allochthon boundary thrust zone, marking the southeastern boundary of parautochthonous rocks within this part of the Grenville Province.

At this point it is necessary to discuss an alternative age interpretation for the coronitic metagabbros discussed above. Whereas Indares and Dunning (1997) argue for an older age of 1211 Ma with large uncertainties and allowing overlap with Sudbury dyke ages, we consider this interpretation to be unlikely for the following reasons. Davidson and van Breemen's regression of U-Pb baddeleyite analyses from four samples was anchored to a zircon metamorphic age of 1060 Ma and did not take into account a likely component of recent Pb-loss. Their 1170 Ma upper intercept age was therefore likely to be high, not low. Heaman and LeCheminant subsequently found magmatic zircon in one of these metagabbros and a best fit regression line through five single zircon analyses, three of which were nearly concordant, yielded the age of 1152 Ma (*see* above). Their single baddeleyite analysis plots on the regression line with a ²⁰⁷Pb/²⁰⁶Pb model age of 1139 Ma, which is identical to the maximum ²⁰⁷Pb/²⁰⁶Pb age reported by Davidson and van Breemen. There is, therefore, consistent isotopic evidence for an 1160–1150 Ma igneous age for all these coronitic gabbros, not only from separate samples, but also from distinct U-Pb mineral systems. In addition, it is noted that the error ellipse of one of the baddelyite analyses reported by Indares and Dunning (1997, Fig. 3c) for coronitic metagabbro intersects concordia at 1142 Ma.

It is not practicable to date enough samples of metadiabase and metagabbro to pin down the boundary on a geochronological basis; even if it were, it is commonly observed in thin section that primary baddeleyite in these rocks has been completely converted to zircon during Grenvillian metamorphism,

Purchase pour nformation acheter Titles Article Article

thus making it unlikely that primary igneous crystallization ages could be obtained. Using characteristic whole-rock chemistry as a proxy for precise age determination is thus probably the best alternative, although it does not necessarily follow that all chemically similar rocks have the same age.

In Britt domain, several masses of amphibolite and metadiabase are well exposed along the rocky shores of Georgian Bay in the vicinity of Key Harbour, some 50 km southeast of the Grenville Front (Fig. 1; Davidson and Bethune, 1988; Corrigan et al., 1994). A thin section of a sample collected from the little-altered core of one of these metadiabase masses revealed not only the presence of primary baddeleyite in the cores of partial pseudomorphs of polycrystalline zircon after formerly larger baddeleyite crystals, but also small grains or small aggregates (three or four prisms) of fresh baddeleyite, including long, thin, curved, hair-like crystals (Fig. 2), that are not associated with secondary zircon. It was noted that most unaltered baddeleyite occurs within the sodic outer parts of plagioclase laths, and that polycrystalline zircon pseudomorphs are generally associated with secondary biotite surrounding Fe-Ti oxide grains or occur at plagioclase grain boundaries. The host rock is a classic coronite; it contains relics of primary olivine surrounded by successive rinds of orthopyroxene, clinopyroxene, and garnet symplectite, and the cores of its primary plagioclase laths are clouded with dark spinel dust. It is in every way like metadiabase in the southeasternmost parts of continuously traced Sudbury dykes within the Grenville Province, some 20 km to the northwest (see Bethune and Davidson, 1997, Fig. 1). Moreover, its whole-rock chemistry conforms to that of typical Sudbury diabase (Fig. 3). The metadiabase body in question underlies all of an islet, some 20 m in diameter, in a channel along the north shore of Georgian Bay, 4 km west-northwest of Key Harbour. The nearest islands and peninsulas are underlain by uniform granitoid orthogneiss with K-feldspar megacrysts, migmatitic in part, and similar in aspect to the nearby Mann Island granodiorite, which has been dated at ca. 1442 Ma (Corrigan et al., 1994). A large sample of this metadiabase was collected for U-Pb analysis in order to test whether the Sudbury mafic dyke swarm continues southeast of the Grenville Front tectonic zone into Britt domain.

Information

GEOCHRONOLOGY

The extract of non-magnetic heavy minerals from a sample of the metadiabase described above was composed mainly of zircon in the form of polygonal or columnar aggregates of 1–2 mm grains, the aggregates being pseudomorphous after single baddeleyite crystals, a very few of which retained small remnants of primary baddeleyite in their cores. In addition, clean, light brown, baddeleyite prism fragments made up about 2% of the extract. It is of interest to note that, unlike separates obtained by Davidson and van Breemen (1988) from coronitic metagabbro that contained mainly rough-surfaced baddeleyite crystals from which secondary zircon had broken away during crushing, all the baddeleyite grains mixed in with polycrystalline zircon pseudomorphs were broken pieces with smooth prism faces, some with one end retaining terminal crystal faces. In addition, the clean, hair-like crystals noted in thin section were not represented in the separates, and presumably did not survive the crushing procedure, so it is not known whether they represent a generation of baddeleyite different in age to that of the coarser prisms.

For analytical techniques, *see* Nadeau and van Breemen (2001). Three fractions of baddeleyite (A–C) and one of zircon aggregates lacking baddeleyite cores (D) were analyzed (**Table 1**); results are plotted in **Figure 4**. The zircon fraction is 1.4% discordant and has a ²⁰⁷Pb/²⁰⁶Pb age of 1013 \pm 2.4 Ma, within the range of the ²⁰⁷Pb/²⁰⁶Pb ages (985–1032 Ma) obtained by Dudás et al. (1994) for zircon aggregates extracted from Sudbury metadiabase within the Grenville Front tectonic zone to the north. The three baddeleyite analyses, however, are more discordant (4.6–7.4%) and are not collinear, and for this reason do not yield a precise age. Their discordance is likely a mixture of two components: Pb-loss at some stage of Grenville metamorphism and recent Pb-loss as documented in Heaman (1997). The ²⁰⁷Pb/²⁰⁶Pb ages of 1287 Ma, 1343 Ma, and 1454 Ma indicate a minimum age of 1.45 Ga, which is too old to allow the metadiabase to be correlated with the Sudbury swarm. It is conceivable that the larger baddeleyite grains extracted for dating are inherited, although inherited baddeleyite in any rock type has yet to be reported. Assuming that the baddeleyite is

Purchase Information pour acheter Titles Article Article

primary, its isotopic analyses indicate that the metadiabase is at least 200 Ma older than Sudbury diabase. Assuming further that the country rock to the metadiabase is roughly coeval with other igneous rocks in the Britt domain (*see* below), the age of the metadiabase is likely close to 1.45 Ga.

DISCUSSION

The identification of metadiabase with whole-rock chemistry indistinguishable from Sudbury diabase, yet which is in the order of 200 Ma older, casts serious doubt on the technique of using chemistry of unconnected dyke remnants for correlation purposes in order to determine how far into the Grenville Province remnants of the Sudbury swarm extend. None of the dated sample sites is anywhere near the allochthon boundary thrust zone (ABT in Fig. 1), and it is therefore crucial to find sample sites for metadiabase with preserved primary baddeleyite in the immediate footwall of this structure in order to test further whether Sudbury metadiabase remnants extend as far southeast as the allochthon boundary thrust zone.

The older age obtained for the Key Harbour metadiabase sample does not, however, invalidate Ketchum and Davidson's (2000) conclusion that metadiabase with enriched chemistry, distinct from the coarse-grained coronitic metagabbro in the hanging wall, is restricted to the footwall of the allochthon boundary thrust, and that the coronitic metagabbro is restricted to the hanging wall. The ca. 1450 Ma age of the Key Harbour metadiabase, although imprecise, places it in the age range of a number of orthogneiss plutons in the same region (Britt pluton, 1456.5 +8.5/-5.9 Ma, van Breemen et al., 1986; Mann Island pluton, 1442 +7/-6 Ma, Corrigan et al., 1994; King Island pluton, 1467 +11/-7 Ma, Davidson and van Breemen, 1994), and it is not unlikely that it is genetically related. The rocks of this metamorphosed plutonic suite that have been dated are all granitoid (megacrystic granodiorite, quartz monzonite). However, this plutonic suite includes rocks ranging from gabbro and anorthosite through

diorite, monzodiorite, and granodiorite to syenite and granite, suggesting an A-type affinity, particularly in the continuous range of compositions at low silica content. If this character is confirmed by subsequent petrochemical study, then whether this suite represents a typical Andean-type magmatic arc, as suggested by Rivers (1997) and Rivers and Corrigan (2000) will need to be re-evaluated.

If the plutonic rocks and tectonic remnants of coeval metadiabase in the parautochthonous belt are related, then it is important to note that metaplutonic rocks of similar age (e.g. Krogh and Davis, 1969; van Breemen and Davidson, 1990; Timmermann et al., 1997; Nadeau and van Breemen, 1998) are present in the allochthonous terranes structurally above the allochthon boundary thrust zone; however, numerous chemical analyses of metamafic rocks in the allochthonous terranes (e.g. Grant, 1987) have not, so far, revealed any that have the enriched chemistry of metadiabase in the Grenville parautochthon, and all age determinations have yielded ages in the range 1170–1150 Ma.

ACKNOWLEDGMENTS

We thank Klaus Santowski, Jack MacRae, and Diane Bellerive for their contributions in generating the U-Pb isotopic data and Natasha Wodicka for a thorough and helpful review.

REFERENCES

Bethune, K.M.

- 1993: Evolution of the Grenville Front southwest of Sudbury, Ontario, with emphasis on the tectonic significance of the Sudbury diabase dykes; Ph.D. thesis, Queen's University, Kingston, Ontario, 263 p.
- 1997: The Sudbury dyke swarm and its bearing on the tectonic development of the Grenville Front, Ontario, Canada; Precambrian Research, v. 85, p. 117–146.

Bethune, K.M. and Davidson, A.

1997: Grenvillian metamorphism of the Sudbury diabase dyke-swarm: from protolith to two-pyroxene–garnet coronite; Canadian Mineralogist, v. 35, p. 1191–1220.

Condie, K.C., Bobrow, D.J., and Card, K.D.

1987: Geochemistry of Precambrian matic dykes from the southern Superior Province of the Canadian Shield; *in* Matic Dyke Swarms, (ed.) H.C. Halls and W.F. Fahrig; Geological Association of Canada, Special Paper 34, p. 95–108.

Corrigan, D., Culshaw, N.G., and Mortensen, J.K.

1994: Pre-Grenvillian evolution and Grenvillian overprinting of the parautochthonous belt in Key Harbour, Ontario: U–Pb and field constraints; Canadian Journal of Earth Sciences, v. 31, p. 583–596.

Davidson, A. and Bethune, K.M.

1988: Geology of the north shore of Georgian Bay, Grenville Province of Ontario; *in* Current Research, Part A; Geological Survey of Canada, Paper 88-1C, p. 135–144.

Davidson, A. and van Breemen, O.

- 1988: Baddeleyite-zircon relationships in coronitic metagabbro, Grenville Province, Ontario: implications for geochronology; Contributions to Mineralogy and Petrology, v. 100, p. 291–299.
- 1994: U-Pb ages of granites near the Grenville Front, Ontario; *in* Radiogenic Age and Isotopic Studies: Report 8; Geological Survey of Canada, Current Research 1994-F, p. 107–114.

Dudás, F.Ö., Davidson, A., and Bethune, K.M.

1994: Age of the Sudbury diabase dykes and their metamorphism in the Grenville Province, Ontario; *in* Radiogenic Age and Isotopic Studies: Report 8; Geological Survey of Canada, Current Research 1994-F, p. 97–106.

Fahrig, W.F., Gaucher, E.H., and Larochelle, A.

1965: Paleomagnetism of diabase dykes of the Canadian Shield; Canadian Journal of Earth Sciences, v. 2, p. 278–298.

Frarey, M.J.

1985: Proterozoic geology of the Lake Panache–Collins Inlet area, Ontario; Geological Survey of Canada, Paper 83-22, 61 p.

Grant, S.M.

1987: The petrology and structural relations of metagabbros from the western Grenville Province, Canada; Ph.D. thesis, Leicester University, Leicester, United Kingdom, 208 p.

Heaman, L.M.

1997: Global mafic magmatism at 2.45 Ga: remnants of an ancient large igneous province?; Geology, v. 25, p. 299–302.

Heaman, L.M. and LeCheminant, A.N.

1993: Paragenesis and U–Pb systematics of baddeleyite (ZrO₂); Chemical Geology, v. 110, p. 95–126.

Indares, A. and Dunning, G.

1997: Coronitic metagabbro and eclogite from the Grenville Province of western Quebec: interpretation of U–Pb geochronology and metamorphism; Canadian Journal of Earth Sciences, v. 34, p. 891–901.

Ketchum, J.W.F. and Davidson, A.

2000: Crustal architecture and tectonic assembly of the Central Gneiss Belt, southwestern Grenville Province, Canada: a new interpretation; Canadian Journal of Earth Sciences, v. 37, p. 217–234.

Krogh, T.E. and Davis, G.L.

1969: Geochronology of the Grenville Province; in Carnegie Institution of Washington, Yearbook 69, p. 339–341.

Krogh, T.E., Corfu, F., Davis, D.W., Dunning, G.R., Heaman, L.M., Kamo, S.L., Machado, N.,

Greenough, J.D., and Nakamura, N.

1987: Precise U–Pb isotopic ages of diabase dykes and mafic to ultramafic rocks using trace amounts of baddeleyite and zircon; in Mafic Dyke Swarms, (ed.) H.C. Halls and W.F. Fahrig; Geological Association of Canada, Special Paper 34, p. 147–152.

Nadeau, L. and van Breemen, O.

- 1998: Plutonic ages and tectonic setting of the Algonquin and Muskoka allochthons, Central Gneiss Belt, Grenville Province, Ontario; Canadian Journal of Earth Sciences, v. 35, p. 1423–1438.
- 2001: U-Pb zircon age and regional setting of the Lapeyrère gabbronorite, Portneuf–Mauricie region, south-central Grenville Province, Quebec; Radiogenic Age and Isotopic Studies: Report 14; Geological Survey of Canada, Current Research 2001-F6.

Nakamura, N.

1974: Determination of REE, Ba, Mg, Na and K in carbonaceous and ordinary chondrites; Geochimica et Cosmochimica Acta, v. 38, p. 757–775.

Palmer, H.C., Merz., B.A., and Hyatsu, A.

1977: The Sudbury dikes of the Grenville Front region: paleomagnetism, petrochemistry, and K–Ar studies; Canadian Journal of Earth Sciences, v. 14, p. 1867–1887.

Pearce, J.A.

1983: Role of the sub-continental lithosphere in magma genesis at active continental margins; *in* Continental Basalts and Mantle Xenoliths, (ed.) C.J. Hawkesworth and M.J. Norry; Shiva, London, p. 230–249.

Rivers, T.

1997: Lithotectonic elements of the Grenville Province: review and tectonic implications; Precambrian Research, v. 86, p. 117–154.

Rivers, T. and Corrigan, D.

2000: Convergent margin on southeastern Laurentia during the Mesoproterozoic: tectonic implications; Canadian Journal of Earth Sciences, v. 37, p. 359–383.

Rivers, T., Martignole, J., Gower, C.F., and Davidson, A.

1989: New tectonic divisions of the Grenville Province, Canadian Shield; Tectonics, v. 8, p. 63–84.

Timmermann, H., Parrish, R.R., Jamieson, R.A., and Culshaw, N.G.

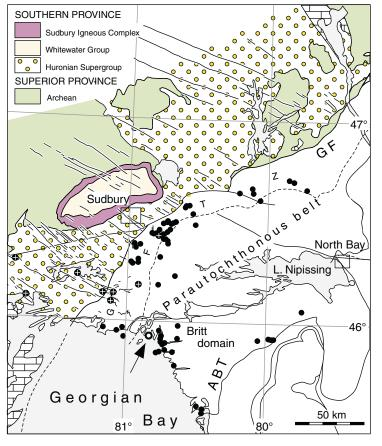
1997: Time of metamorphism beneath the Central Metasedimentary Belt boundary thrust zone, Grenville Orogen, Ontario; Canadian Journal of Earth Sciences, v. 34, p. 1023–1029.

van Breemen, O. and Davidson, A.

1990: U-Pb zircon and baddeleyite ages from the Central Gneiss Belt, Ontario; *in* Radiogenic Age and Isotopic Studies: Report 3; Geological Survey of Canada, Paper 89-2, p. 85–92.

van Breemen, O., Davidson, A., Loveridge, W.D., and Sullivan, R.W.

1986: U-Pb zircon geochronology of Grenville tectonites, granulites and igneous precursors, Parry Sound, Ontario; *in* The Grenville Province, (ed.) J.M. Moore, A. Davidson, and A.J. Baer; Geological Association of Canada, Special Paper 31, p. 191–207.



1.24 Ga Sudbury diabase dyke swarm (dated sample site)

- metadiabase, Sudbury affinity
- O Key Harbour sample

Figure 1. Generalized map of the Grenville Front in Ontario showing the distribution of Sudbury dykes in the adjacent Superior and Southern provinces, occurrences of metadiabase in the Grenville Province that have the same chemical characteristics as Sudbury diabase, the locations of previously dated samples on both sides of the front, and the location (arrow) of the metadiabase dated in this report. GF is the Grenville Front, GFTZ the Grenville Front tectonic zone, and ABT is the allochthon boundary thrust zone.

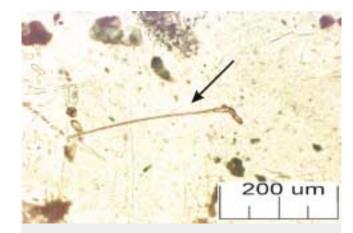
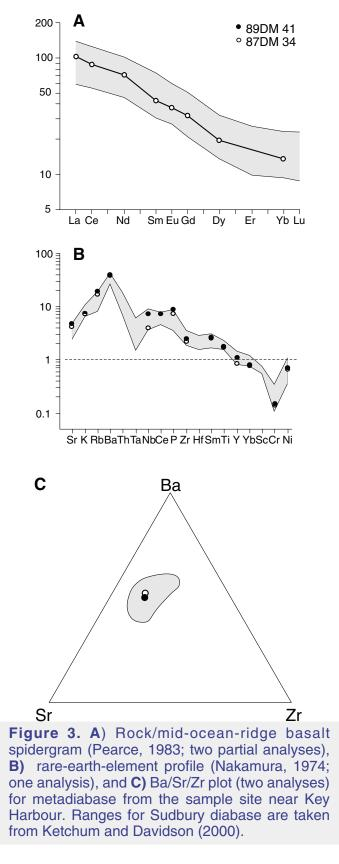


Figure 2. Photomicrograph of hair-like baddeleyite crystal enclosed by sodic plagioclase in coronitic metadiabase from the sample site near Key Harbour.



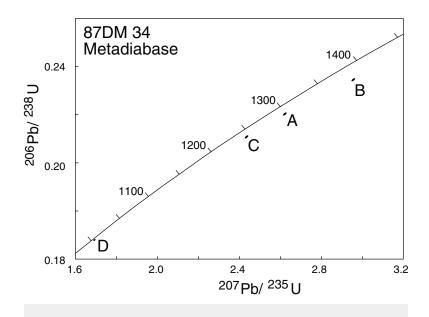


Figure 4. Uranium-lead concordia diagram for baddeleyite and zircon fractions extracted from metadiabase.

	Fraction ¹	Weight ² µg	U ppm	Pb ³ ppm	²⁰⁶ Pb ⁴ ²⁰⁴ Pb	Pb⁵ pg	²⁰⁸ Pb ⁶ ²⁰⁶ Pb	²⁰⁷ Pb ⁶ ²³⁵ U	²⁰⁶ Pb ⁶ ²³⁸ U	²⁰⁷ Pb ⁶ ²⁰⁶ Pb	²⁰⁷ Pb ⁷ ²⁰⁶ Pb	Disc ⁸
Metadiabase pod (87DM 34; z4313) Zone 17 Easting 516725 Northing 5082925												
A, b,	10 x 50–20 x 100	0.014	171	36	5162	6	0.018	0.2204 ± .09	2.620 ± .11	0.08622 ± .04	1343.0 ± 1.5	4.8
B, b,	30 x 60–50 x 100	0.016	317	71	12587	6	0.014	0.2344 ± .09	2.953 ± .10	0.09136 ± .03	1454.2 ± 1.1	7.4
C, b,	30 x 70	0.022	267	53	7100	11	0.015	0.2107 ± .09	2.433 ± .10	0.08374 ± .03	1286.5 ± 1.3	4.6
D, z,	20 x 90–50 x 200	0.018	143	25	4519	6	0.124	$0.1677 \pm .09$	1.687 ± .11	$0.07297 \pm .06$	1013.0 ± 2.4	1.4
1 b=baddelevite. z=zircon: approximate grain dimensions are in microns: all fractions are non-magnetic on a Frantz isodynamic magnetic separator at 1.8 amps with												

¹b=baddeleyite, z=zircon; approximate grain dimensions are in microns; all fractions are non-magnetic on a Frantz isodynamic magnetic separator at 1.8 amps with a side slope of 5°; ²error on weight = $\pm 1 \mu$ g; ³radiogenic Pb; ⁴measured ratio corrected for spike and Pb fractionation of 0.09 \pm 0.03 per cent per AMU; ⁵total common Pb on analysis corrected for fractionation and spike; ⁶corrected for blank Pb and U, common Pb, errors quoted are 1 σ in per cent; ⁷age errors quoted are 2 σ in Ma; ⁸discordance in per cent along a discordia to origin.

Table 1. U-Pb isotopic data for baddeleyite and zircon.