I S A N D

HARRY GIBBONS BIRD SANCTUARY

REFUGE D'OISEAUX DE HARRY GIBBONS

86°30' 86°29' 86°28' 86°27' 86°26' 86°25' 86°24' 86°23' 86°22' 86°21' 86°20' 86°19' 86°16' 86°15' 86°13' 86°12' 86°11' 86°09' 86°08' 86°07' 86°06' 86°05' 86°04' 86°02' 86°01' 86°00' 86°00'

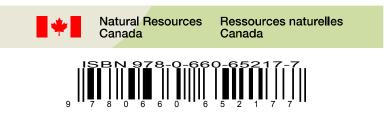
0000

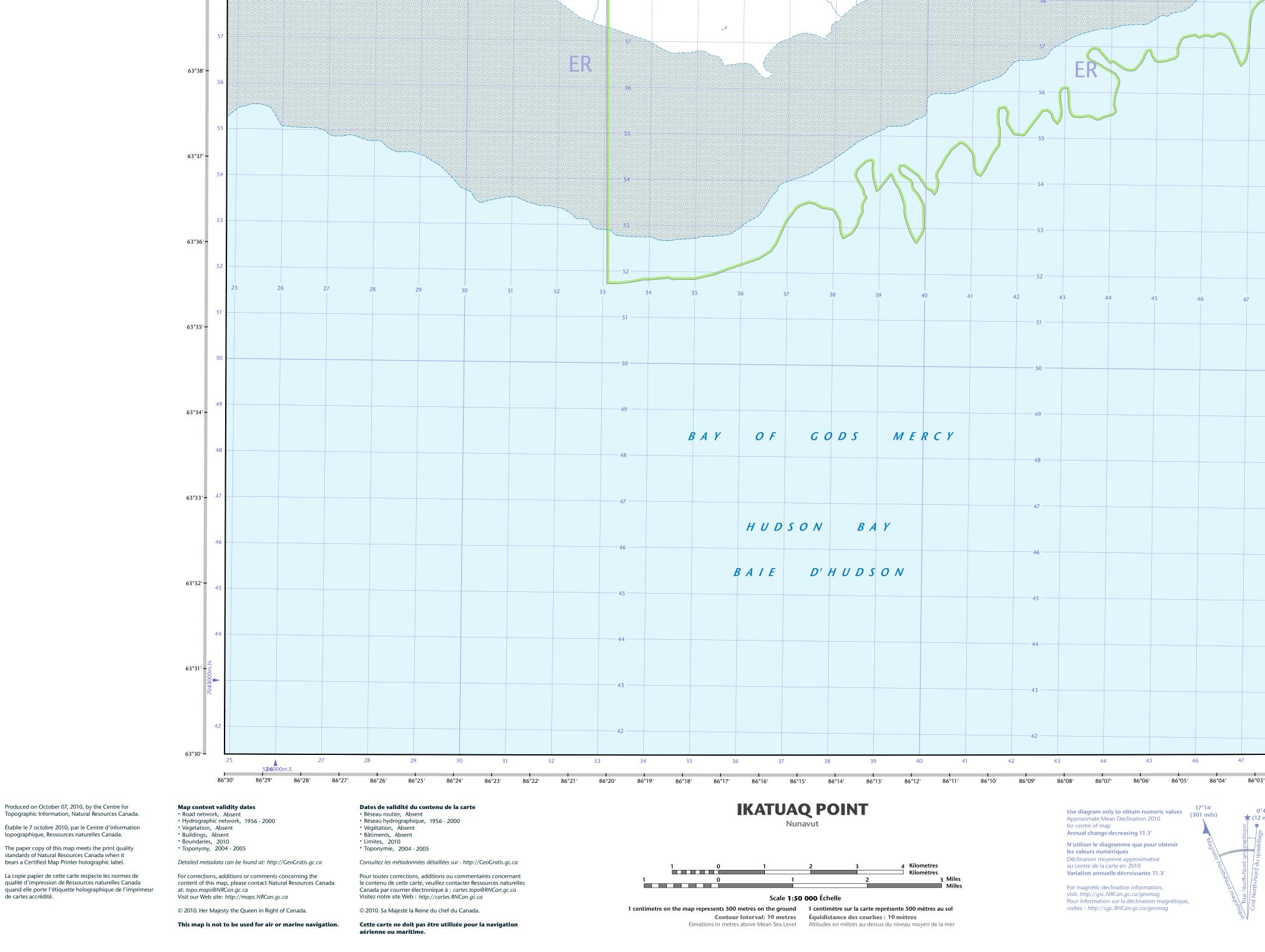


45-M/9 SCALE 1:50 000 EDITION 01










S O U T H A M P T O N

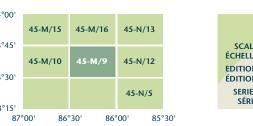
Produced on October 07, 2010, by the Centre for Topographic Information, Natural Resources Canada. Établie le 7 octobre 2010, par le Centre d'information topographique, Ressources naturelles Canada. The paper copy of this map meets the print quality standards of Natural Resources Canada when it bears a Certified Map Printer holographic label. La copie papier de cette carte respecte les normes de

0°40' 100 000 metre Square ★ (12 mils) Identification Identification du carré de 100 000 mètres Consultez le tutoriel sur la manière d'évaluer la position

Projection transverse de Mercator North American Datum 1983 Système de référence nord-américain 1983 1000 metre Universal Transverse Grid Zone Mercator Grid Designation Zone 16 16V de Mercator de 1000 mètres A tutorial on how to estimate position from the UTM grid can be found at: http://maps.NRCan.gc.ca/topo101

à partir de la grille UTM sur : http://cartes.RNCan.gc.ca/topo101





Cat. no. / No de cat. M116-2/045M09

ISSN 1915-884X

45-M/9 SCALE 1:50 000 EDITION 01 VERSION 01 SÉRIES A713

Printed map / Carte imprimée Digital map / Carte numérique Cat. no. / No de cat. M116-2/045M09-PDF ISSN 1915-8858