## NEWSLETTER FOR THE

# Canadian Antarctic Research Network

### XXXI SCAR Meeting and Open Science Conference, Buenos Aires, Argentina, August 9–11, 2010

The XXXI biennial meeting of the Scientific Committee on Antarctic Research (SCAR) took place in Buenos Aires, Argentina, from 30 July to 11 August 2010. The business meetings, held during the first 4 days, were an opportunity for members of the three Standing Scientific Groups (SSG) and the two Standing Committees (SC) to review progress and confirm objectives for the next 2 years. Of the Canadians, Kathy Conlan, as Chief Officer of the Life Sciences ssg (ssg-Ls), was the most heavily involved. Simon Ommanney attended meetings of the sc on Antarctic Geographic Information (SC-AGI), the joint meeting it held with representatives of the SC on Antarctic Data Management (SC-ADM), and part of the meeting of the ssG on Physical Sciences (ssG-Ps). The official delegates met from 9-11 August, in plenary and in two groups, to map out the future direction of SCAR and consider reports and recommendations from the SSGs and scs. Reports on these two sessions are presented below. An Open Science Conference on Antarctica, Witness to the Past and Guide to the Future, took place from 3–6 August. Canada was quite well represented and a list of presentations by Canada-affiliated authors (in bold, with abstract numbers in parentheses) follows:

### SCAR Open Science Conference Presentations

- Abele, D., *and 11 others* (including **I. Schloss**). Rapid climate related change at King-George Island: an inter-disciplinary approach to coastal systems change (2).
- Allcock, A.L., *and 8 others* (including **D. Steinke**). Cryptic speciation and the circumpolarity debate: a case study on endemic Southern Ocean octopuses using the COI barcode of life (22).
- Antoniades, D., J.M. Blais, M. Toro, R. Pienitz, A. Quesada and W.F. Vincent. Reconstructing past abundances of southern elephant

# Inside

Open Science Conference,	
Buenos Aires, Argentina, August 9–11, 2010	1
XXXI SCAR Meeting – Delegates	3
XXXI SCAR Meeting – Delegate Committee on Scientific Affairs	6
Recent Climate Change Effect on Penguins and Pinnipeds, King George Island, Antarctica	10
The Antarctic Environmental Protection Act	15
News in Brief	16

seals from Byers Peninsula, Livingston Island from the sedimentary record (34).


- Campana, G.L., M.L. Quartino, **G. Ferreyra** and F. Momo. Ultraviolet radiation influences the feeding behaviour and grazing rate of a common Antarctic benthic amphipod (114).
- Campana, G.L., *and* 7 *others* (including **G.A. Ferreyra**). Impacts of ∪v radiation and grazers on the colonization of marine benthic primary producers in Antarctica (Part II: subtidal communities) (113).
- Curtosi, A., E. Pelletier, C.L. Vodopivez, R. St-Louis and W.P. Mac Cormack. Presence and distribution of some persistent toxic substances in sediments and marine organisms of Potter Cove, Antarctica (184).
- De Bruin, T.F., K. Finney, S. Gordon, H. Campbell and scADM members (include **P.L. Pulsifer**). scADM, promoting and curating the vital data legacy of Antarctica (197).
- De Bruin, T.F., and 6 others (including **S. Tomlinson** and **E. LeDrew** and the IPY Data Management Community). The state of polar data (196).
- Di Fiori, E., *and 7 others* (including I. R. Schloss and G.A. Ferreyra). The role of phytoplankton in carbon dioxide exchange between the atmosphere and the ocean in the Weddell Sea (206).
- DiTullio, G.R., *and 8 others* (including **P.D. Tortell**). CORSACS: controls on Ross Sea algal community structure. (213).
- Ferreyra, G.A., I.R. Schloss, M.P. Hernando, E.A. Hernández and S. Demers. Evidence of ultraviolet B effects on Antarctic coastal phytoplankton and bacterioplankton from an in situ field experiment (252).

**Gurney, L.J.,** and **E.A. Pakhomov.** An ecosystem model to explore population dynamics of top predators at the Prince Edward Islands (Southern Ocean) (327).

Hernández, E.A., **G.A. Ferreyra,** S. Vazquez, L.A. Ruberto, S. Coria and W.P. Mac Cormack. The vertical mixing as a regulating factor of the UVR effects on bacterioplankton from an Antarctic marine coastal environment (341).

- Hernando, M., I. Schloss, G. Malanga, S. Puntarulo,M. Hoffmeyer and G. Ferreyra. Impact of coastal meltwaters on the Antarctic phytoplankton (343).
- Hunt, B.P.V., and 10 others (including E.A. Pakhomov). The summer, autumn and winter distribution of macrozooplankton and micronekton between the surface and deep mesopelagic layers of the Lazarev Sea (Antarctica): seasonal cycles and implications for ecosystem functioning (361).
- Pakhomov, E., S. Kaehler, B. Hunt and U. Bathmann. Latitudinal and seasonal variability of surface POM stable isotope signatures in the Southern Ocean: implications for the pelagic food web and top predator foraging studies (573).
- Pakhomov, E.A., B.P.V. Hunt, V. Siegel and U. Bathmann. Seasonal and inter-annual dynamics of the epipelagic mesozooplankton community in the Lazarev Sea (572).
- Paparazzo, F.E., I.R. Schloss, V.A. Alder and J.L. Esteves. Zonation of near-surface Drake Passage waters based on discriminant analysis of environmental data (580).
- Pelletier, E., A. Curtosi, C.L. Vodopivez and W.P. Mac Cormack. Human impacts in Antarctic Peninsula coastal zones: the case study of Potter Cove, South Shetland Islands (592).
- Pelletier, E., D. Delille and F. Coulon. Bioremediation potential of bacterial communities for spilled oil spills: examples from Kerguelen Islands and Dumont d'Urville Station (591).
- Peltier, W.R. Antarctic deglaciation history: modern geodynamic impacts (864).
- Peltier, W.R. Antarctic deglaciation history: the ICE-6g (VM5a) model (593).
- **Prikryl, P., P.T. Jayachandran** and **S.C. Mushini.** GPS scintillation climatology study with Canadian High Arctic ionospheric network (625).

- Prikryl, P., and 8 others (including P.T. Jayachandran,
  E. Spanswick and E. Donovan). First comparative scintillation study using Arctic and Antarctic GPS receiver arrays (626).
- Sahade, R., *and 19 others* (including **I. Schloss**). Coastal ecosystem responses to global warming: a small-scale case at Potter Cove (673).
- Schloss, I.R., D. Abele, G.A. Ferreyra, O. González, S. Moreau and S. Demers. Response of Potter Cove phytoplankton dynamics to long term climate trends (694).
- Schloss, I.R., F. Momo, G.A. Ferreyra and S. Demers. A model for the study of the combined effects of increased ultraviolet-B radiation and temperature on marine microplanktonic food webs (695).
- Wadham, J.L., *and* 12 *others* (including **M.J. Sharp**). The Antarctic ice sheet as a source of biogenic methane to the atmosphere (816).
- Willis, M., T. Wilson, T. James, S. Mazzotti, A. Brown and M. Bevis. GPS observations in the Antarctic interior: implications for GIA models and ice sheet mass change (835).



### XXXI SCAR Meeting – Delegates

### Steven C. Bigras

Since 1994, the Canadian Polar Commission (CPC) has served as Canada's adhering body to the Scientific Committee on Antarctic Research (SCAR). SCAR is an interdisciplinary committee of the International Council for Science (ICSU) with responsibility for the initiation, promotion, and co-ordination of scientific research in Antarctica, and for the provision of scientific advice to the Antarctic Treaty System. The Commission is responsible for representing Canada's national interests in Antarctic and bipolar science and for disseminating relevant information from the Committee to Canada's polar research community. The Canadian Committee for Antarctic Research (CCAR), established by the Commission as Canada's National Antarctic Committee under SCAR, advises on Antarctic research matters, enables the Canadian polar research community to participate in critical planning activities, and encourages international co-operation in Antarctic and bipolar research.

SCAR holds biennial meetings of its delegates to set research priorities, review progress, and conduct operational business. At these meetings the appointed delegates approve SCAR finances and formulate policy and strategy on behalf of members.



The study of Antarctica and the Southern Ocean and their role in the Earth system has never been more important than at present, as the region experiences significant change with global implications. With this in mind, on August 9, 2010, Professor Mahlon "Chuck" Kennicutt II, President of SCAR, opened the XXXI meeting of the SCAR Delegates and set the stage for what was to be a milestone in the history of SCAR.

sCAR delegates from some 35 nations gathered to review and comment on a new strategic plan covering a sixyear period (2011–16.) The idea behind this was for sCAR to rededicate itself to its founding values: "to be the leading non-governmental, international facilitator and advocate of research in and from the Antarctic region, to provide objective and authoritative scientific advice to the Antarctic Treaty and others, and to bring emerging issues to the attention of policy makers". These are still relevant today.

SCAR's strategic vision is for a world where Antarctic science benefits all, and where excellence in science is valued and scientific knowledge informs policy.

The Strategic Plan aims to foster a sense of dedication and commitment in SCAR's members and the community it serves, to ensure that the organization's vision, mission, and goals are realized. The plan will form the basis for collective decision-making on priorities and resource allocation over the next six years.

SCAR will accomplish its vision and mission by:

- encouraging excellence in Antarctic and Southern
   Ocean research by developing transformational scientific programs that address issues of regional and global importance;
- scanning the horizon to identify evolving issues and emerging frontiers in Antarctic science;
- expanding its activities to include the human element (e.g., history, social sciences and the value of Antarctica);

- providing objective and independent scientific advice on the conservation and management of Antarctica and the Southern Ocean;
- partnering with other Antarctic Treaty advisory bodies to provide objective and authoritative scientific advice (e.g. the Convention for the Conservation of Antarctic Marine Living Resources and the Council of Managers of National Antarctic Programs);
- expanding its advisory sphere of influence on global issues to other audiences (e.g., the Intergovernmental Panel on Climate Change);
- affiliating with organizations with complementary interests to address regional and global issues;
- providing venues for presentation of the latest research results, exchange of up-to the-minute scientific findings, and promotion of cross and interdisciplinary communication (e.g., science conferences, symposia, workshops, reviews, assessments, and syntheses);
- promoting an interdisciplinary philosophy and eliminating barriers to cross fertilization of ideas;
- motivating cooperation with Arctic counterparts (e.g., International Arctic Science Committee);
- preserving and building on the legacies of the IPY 2007–08;
- facilitating unrestricted access to Antarctic scientific data as a portal to repositories;
- developing the capacity of students and early career scientists (e.g., Association of Early Career Scientists);
- encouraging emerging national Antarctic programs;
- recruiting countries that have not traditionally participated in Antarctic research;
- promoting and facilitating the incorporation of Antarctic science into education at all levels; and
- informing the public and the media of the importance of the knowledge gained by the study of Antarctica and the Southern Ocean.

### TRACE WAR DE WINES

The scientific business of SCAR is conducted by its Standing Scientific Groups (SSG) which represent the disciplines active in Antarctic research and report to SCAR. There are three: Geosciences (Canadian representatives: Dr Wayne Pollard, McGill University, and Dr Peter Pulsifer, Carleton University), Life Sciences (Dr Kathleen Conlan, Canadian Museum of Nature; Prof. Marianne S.V. Douglas, University of Alberta) and Physical Sciences (Dr Tom James, Natural Resources Canada).

There are five major science research programs that fall under the purview of the three ssGs.

### Antarctic Climate Evolution (ACE)

The goal of ACE is to continue the study of Antarctic climate and glacial history through paleoclimate and ice-sheet-modelling studies (ssG Geosciences).

### Subglacial Antarctic Lake Environments (SALE)

A comprehensive survey of the hydrological system at the interface with the bedrock under the ice sheet will be a great challenge for the future, as ice-sheet dynamics may be dependent on the behaviour of that system (ssG Geosciences).

### Evolution and Biodiversity in the Antarctic (EBA)

"EBA: the Response of Life to Change" is an international, multidisciplinary programme that is examining the evolutionary history of Antarctic biota (ssG Life Sciences).

### Antarctica and the Global Climate System (AGCS)

AGCS is a major research programme to investigate the nature of the atmospheric and oceanic linkages between the climate of the Antarctic and the rest of the Earth system, and the mechanisms involved therein (SSG Physical Sciences).

### Interhemispheric Conjugacy Effects in Solar-Terrestrial and Aeronomy Research (ICESTAR)

ICESTAR consists of a grid of instruments over much of the southern polar region that aims at a comprehensive understanding of the solar-terrestrial system (ssG Physical Sciences).

The SCAR XXXI Meeting also highlighted the increased linkages with the greater international research community. Letters of Agreement have been signed with other ICSU members, such as the International Arctic Science Committee (IASC), the International Association of Cryospheric Sciences (IACS), the Scientific Committee on Oceanic Research (SCOR) and the World Climate Research Programme (WCRP), to encourage and facilitate working together on bipolar initiatives. Other agreements have also been signed: one with the Association of Polar Early Career Scientists (APECS) supports the development of the next generation of polar scientists; another, with the International Permafrost Association (IPA), focuses on polar research.

For more information on sCAR's Strategic Plan 2011–16 or on its research activities and programs l invite you to visit the organization's website at www.scar.org. If you are interested in Canadian research activities in the Antarctic please visit the CPC and CCAR website at www. polarcom. gc.ca.

Steven C. Bigras (*bigrass@polarcom.gc.ca*) is Canada's Chief Delegate to SCAR and Executive Director of the Canadian Polar Commission.

### XXXI SCAR Meeting – Delegate Committee on Scientific Affairs

C. Simon L. Ommanney

6

The Delegate Committee on Scientific Affairs hears reports from SCAR's Chief Officers on the activities of its various science groups and from other representatives who provide updates on SCAR's ongoing scientific research programs (SRPS). In addition, proposals are presented for the establishment of program planning groups (PPGs) that will pave the way for new research programs. (For more details on the items reported on below see the SCAR website.)

Overall highlights of SCAR activities, individually or collectively by the SSGs, include the 560-page Antarctic Climate Change and the Environment (ACCE) report, as well as: the discovery that the growth of sea ice and strengthening of circum-Antarctic winds has limited the impact of global warming on the Antarctic climate; confirmation that the North and South polar auroras can be totally asymmetric; extension of the number of Antarctic DNA barcodes to >10K; observations that refugia have shifted allowing, some biota to survive repeated glaciations; the recovery of >20 Ma of climate and ice-sheet history by the ANDRILL project in McMurdo Sound; an approved policy that defines SCAR data management for next five years; and the award of the \$100K Martha T. Muse Prize for Science and Policy in Antarctica to Steven Chown.

The following four PPGs have been funded for the development of new SRPs: Solid Earth Responses and Influences on Cryospheric Evolution (SERCE); Antarctic Ecosystems; Adaptations, Thresholds and Resilience (AntETR); State of the Antarctic Ecosystem (AntEco); and Past and Future Change of the Antarctic Environment (PACE).

SERCE will synthesize and interpret data from the international Polar Earth Observing Network (POLENET) geophysical sensors deployed during the IPY. It plans to promote communication and coordination with groups investi-

gating polar ice-mass change, isostatic adjustment, and icesheet contributions to sea-level rise. The Sub-Ice Geological Exploration (SIEGE) Expert Group (EG) has been disbanded and integrated with SERCE.

Alessandro Capra presented the report of the Geosciences ssG. The Cold Seeps and Hydrothermal Vents in the Antarctic (SAVANT) Action Group, shared with the ssG-Ls, has identified methods for detecting submarine seeps and vents by physical means and for classifying different indicators; a field guide will be prepared. A pilot study, defining three areas of indicators, has been carried out: those with seeps that threatened known or suspected marine ecosystems; those where seepage was suspected from observations; and those with features associated with seepage.

The Action Group on GPS for Weather and Space Weather Forecasting, joint with the sSG-PS, has been trying to enlarge the GPS for lonospheric Scintillation and TEC Monitor (GISTM) network in both polar regions. Studies have highlighted the role of the auroral oval boundaries and the cusp region in the occurrence of ionospheric scintillation. A website has been developed by the Istituto Nazionale di Geofisica e Vulcanologia that contains further information.

The Geodetic Infrastructure of Antarctica (GIANT) EG has established working groups on the following: permanent observatories; epoch crustal movements; physical geodesy; geodetic control; tide-gauge data; evaluation of Antarctic Global Navigation Satellite Systems (GNSS) models; digital elevation models; kinematic positioning; GNSS modernization; and an Antarctic geodesy summer school.

The Permafrost and Periglacial Environments EG (EGPPE) has focused on improving the networking of data

Martin Contractor

and information exchange through a number of meetings and associated publications. Projects have been initiated under the umbrella of ANTPAS, the Antarctic and Sub-Antarctic Permafrost, Soils and Periglacial Environments Group. This group aims to map Antarctic soils and permafrost; to provide web access to the data; to develop a borehole program; and establish monitoring systems. **Hugh French** (University of Ottawa) has been coordinating the terminology and legend for the map and **Charles Tarnocai** (Agriculture and Agri-Food Canada) the identification of soil and geomorphological attributes and database management for the Soils and Geomorphological Group.

It is hoped that the necessary support will be forthcoming to ensure completion of the International Bathymetric Chart of the Southern Ocean (IBCSO).

More than 2 million km of new aeromagnetic and shipsurvey data have become available since 2000. CHAMP satellite magnetic observations, collected at altitudes of 300–325 km are providing new constraints on Antarctic crustal anomalies. In view of these data developments, a new-generation Antarctic Digital Magnetic Anomaly Project compilation (ADMAP 2011) will be made available soon.

A major future commitment for the sSG will be the 11th SCAR International Symposium on Antarctic Earth Sciences (ISAES) to be held in Edinburgh, 10–16 July 2011. A new Action Group on Acquisition of Multibeam Bathymetric Data has been created.

Kathy Conlan (Canadian Museum of Nature) presented the report of the Life Sciences ssG starting with the proposals for AntETR and AntEco; the former to examine biological processes in Antarctic ecosystems, define their tolerance limits, and thereby determine their resistance and resilience to change; the latter to acquire knowledge on biodiversity within the Antarctic, sub-Antarctic and Southern Ocean regions in support of conservation and management. She noted the success of the SCAR Biology Symposium, held in Sapporo in July 2009, and that Spain would be hosting the next one in 2013.

The Continuous Plankton Recorder EG has produced a Southern Ocean Zooplankton Atlas which will enable the monitoring and prediction of zooplankton changes; there has already been an apparent shift from krill to mesozooplankton dominance in the sea-ice zone of eastern Antarctica. After 45 tows in 2009/10, the database now has ~30,000 records at 5 nm resolution. The Birds and Marine Mammals EG is establishing links with the Convention on the Conservation of Antarctic Marine Living Resources (CCAMLR) and the Southern Ocean Observing System (SOOS) through its top predator-tracking database. The IPY Census of Antarctic Marine Life program wrapped up in 2010; results will be published in a special volume of Deep-Sea Research. Recent research, sponsored by the Human Biology and Medicine EG, has focused on bone mineral density and vitamin D levels in the Antarctic population.

The SSG-LS is forming two additional cross EGS: the first on Advancing Technological and Environmental stewardship for subglacial exploration in Antarctica (ATHENA), whose membership will likely include **Warwick Vincent** (Université Laval); and the second on Ocean Acidification.

Kathy Conlan introduced the final version of the 'Code of Conduct for Use of Animals for Scientific Purposes in Antarctica' which was approved by the Delegates. National Committees have been asked to support and widely circulate this and request their ATCM delegates to support it when it is submitted to the ATCM by SCAR in 2011.

Maurizio Candidi presented the report of the Physical Sciences ssG. The Ice Sheet Mass Balance and Sea Level (ISMASS) EG is assessing methods and uncertainties in estimating Antarctic ice sheet mass balance. Christina Hulbe leads the group which now has a formal science plan (www.scar.org/ publications/reports/Report\_38.pdf).

The Operational Meteorology EG reported that there have been two radiosonde launches per week from Maram-

bio since September 2009, in accordance with earlier recommendations on King George Island activities. The International Antarctic Weather Forecasting Handbook has been converted to web pages accessible from the group's web pages. The Polar Atmospheric Chemistry at the Tropopause (PACT) action group (AG) has developed a database relevant to its new definition of the chemical tropopause; this AG will disband after publication of its results.

The International Partnership in Ice Coring Science (IPICS) organized a major workshop on "Science and Technology for the Next Generation of International Ice Coring" in July 2009. It plans to expand the North Greenland Eemian Ice Drilling (NEEM) project to include the last interglacial period in ice cores from both hemispheres. A new high-resolution Antarctic record, comparable to the NEEM core, is being considered.

The GPS for Weather and Space Weather Forecasting (GWSWF) AG organized a meeting in 2009 on the need to establish a permanent network of GNSS receivers for multipurpose investigations over the Arctic and Antarctic.

Kim Finney presented the report of the Standing Committee on Antarctic Data Management (SC-ADM). It highlighted the new SCAR Data and Information Management Strategy (DIMS) and an Antarctic Data Management System capable of supporting interdisciplinary Antarctic science. It is envisioned that this will be achieved through: an interoperable data repository network; by improving the relevance and utility of SCAR products; by establishing a polar information commons (PIC) with data badged as belonging to the PIC. All SCAR projects should deposit metadata in the Antarctic Master Directory for all datasets generated, and it is hoped that SCAR nations will establish or identify their own National Antarctic Data Centres. Furthermore, users ought to provide appropriate citations acknowledging data collectors and providers. Finney described a prototype PIC cloud-repository service into which data, for which it is hard to find a home, can be placed.

In the absence of Henk Brolsma, Mike Sparrow, the SCAR Executive Director, reported on the Standing Committee on Antarctic Geographic Information (SC-AGI). It has been working to improve and update products such as the Antarctic Digital Database and the Composite Gazetteer of Antarctica, in order to conform to the DIMS. Discussions are underway with Google Earth concerning incorporation of names' information from the Composite Gazetteer, but there has been no consensus from SCAR members on how this can be achieved, given the constraints Google has placed on names and locations.

Good progress has been made in increasing the linkages between the various ssGs. The third meeting of Chief Officers took place in August 2009 in Punta Arenas. A crosslinkages workshop was held in February 2009 in Modena and a report on it was published in *sCAR Bulletin* 171.

Sergio Marenssi introduced a discussion on King George Island (KGI) science and its Action Group. The latter has been expanded to include the Chief Officers of the SCAR SSGS. There are many opportunities in this region for collaboration that could best be realized through partnerships and bi- and multi-lateral agreements to advance common goals. SCAR is ready to assist National Programs in this for the benefit of the wider scientific community. Several discussions have been held with operators and with the Council of Managers of National Antarctic Programs (COMNAP) regarding how best to advance partnerships in the region. Delegates agreed a workshop could help link SCAR and KGI research more effectively and that further collaboration between the national bases and scientific activities on the several surrounding islands should be examined.

Carlota Escutia reviewed the work of the Antarctic Climate Evolution (ACE) SRP, reporting on the ACE workshop in Spain in 2009 and some subsidiary workshops. Its Subcommittee on Antarctic Paleotopographic Maps (Ant-

State of the second states of the

scape) has developed sub-ice paleotopographic maps of the Antarctic surface. A major achievement was the ANDRILL project's acquisition of a sedimentary record of ice-sheet advances and retreats from the Ross Sea, back through the Miocene (15 Ma ago), and the contribution from the Wilkes Land margin Integrated Ocean Drilling Program (IODP) cruises. Delegates noted that the results of the projects and the publications coming out of ACE are having a wide impact and that the sRP has been very effective and influential.

Maurizio Candidi reported on the Antarctica in the Global Climate System (AGCS) SRP. He mentioned the Antarctic Climate Change and the Environment (ACCE) review that was a collaboration with ACE and EBA and can be downloaded from the SCAR website (www.scar.org/ publications/occasionals/ACCE\_25\_Nov\_2009.pdf). Highlights included: (i) the ACCE review; (ii) determination that an increase in Antarctic sea-ice is related to the ozone hole; (iii) linking drought in West Australia to increased snowfall in Antarctica; (iv) the observation that bottom waters and intermediate waters have freshened due to runoff from melting ice. Additional information is available in Notus, its newsletter: www.antarctica.ac.uk/met/ SCAR\_ssg\_ps/NOTUS\_Jun2009.pdf. AGCS supports the following three READER databases, Met-, Ocean-, and Ice-; climate data in the first has been recomputed and data on short ice cores has been compiled in the latter. It was decided that glaciology should remain within SSG-PS, to which glaciological processes relate well, although the temporal records relate to ssg-gs.

Kathy Conlan presented the Evolution and Biodiversity in the Antarctic (EBA) SRP report. She mentioned various workshops as well as the Oslo IPY conference, a major workshop in Naples in 2009, and that substantial support had been provided for young scientists to attend the Buenos Aires meeting. There have been numerous publications including the Latitudinal Gradient Project special issue of *Antarctic Science* and substantial Life Sciences' input to

the ACCE Review. Highlights include the following: organisms are now known to have survived in refugia in Antarctica for millions of years throughout glacial maxima, although the Peninsula and the rest of the continent have distinct species, separated by the so-called Gressitt Line; the centre of evolution for octopuses was the Southern Ocean, from where they dispersed northwards; hydrothermal vents have been discovered on the seafloor near Antarctica; at least 200 alien species have become established and science activities are playing a major role in this, there is particular concern that crabs, which disappeared 15 Ma ago, might return; there is a clear ecosystem response to climate change, even small temperature changes induce large responses in vegetation and insects; variations in sea ice affect the distribution of chlorophyll; ocean acidification is a real problem for the planktonic marine snails that are at the base of the food chain. These results and other information on the group's activity are reported in the EBA Newsletter (www.eba.aq).

Maurizio Candidi presented the report of the Interhemispheric Conjugacy Effects in Solar Terrestrial and Aeronomy Research (ICESTAR) SRP which is converting to an Expert Group (EG) (http:// scar-icestar.org) to provide better understanding of the polar atmosphere. Studies have shown an unexpected asymmetry at conjugate points at opposite ends of the same magnetic field line that requires explanation. Questions related to this, and observations made to date, were outlined in the report.

Chuck Kennicutt presented the report of the Subglacial Antarctic Lake Environments (SALE) SRP which will now disband and have its future activities incorporated into ATHENA. Following a Chapman Conference in Baltimore (March 2010), a monograph on subglacial aquatic environments will be published by the American Geophysical Union. As a result of SALE activities, major drilling programs are underway for Subglacial Lake Ellsworth and for the Whillans Ice Stream, parallelling the plan to drill into Subglacial Lake Vostok. The Code of Conduct for the Exploration and Research of Subglacial Aquatic Environments, developed under the chairmanship of **Warwick Vincent** (Université Laval), was approved by the delegates and will be presented to the ATCM/CEP in 2011.

10

John Storey presented a report on the Astronomy and Astrophysics from Antarctica (AAA) SRP officially established in 2010 (www.astronomy.scar.org). It dealt with: site testing, validation and archiving; Arctic testing; science goals; and major new facilities.

The key sites are South Pole, Dome A, Dome C, Dome F, Ridge B and Ridge A, and McMurdo where the quality of the atmosphere and the thickness of the turbulent boundary influence the appropriate equipment to be used. The Australian designed PLATEAU Observatory (PLATO) robotic astronomical observatory will be deployed to places like Ridge A and B, and has already been carrying out observations at Dome A. The Arctic work on Ellesmere Island will provide data for comparison with measurements made in Antarctica. A key player for this is **Eric Steinbring** with the Canadian Gemini Office of the NRC's Dominion Astrophysical Observatory.

Collaboration and coordination is vital when considering the expense of the systems required to study problems in astrophysics and astronomy. The objective is the creation of common facilities, particularly related to the Polar Large Telescope (PLT). Some work will be done from balloons and AAA will coordinate with the ICECUBE project.

Delegates then joined the Chief Delegates in plenary to vote on the various recommendations and complete other business (see previous report by Steven Bigras).

Simon Ommanney (simon.ommanney @ns.sympatico.ca) is Canada's Alternate Delegate to sCAR and Secretary of the Canadian Committee on Antarctic Research.



# Recent Climate Change Effect on Penguins and Pinnipeds, King George Island, Antarctica

Piotr J. Angiel and Malgorzata Korczak-Abshire

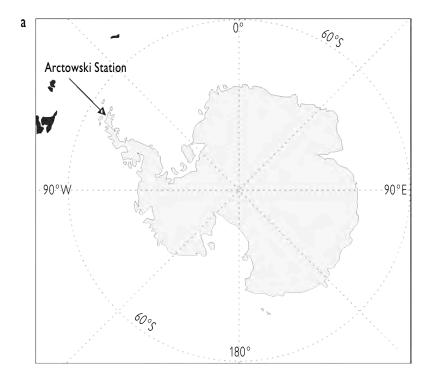
King George Island (1310 km<sup>2</sup>) is the biggest of the South Shetland Islands; 95% is glacier-covered. It is located south of Drake Passage, an area of very dynamic atmospheric and oceanic circulation (Fig. 1). The region is currently undergoing one of the biggest temperature increases on Earth (Turner and others, 2005). Eleven breeding species of sea birds, including three species of *Pygoscelis* penguins, nest on King George Island (Jablonski, 1984a, b). It is also a breeding, resting and moulting area for a number of pinnipeds such as southern elephant, Weddell, crabeater, leopard and Antarctic fur seals; sightings of Ross seals also occur sporadically (Myrcha and Teliga, 1980).

Pinniped populations in the region were strongly affected during the seal-hunting era (1800s and early 1900s).

# TERECOMPARE PRESS

#### Figure 1

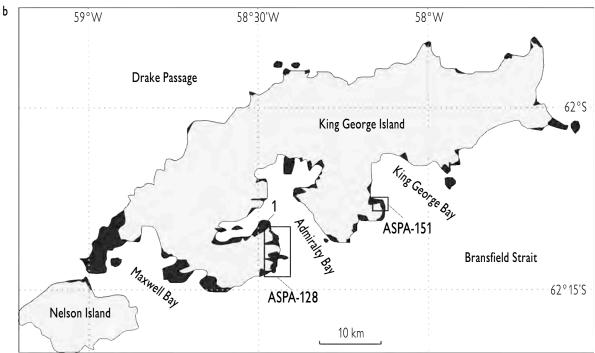
(a) Location of Polish Antarctic Station Arctowski, (b) ASPA-128 and ASPA-151 on King George Island and Arctowski (1).



Intense harvesting of fur and southern elephant seals caused significant population reductions, pushing the Ant-

arctic fur seals to the edge of extinction (Hucke-Gaete and others, 2004). Intense hunting also eliminated whales that competed with other sea predators for the same food so some species of penguins increased (Trivelpiece and others, 1979). Following the end of seal and whale hunting, the number of sea mammals grew steadily, increasing competition for Antarctic krill (*Euphausia superba*), the most important food source for penguins, pinnipeds and cetaceans.

Today, the main factors affecting krill abundance are: recovering sea-mammal populations (especially whales and fur seals); fluctuations in sea-ice cover due to climate change; and the Antarctic fishery,



including krill fishing, which affects penguin population size.

King George Island lies approximately at the northern limit of pack ice which is a biologically significant boundary. At Arctowski Station the annual average air temperature is -1.6°C, with temperatures frequently oscillating around 0°C. The last 30 years of temperature measurements show a range in annual average air temperature from -3.6°C (1980) to +0.1°C (1989) (Kejna, 1999). These numbers oscillate around the freezing point of sea water ( $\sim -1.8$  °C) and the melting point of ice ( $\sim 0$  °C), which are very significant values. We observed high correlations between sea-ice conditions and seal and penguin populations; less ice reducing the quantity of phytoplankton and diminishing Antarctic krill, their main prey. Also, large numbers of crabeater, Weddell, Ross and leopard seals only occurred on pack ice; hence a reduction in sea ice decreases their habitat.

Year-round biological and meteorological monitoring have been conducted for the last 30 years in Antarctic Special Protected Area (ASPA) No. 128 by scientists from the Polish Antarctic Station Arctowski in Admiralty Bay (62° 10'S, 58° 2'W: www. arctowski.pl). In 2008, a new seasonal monitoring program was established in King George Bay (in ASPA No. 151). Pinniped monitoring includes six species: southern elephant, Weddell, Ross, crabeater, leopard and Antarctic fur seals. Counting is conducted each year round 10 km from the shoreline every 10 days, and includes number of adults and pups of each seal species and sexual groupings of the southern elephant seals. Bird observations, part of a shore-bird monitoring program, are restricted to the breeding season in both ASPA-128 and ASPA-151. They include a bird census, reproductive success, band record, chick weight at fledging and observations of rare species. All the records help in estimating the food supply for the season.

Sea-mammal populations in Antarctica have experienced different trends. The first pattern is shared among

species such as the crabeater (Lobodon carcinophagus), Weddell (Leptonychotes weddellii), Ross (Ommatophoca rossii), and leopard (Hydrurga leptonyx) seals that are packice seals. Their distribution, foraging ecology and reproduction are closely tied to the sea ice. Their numbers can be also affected by changes in Antarctic krill biomass, since crabeater and Weddell seals mostly eat krill if it is available, and even the diet of the top predator, the leopard seal, is 60% krill in September and October (Siniff, 1991). On King George Island, the peak in annual occurrence of the three seal species is between September and October and depends mainly on the presence of pack ice. In "no-ice" years these ice-dependent seals can be less numerous or even absent. This is why annual peaks for these seals were observed in the colder decades of the 1970s and 1980s. while the recent two warmer decades had the lowest values. Weddell seals, a breeding species in the area, with pups born in September, were most abundant in ASPA-128 in 1978/79, when a maximum of about 500 individuals was noted. Since the end of 1970s their numbers have decreased, with an annual maximum of only six individuals in October 2008. The crabeater seals in Admiralty Bay are similarly strongly dependent on ice conditions. The presentday annual maximum of about 100 individuals is a far cry from the 1843 individuals recorded in the early 1980s. Leopard seals, the key predators in the ecosystem, hunt for seals, penguins, fish, squid and krill; today they are rarely observed. In the last 10 years, six individuals at the most have been observed in one season on King George Island whereas in the colder decades the numbers were much higher; 60 in October 1978. Ross seals were noted only twice in Admiralty Bay from September to November 1978 (Myrcha and Teliga, 1980) and in July 1992 (Rakusa-Suszczewski and Sierakowski, 1993). This is the rarest representative of all pinnipeds on King George Island.

Southern elephant (*Mirounga leonina*) and Antarctic fur (*Arctocephalus gazella*) seals are species that avoid ice. They

ALC: A SHORE SHORE

forage and winter in open waters and reproduce on land. In ASPA-128 the number of southern elephant seals decreased from an annual maximum of 964 in January 1979 to 490 in 2009. The diet of these deepwater divers (180–600 m) consists almost entirely of fish and squid, so the population decrease is not related to diminishing krill. Southern elephant seals stay on King George Island for breeding and moulting, and fast during this time. They appear at breeding sites in September, and by October their numbers, which are strongly related to the presence of an ice foot along the shore, usually reach the annual maximum. This ice foot forms in the surf and swash zone during winter storms and may block access to breeding beaches. In the last few warmer decades it has been observed rarely which should facilitate breeding.

The Antarctic fur seal population seems still to be in a rebuilding phase after intensive hunting that almost led to its extinction, being absent from the South Shetlands until 1959. In the Antarctic Peninsula region it appears to forage almost exclusively on krill. On King George Island most Antarctic fur seals are recorded in February and March. They arrive to rest and forage after leaving their northern breeding areas. There has been a significant increase in the

#### Table 1

Changes in the number of breeding pairs of Pygoscelis penguins in ASPA-128 and ASPA-151;

data from (a) Jablonski (1984b), and (b) Angiel and Korczak (2008)

Penguins		Gentoo	Adélie	Chinstrap
ASPA-128	1980(a)	2133	16405	4531
	2006(b)	3093	7375	1116
ASPA-151	1980(a)	1105	12345	10
	2006(b)	2230	3342	3
Change (%)	ASPA-128	45	-55	-75
	ASPA-151	50	-73	_

fur seal population on King George Island. Since the end of the 1970s it has increased from annual maximum of 447 to 2920 individuals observed in March 2006.

Penguins that breed on King George Island are almost entirely dependent on krill. Some 86.5% of the gentoo penguins' (*Pygoscelis papua*) diet and 99% of chinstrap (*P. antarctica*) and Adélie (*P. adeliae*) penguins' diet contain this shrimp-like invertebrate (Volkman and others, 1980). In the last three decades, the number of Adélie and chinstrap penguins in ASPA-128 has declined, while the population of gentoo penguins has increased (see Table 1).

The number of breeding pairs of Adélie and chinstrap penguins has dropped while gentoo penguin population has increased. The latter have adapted to the mild conditions of their sub-Antarctic range, with non-migrant behaviour, no fasting, slow growth rates of chicks, and short nest relief (Trivelpiece and others, 1987). In contrast, the "ice-loving" Adélie penguins have migratory behaviour, longer nest reliefs and faster chicks growth rates. The chinstrap penguin decrease is more surprising because it is an "iceavoiding" species. However, since they feed almost entirely on krill, Trivelpiece and others (2011) have connected both declines to the effect of climate warming on their prey.

The ecosystem of King George Island has a great variety of upper-level consumers, including seals, cetaceans and seabirds. All these predators are highly linked to Antarctic krill biomass. Since the krill population is decreasing with climate warming, the biomass available for consumers is reduced and higher competition may occur (Trivelpiece and others, 2011). The location of King George Island at the northern boundary of winter pack ice is critical for many species. Since one of the largest temperature increases has been observed in this region, it seems that the boundary will shift to the south, reducing habitat for crabeater, Weddell, and leopard seals here. The new conditions should be favourable for species that are not ice-obligated. Nevertheless, the impact of climate-related change is more difficult to



assess for populations of southern elephant and Antarctic fur seals. The latter may still be recovering from the effects of harvesting. During the past three decades of our monitoring we documented that the ice-dependent Adélie penguin population decreased. The opposite pattern should be observed in the populations of ice-intolerant chinstrap and gentoo penguins. However, only the gentoo penguin populations increased on King George Island. In the case of chinstrap penguins there are different factors affecting their population decrease: climate-related krill biomass reduction and increased competition for krill.

### References

- Angiel, P. and M. Korczak, 2008. Comparison of population size of penguins concerning present and archive data from ASPA 128 and ASPA 151 (King George Island). In Klepikov, A., ed. Polar Research: Arctic and Antarctic Perspective in the International Polar Year. SCAR/IASC IPY Open Science Conference, 8–11 July 2008, St. Petersburg, Russia. Abstract volume. Saint Petersburg, Elektronstandart-Print Joint-Stock Company. Arctic and Antarctic Research Institute, 241. (Abstract S1.8/P03.)
- Hucke-Gaete, R., L.P. Osman, C.A. Moreno and D. Torres, 2004. Examining natural population growth from near extinction: the case of the Antarctic fur seal at the South Shetlands, Antarctica. *Polar Biol.*, 27(5), 304–311.
- Jablonski, B. 1984a. Distribution, number and breeding preferences of penguins in the region of the Admiralty Bay (King George Islands, South Shetland Islands) in the season 1979/80. *Pol. Polar Res.*, **5**(1–2), 5–16.
- Jablonski, B., 1984b. Distribution and numbers of penguins in the region of King George Island, South Shetland Islands in the breeding season 1980/81. *Pol. Polar Res.*, 5(1–2), 17–30.
- Kejna, M., 1999. Air temperature on King George Island, South Shetland Islands, Antarctica. *Pol. Polar Res.*, 20(3), 183–201.

- Myrcha, A. and K. Teliga, 1980. Observations of pinnipedian mammals in the vicinity of Arctowski Station (King George Island) in 1978. *Pol. Polar Res.*, **1**(1), 117–126.
- Rakusa-Suszczewski, S. and K. Sierakowski, 1993. Pinnipeds in Admiralty Bay, King George Island, South Shetlands (1988–1992). *Pol. Polar Res.*, **14**(4), 441–453.
- Siniff, D.B., 1991. An overview of the ecology of Antarctic seals. *Am. Zool.*, **31**(1), 143–149.
- Trivelpiece, W.Z., S.G. Trivelpiece and N.J. Volkman, 1987. Ecological segregation of Adélie, Gentoo, and Chinstrap penguins at King George Island, Antarctica. *Ecology*, 68(2), 351–361.
- Trivelpiece, W.Z., J.T. Hinke, A.K. Miller, C.S. Reiss, S.G. Trivelpiece and G.M. Watters, 2011. Variability in krill biomass links harvesting and climate warming to penguin population changes in Antarctica. *Proc. Nat. Acad. Sci. USA* (*PNAS*), **108**(18), 7625–7628.
- Turner, J. and 8 others, 2005. Antarctic climate change during the last 50 years. Int. J. Climatol., 25(3), 279–294.
- Volkman, N.J., P. Presler and W. Trivelpiece, 1980. Diets of pygoscelid penguins at King George Island, Antarctica. *Condor*, **82**(1), 373–378.

Piotr Angiel (pangiel@uwo.ca) came to Canada after more than two years (including overwintering) at the Polish Antarctic Station Arctowski as a member of the sea mammals and penguins monitoring groups. He is currently a Ph.D. student in the Department of Earth Sciences at the University of Western Ontario, London, Ontario.

Dr Malgorzata Korczak-Abshire has been coordinator of the sea mammals and shorebirds monitoring program at Arctowski Station since 2006. She works for the Department of Antarctic Biology, Polish Academy of Sciences in Warsaw, Poland, and is President of the Polish branch of the Association of Polar Early Career Scientists (APECS).

AT ALL STRATES

### The Antarctic Environmental Protection Act

#### Paul Mudroch

The purpose of the Antarctic Environmental Protection Act (AEPA) is to protect the Antarctic environment by implementing the Protocol on Environmental Protection to the Antarctic Treaty (also known as the Madrid Protocol). The AEPA provides the legislative basis that Canada requires to oversee Canadian activities in the Antarctic and otherwise fulfill the Protocol's obligations. The Minister of the Environment is responsible for implementing the AEPA.

The AEPA applies to Canadians, Canadian aircraft and Canadian vessels as defined in the Act. Canadians include Canadian citizens, permanent residents and Canadian corporations as defined in the Act. The Act also applies to anyone who is part of a Canadian expedition in the Antarctic. For the purpose of the Act, a Canadian expedition is an expedition that is organized in Canada or for which the final place of departure is Canada. The Act specifically prohibits Canadians and Canadian vessels where applicable, from undertaking the following activities in the Antarctic under any circumstance:

- Damage of historic sites or monuments;
- Open air burning of waste;
- Disposal of waste in ice-free areas or freshwater systems;
- Discharge into the sea any products or substances that are harmful to the marine environment except under the conditions established for the disposal of domestic liquid waste under Section 43 of the Regulations;
- Introduction of prohibited substances into the Antarctic;
- Possession, sale or transport of anything that has been obtained in contravention of the Act or its Regulations;
- Activities related to mineral resources other than for scientific purposes;
- Interference with wildlife indigenous to the Antarctic;
- Introduction of animal or plant species that are not indigenous to the Antarctic;

- Any activity related to waste disposal;
- Any activity in a specially protected area.

It is not necessary for everyone on an expedition, or everyone planning to carry out a specific activity in the Antarctic, to apply for a permit. One person may apply on behalf of others. The conditions of a permit apply to any person or vessel covered by that permit. A person who applies for and/or receives a permit is called a permit holder. The permit holder is responsible for every vessel and the actions of every person covered by that permit. Permit applications must be filled out and submitted to Environment Canada by a representative of an expedition or group.

Recognizing the global effort to implement the Protocol, and the desire to avoid duplication, written authorization from another nation that is a Party to the Madrid Protocol is an adequate substitute for a permit under the AEPA.

Permit application forms are appended to the Antarctic Environmental Protection Regulations. For a copy of the Regulations, the permit application form, or general inquiries, contact the office identified below. Permit applications must be directed to:

Marine Protection Programs

Environment Canada (Attn: Antarctic Environmental Program)

351 St. Joseph Boulevard, 16th Floor

Place Vincent Massey

Gatineau, Quebec, K1A 0H3 Canada

Tel: 819-956-1313

E-mail: antarctique-antarctic@ec.gc.ca,

www.ec.gc.ca/gdd-mw/default.asp?lang=En&n= AEB7D114-1.

Paul Mudroch (*paul.mudroch*@*ec.gc.ca*) works in the Marine Environmental Protection office of Environment Canada and is responsible for Antarctic permitting.

# News in Brief

16

Rosemary Burd wrote to advise us that her uncle, Lieut. Oliver R. Burd (*CARN Newsletter*, **20**, p. 3), is probably the only Canadian honoured in the memorial, "For those who lost their lives in Antarctica in pursuit of science to benefit us all", dedicated in the crypt of St Paul's Cathedral in London, England, on 10 May 2011. He joined the Royal Navy after attending Dartmouth at the age of 17, following the death of both his parents in Saskatchewan. The memorial is a circular plaque in riven Welsh slate, designed by Graeme Wilson, showing a map of the Antarctic and South Atlantic with a group of penguins at the bottom and inscribed around the edge. Two days later, an Antarctic Monument was unveiled at the Scott Polar Research Institute in Cambridge, England. Designed by Oliver Barratt, it is the part that represents the mould from which the other, to be erected in the Antarctic, was cast. The monuments suggest both the links between the United Kingdom and the Antarctic and the separation experienced by explorers and scientists. For more information on the memorial and monuments see the website of the British Antarctic Monument Trust (www. antarctic-monument.org).

# CCAR/CCRA Members and Advisers

Marianne Douglas, Director (Chair) Canadian Circumpolar Institute University of Alberta 8625 – 112 Street Edmonton, Alberta T6G 0H1 Tel: (780) 492-0055 Fax: (780) 492-1153 msdougla@ualberta.ca

Kathy Conlan Canadian Museum of Nature P.O. Box 3443, Station D Ottawa, Ontario K1P 6P4 Tel: (613) 364-4063 Fax: (613) 364-4027 kconlan@mus-nature.ca

Thomas S. James Geological Survey of Canada Natural Resources Canada 9860 West Saanich Road P.O. Box 6000 Sidney, British Columbia V8L 4B2 Tel: (250) 363-6403 Fax: (250) 363-6565 tjames@nrcan.gc.ca Émilien Pelletier

Institut des sciences de la mer de Rimouski (ISMER) 310, allée des Ursulines, C.P. 3300 Rimouski, Québec G5L 3A1 Tel: (418) 723-1986 x 1764 Fax: (418) 724-1842 emilien\_pelletier@uqar.qc.ca

Peter L. Pulsifer, Research Assoc. Geomatics and Cartographic Research Centre Carleton University, and National Snow and Ice Data Center 449 UCB, University of Colorado Boulder, CO 80309, USA Tel: (613) 620-7195

Fax: (613) 249-7067 pulsifer@nsidc.org Martin Sharp Earth and Atmospheric Sciences University of Alberta 1–26 Earth Sciences Building Edmonton, Alberta T6G 2E3 Tel: (780) 492-4156 Fax: (780) 492-2030 martin.sharp@ualberta.ca Dave Williams McMaster Centre for Medical Robotics St. Joseph's Healthcare 50 Charlton Avenue East Hamilton, Ontario L8N 4A6 Tel: (905) 521-6197 willd@mcmaster.ca

Fred Roots (Antarctic Adviser CPC) Environment Canada 351 St. Joseph Blvd, 1st Floor Ottawa, Ontario K1A 0H3 Tel: (819) 997-2393 Fax: (819) 997-5813 fred.roots@ec.gc.ca

Wayne Pollard (Past Chair) Department of Geography McGill University 805 Sherbrooke Street West Montréal, Quebec H3A 2K6 Tel: (514) 398-4454 Fax: (514) 398-7437 pollard@felix.geog.mcgill.ca



### **CARN** Newsletter

All rights reserved

© Canadian Polar Commission/ Canadian Antarctic Research Network

Simon Ommanney (CCAR Secretary) 56 Spinney Road, P.O. Box 730 R.R. #1, Glenwood, Yarmouth County Nova Scotia BOW 1W0 Tel: (902) 643-2527 simon.ommanney@ns.sympatico.ca

Editor: C. Simon L. Ommanney Please send contributions and correspondence to: C. Simon L. Ommanney Editor, CARN Newsletter Address above.

Canadian Polar Commission Suite 1710, 360 Albert Street Ottawa, Ontario K1R 7X7 Tel: (613) 943-8605 Fax: (613) 943-8607 mail@polarcom.gc.ca www.polarcom.gc.ca

