have not been edited; \mathbf{C} they are released as \hat{f}

OPEN FILE

DOSSIER PUBLIC

7709

2015

submitted by the author

ue soumises par l'auteu

Characterization of mineralizing fluids and fluid-structural relationships in the Phoenix uranium deposit, southeastern Athabasca Basin, northern Saskatchewan: preliminary core and petrographic studies

Introduction

The Phoenix deposit, a high-grade unconformityrelated uranium deposit associated with a NEtrending moderately SE-dipping reverse fault (WS shear zone), is located 35 km southwest of the world-class McArthur River uranium deposit in the southeastern Athabasca Basin (Fig.1). Previous geological and geochemical studies have revealed features similar to other unconformity-related uranium deposits in the region (e.g. Kerr, 2010; Power et al., 2012; Dann et al., 2014), but the composition, temperature and pressure of the fluids associated with mineralization have not yet been investigated with fluid inclusion techniques. Furthermore, like other well-studied unconformityrelated uranium deposits, the structural controls on mineralization, particularly the hydrodynamic relationship between structures (and related stresses) and fluid pressure, are not well understood. The main objectives of this study are to try to determine the fluid composition, thermal conditions and fluid-structural relationships in the Phoenix deposit through a combination of field (drillcore) investigation and petrographic, microstructural and fluid inclusion studies.

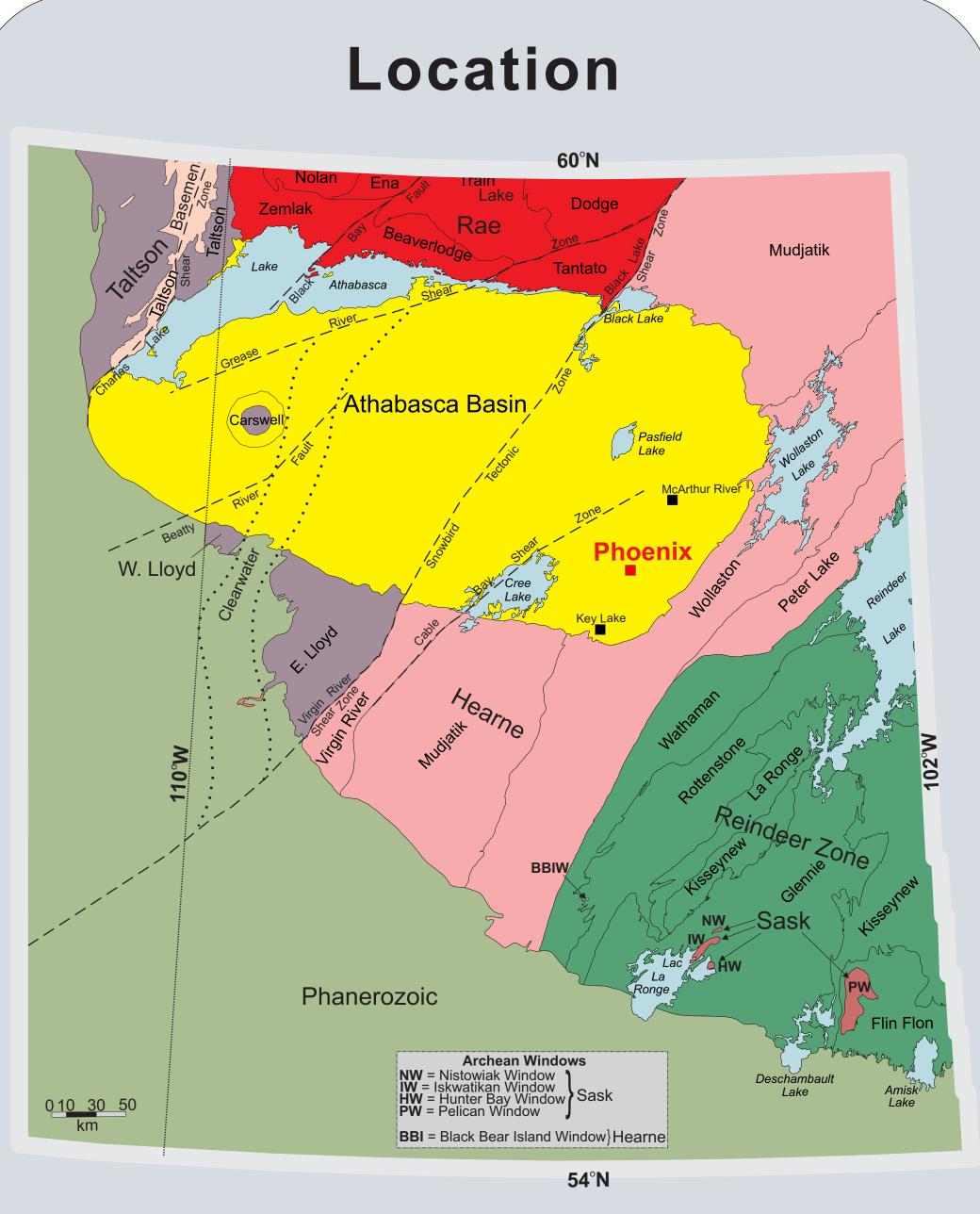
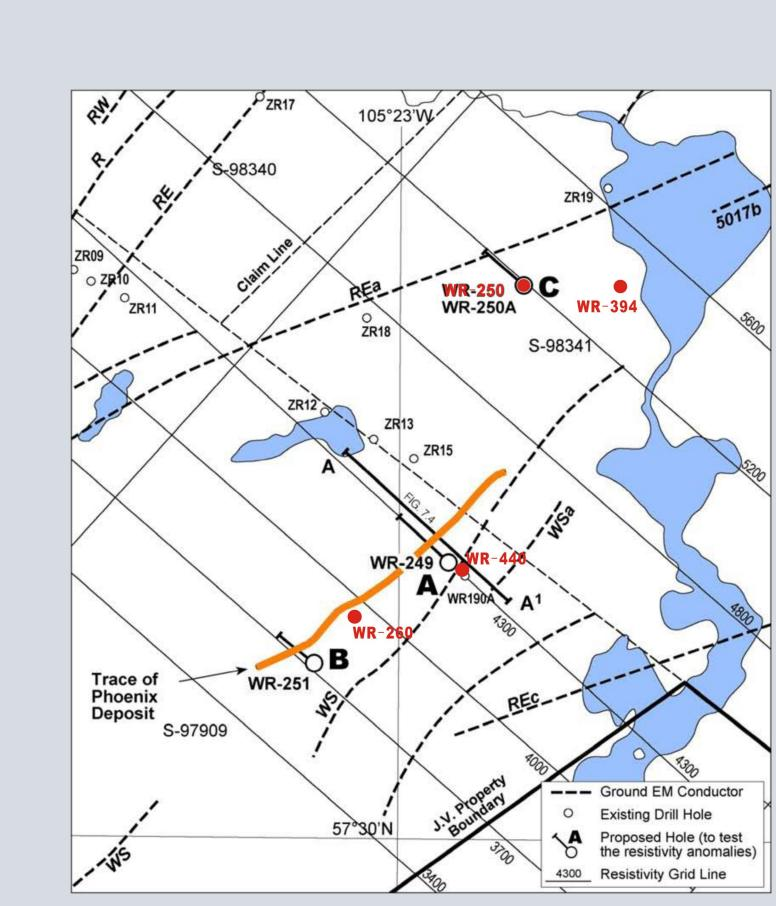


Fig.1: The Phoenix deposit is geographically located in the southeast corner of the Athabasca Basin, 35 km southwest of the McArthur River mine and 25 km northeast of the Key Lake mill (modified from Card et al.2007).





- rocks;



Field drill-core investigation

Fig. 2: Map locations of studied drill cores, WR-260, WR-440, WR-250, and WR-394 (modified from Arseneau and Revering,

1) Thirty-five samples were examined from the six drill cores (Fig.2) to determine lithological characteristics and document different varieties of fracture/vein fillings and associated alteration; six of the samples are oriented (Fig.4-B&D);

2) The basement is dominated by granulite grade graphitic pelitic to psammopelitic rocks (Fig.4-A);

3) The pelitic rocks are invaded by dm to mthick foliation parallel bodies of massive quartz (Fig.4-B) and spatially associated (gradational) pegmatite (Fig.4-C), in places with extensive silicification of host

4) Graphite of probable hydrothermal origin is abundant in these zones (Fig.4-D);

5) Intense silicification was observed along the unconformity surface, and clasts of 'quartzite' (hydrothermal quartz?, Q-H) were observed in the basal conglomerate of the Athabasca Group (Manitou Falls Fm [Read Fm in Fig.3]);

6) A younger generation of fractures and microbreccia zones, characterized by vuggy quartz infillings, cut both the silicified basement rocks (Fig.4-E) and overlying sandstone (Fig.4-F); Locally these fractures are lined by graphite

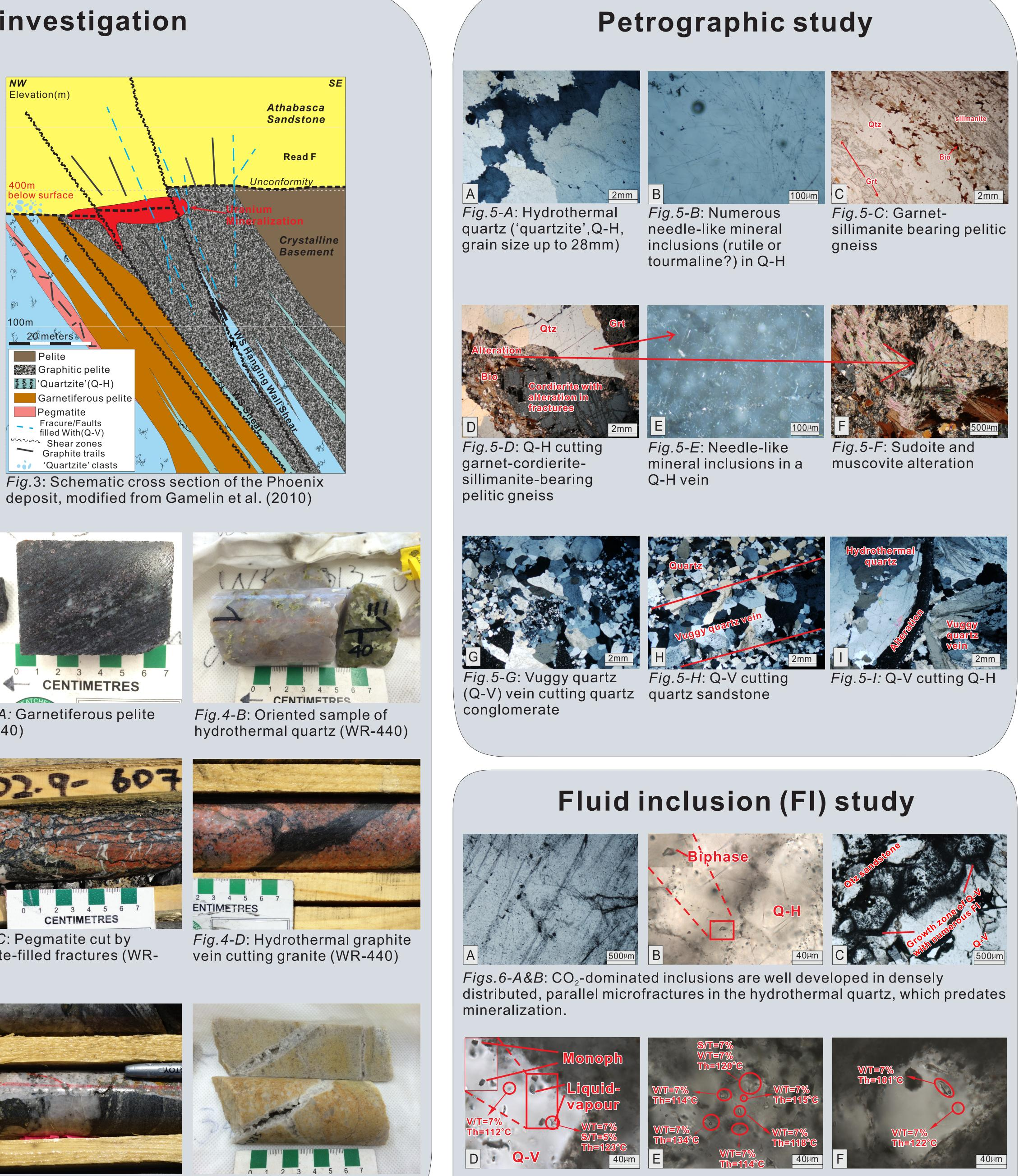




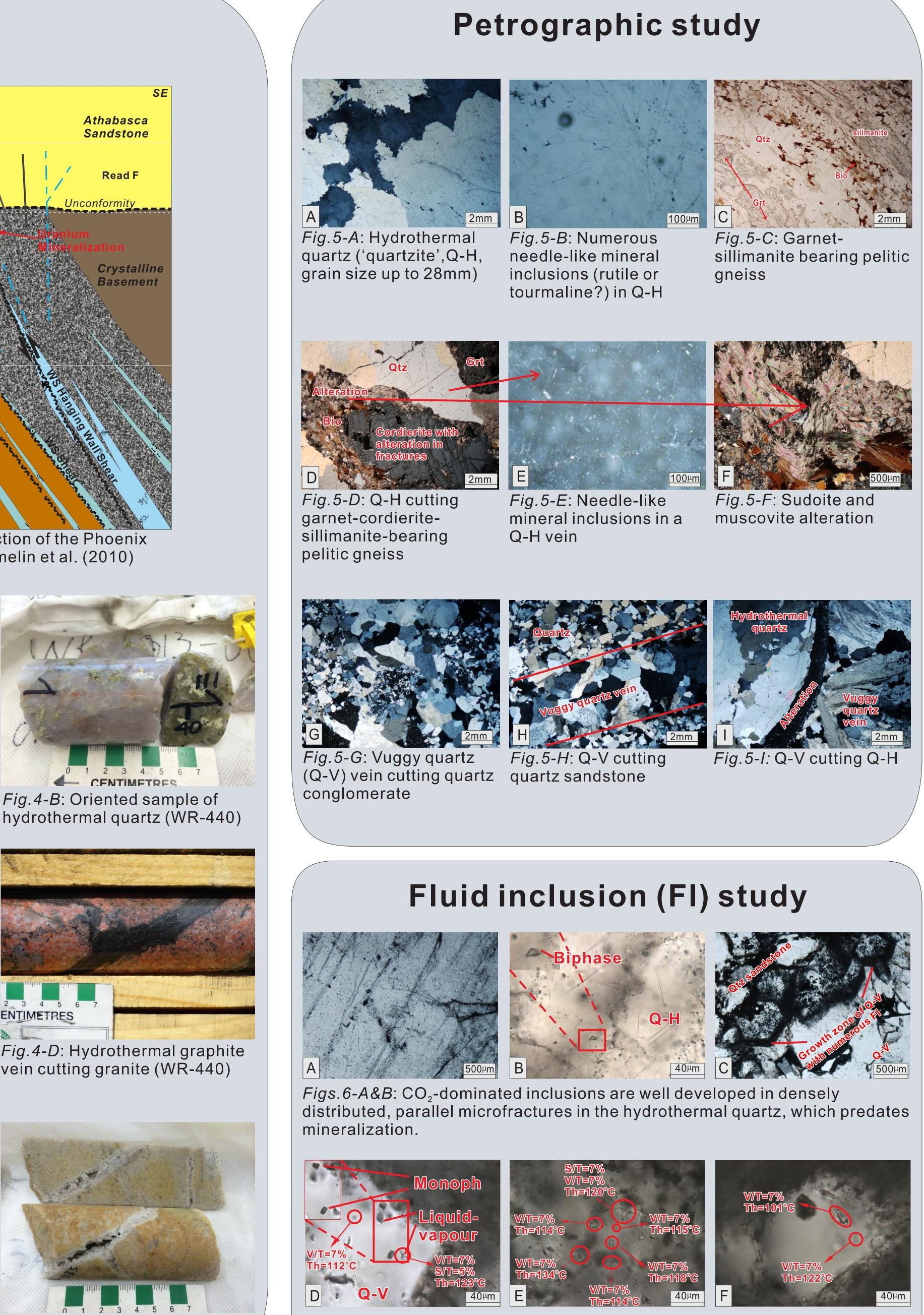
Fig.4-A: Garnetiferous pelite (WR-440)

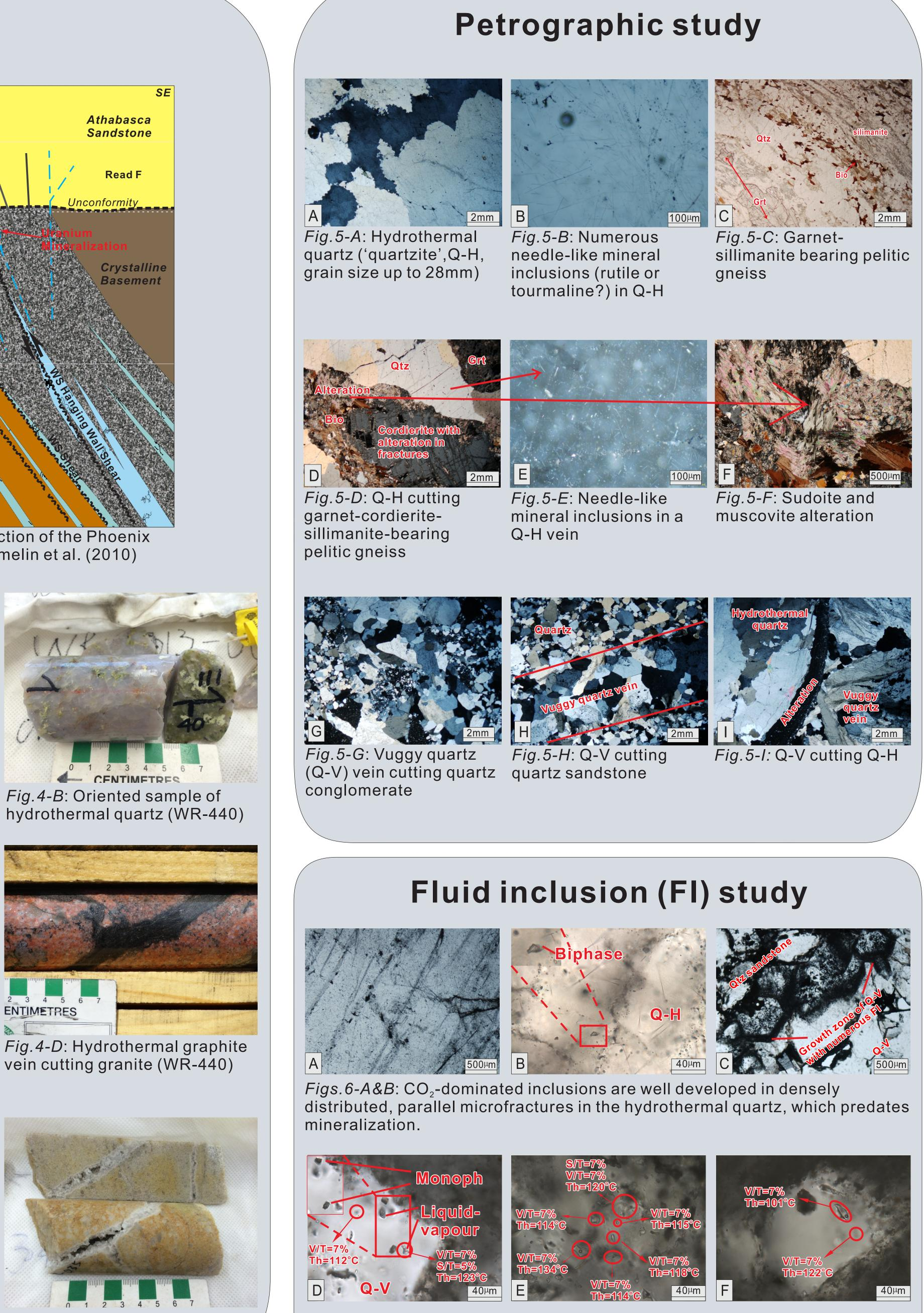


Fig.4-C: Pegmatite cut by graphite-filled fractures (WR-



Fig.4-E: Pelite with hydrothermal Fig.4-F: Vuggy Quartz cutting quartz cut by vuggy quartz vein (WR-440)





sandstone (WR-250)







K. Wang¹, G. Chi¹, K.M. Bethune¹, Z. Li¹ and C.D. Card²

Figs.6-C,D,E&F: abundant vapour-only aqueous inclusions found in the euhedral crystals of the secondary vuggy quartz veins and cements.



Publications in this series have not been edited; they are released as submitted by the author. © Her Majesty the Queen in Right of Canada, as represented by the Minister of Natural Resources Canada, 2015 doi:10.4095/295853

Summary and conclusions

- 1) Collectively, the field and petrographic observations, coupled with preliminary fluid inclusion analysis, are consistent with a two-stage history:
- a) extensive pre-Athabasca hydrothermal alteration with associated generation of hydrothermal quartz (Q-H) and pegmatite;
- b) post-Athabasca brittle faulting/fracturing and infiltration of a second generation of quartz (Q-
- 2) Petrographic studies of the quartz-rich rock (Q-H) indicates that the quartz grains are very coarse (up to 28mm) and contain abundant needle-like mineral inclusions (rutile or tourmaline?), suggesting the rock may be quartz generated by hydrothermal activity;
- 3) CO₂-dominated inclusions are well developed in densely distributed, parallel microfractures in the hydrothermal quartz (Q-H) in the basement, suggesting relatively high fluid pressure;
- 4) Abundant vapour-only aqueous inclusions were found in the euhedral crystals of the secondary cements and vuggy quartz veins (Q-V) near the unconformity and in the overlying Manitou Falls Formation. This, together with the low homogenization temperatures (101 to 134°C) of co-existing biphase aqueous inclusions, suggests low fluid pressures and probable boiling;
- 5) The brittle-style deformation associated with emplacement of this secondary quartz contrasts with the ductile deformation in the basement;
- 6) At present it is uncertain whether or not the fluids represented by these inclusions were directly related to mineralization;
- 7) Ongoing studies aim to characterize the nature and sequence of structures and related mineralizing fluids (fluid composition, temperature and pressure), as well as to evaluate the stress regime during mineralization, through the orientation of microfractures and fluid inclusion planes.

Acknowledgments

This project is supported by the TGI-4 (Targeted Geoscience Initiative Four) program of Natural Resources Canada. The study has benefitted from collaboration with the Saskatchewan Geological Survey. We also would like to thank Denison Mines Corporation for supporting the field logistics.

References

seneau, G. and Revering, C., 2010. Technical Report on the Phoenix Deposit (Zones A & B) – Wheeler River Project, Eastern Athabasca Basin, Northern Saskatchewan, Canada; NI 43-101 technical report prepared for Denison Mines Corp., by SRK Consulting ard, C., Pana, D., Portella, P, Thomas, D.J., Annesley, I.R., 2007. Basement rocks of the Athabasca Basin, Saskatchewan and Alberta; in EXTECH IV: Geolog and Uranium Exploration TECHnology of the Proterozoic Athabasca Basin, Saskatchewan and Alberta, C.W. Jefferson and G. Delaney (eds.); Geol. Surv. Canada, Bulletin 588, p.69-87 Dann, J., Hattori, K., Potter, E.G., and Sorba, C., 2013. Discrimination of Elemental Assemblages in the Alteration Halo of the Phoenix Deposit, Saskatchewan Through Applied GIS; Geological Survey of Canada, Open File 7463. doi:10.4095/293122 melin, C., Sorba, C., Kerr, W., 2010. The discovery of the Phoenix Deposit: A new high-grade Athabasca Basin unconformity-type uranium deposit, skatchewan, Canada; Saskatchewan Geol. Surv. Open House, 2010 Abstract Volume. p. 17. r, W.C., 2010. The discovery of the Phoenix deposit: a new high-grade Athabasca Basin unconformity-type uranium deposit, Saskatchewan, Canada, In R.J Goldfarb, E.E. Marsh and T. Monecke (eds.), The Challenge of Finding New Mineral Resources: Global Metallogeny, Innovative Exploration, and New Discoveries, Volume II: Zinc-Lead, Nickel-Copper-PGE, and Uranium; Society of Economic Geologists, Special Publication 15, p. 703-725. ower, M.J., Hattori, K., Sorba, C., and Potter, E.G., 2012. Geochemical anomalies in the soil and uppermost siliciclastic units overlying the Phoenix uranium deposit, Athabasca Basin, Saskatchewan; Geological Survey of Canada, Open File 7257, 36 p. doi:10.4095/291981

Canada

Presented at the Joint Annual Geological Association of Canada - Mineralogical Association of Canada (GAC-MAC) meeting, Fredericton, May 24-26, 2014.

Wang, K., Chi, G., Bethune, K.M., Li, Z., and Card, C.D., 2015. Characterization of

mineralizing fluids and fluid-structural relationships in the Phoenix uranium deposit.

southeastern Athabasca Basin, northern Saskatchewan: preliminary core and petrographic studies; Geological Survey of Canada, Open File 7709, 1 poster. doi:10.4095/295853

Recommended citation