

EDUCATION for ADULTS

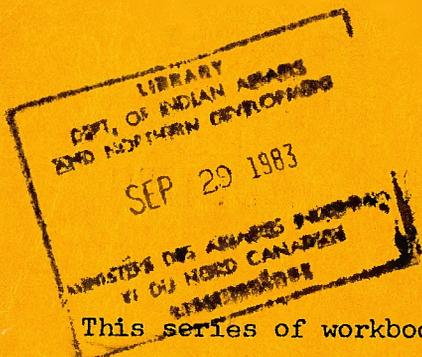
ADULT EDUCATION SECTION
EDUCATION DIVISION
NORTHERN ADMINISTRATION BRANCH

Department of Northern Affairs & National Resources

OTTAWA, CANADA

1964

E96.2
N44
c.1



FOREWORD

This series of workbooks has been prepared for Adults in Northern Canada who are learning English as a second language. Each workbook is experimental and subject to revision.

B. Thorsteinsson
Chief, Education Division



Indian and Northern
Affairs Canada

Affaires indiennes
et du Nord Canada

LIBRARY

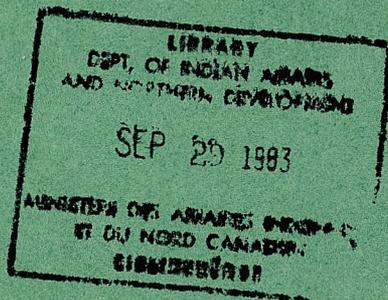
BIBLIOTHÈQUE

This book is due
back one month
from date of
loan.

Renvoyer d'ici un
mois à compter
de la date
d'emprunt.

E96.2
N44
c.1

THE NORTHWEST TERRITORIES
of
CANADA



Prepared by

G.H.Needham, Curriculum Section
F.I.McKay, Adult Education Section

ADULT EDUCATION SECTION
EDUCATION DIVISION

NORTHERN ADMINISTRATION BRANCH

Department of Northern Affairs & National Resources

OTTAWA, CANADA

1964

FOREWORD


This workbook has been prepared for Adults in Northern Canada who are learning English as a second language. It is experimental and subject to revision.

B. Thorsteinsson
Chief, Education Division

CONTENTS

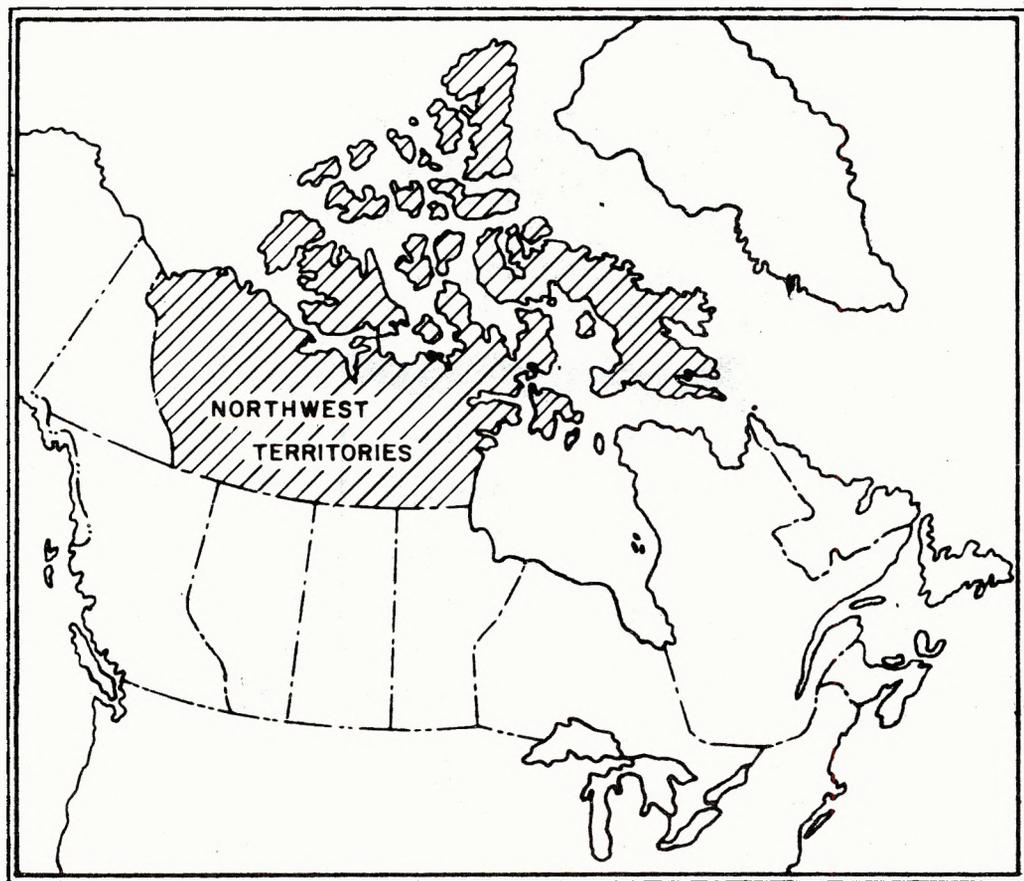
- Lesson 1
People of the Northwest
Territories
 - Lesson 2
The Territories
 - Lesson 3
The Arctic & the Mackenzie
Districts
 - Lesson 4
The Arctic District
 - Lesson 5
The Mackenzie District
 - Lesson 6
Distance
 - Lesson 7
Growth
 - Lesson 8
The Council of the N.W.T.
 - Lesson 9
Provincial Government
 - Lesson 10
Federal Government
- Word List

PEOPLE OF THE
NORTHWEST TERRITORIES



Coat of Arms

PEOPLE OF THE NORTHWEST TERRITORIES



PEOPLE OF THE
NORTHWEST TERRITORIES

1. You live in the Northwest Territories.
2. The Northwest Territories are in Northern Canada.
3. 23,000 people live in 1,300,000 square miles of country.
4. Eskimos, Indians, and Other People live in this northern land.

PRINT


Canada Canada

country country

territory territory

province province

THE TERRITORIES

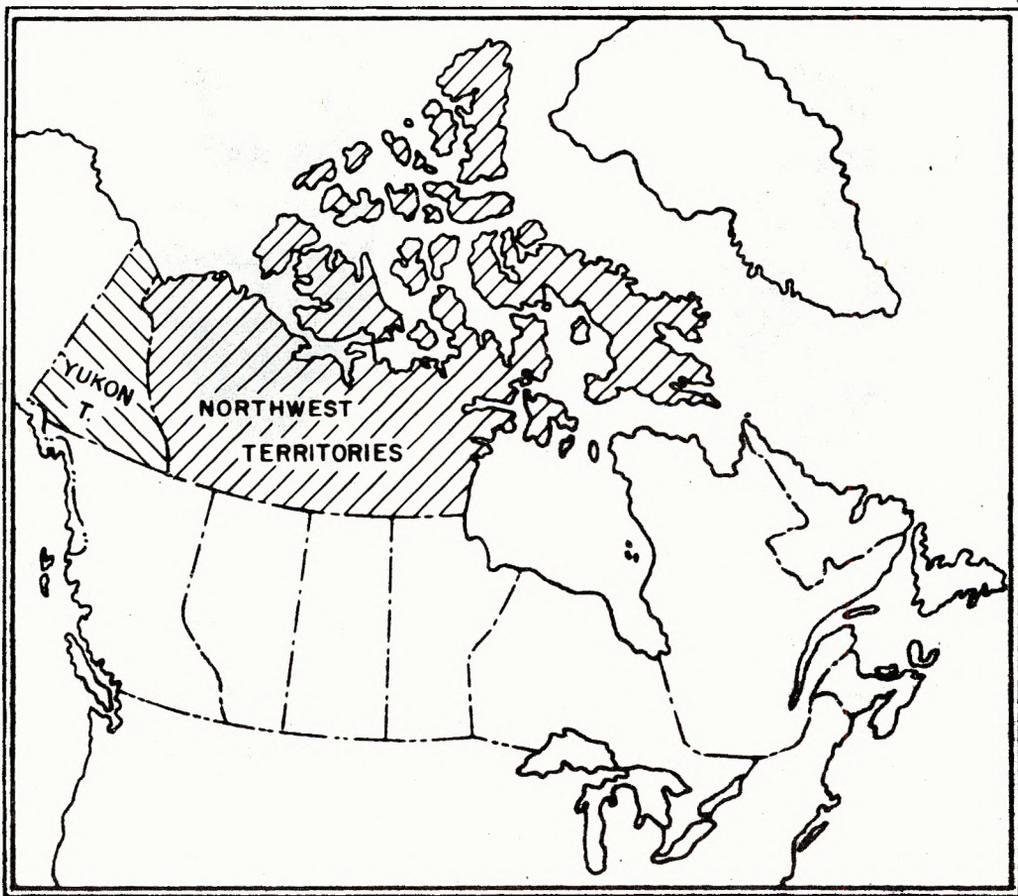


Coat of Arms
of the
Yukon Territory



Coat of Arms
of the
Northwest Territories

THE TERRITORIES



THE TERRITORIES

1. There are two territories and ten provinces in Canada.
2. The territories are in the North and the provinces are in the South.
3. The Northwest Territories are east of the Yukon Territory.
4. The Yukon Territory is west of the Northwest Territories.

PRINT


north north north

south south south

east east east

west west west

THE ARCTIC AND THE MACKENZIE
DISTRICTS



Caribou

THE ARCTIC AND THE MACKENZIE DISTRICTS



THE ARCTIC AND THE MACKENZIE DISTRICTS

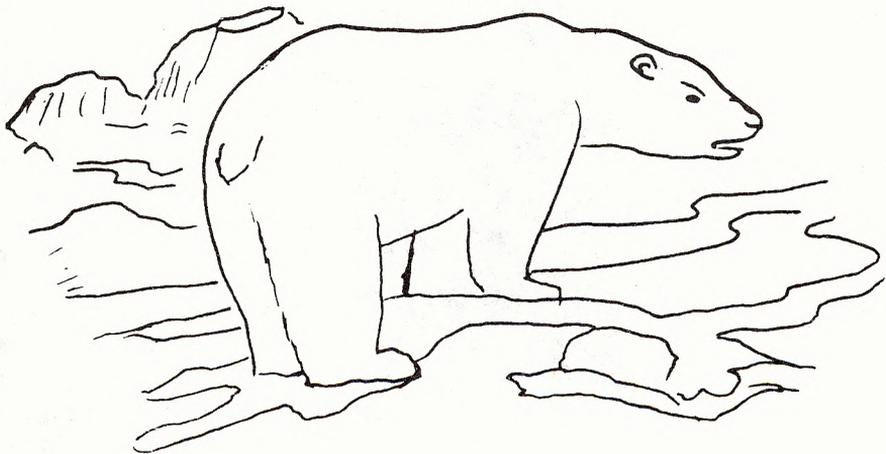
1. The Northwest Territories are divided into the Arctic District and the Mackenzie District.
2. No trees grow in the Arctic District.
3. Trees grow in the Mackenzie District.
4. The people of the Arctic District get much food from the Ocean.

5. The people of the Mackenzie District get much food from the rivers and lakes.

6. The people of the Arctic District live near the Ocean.

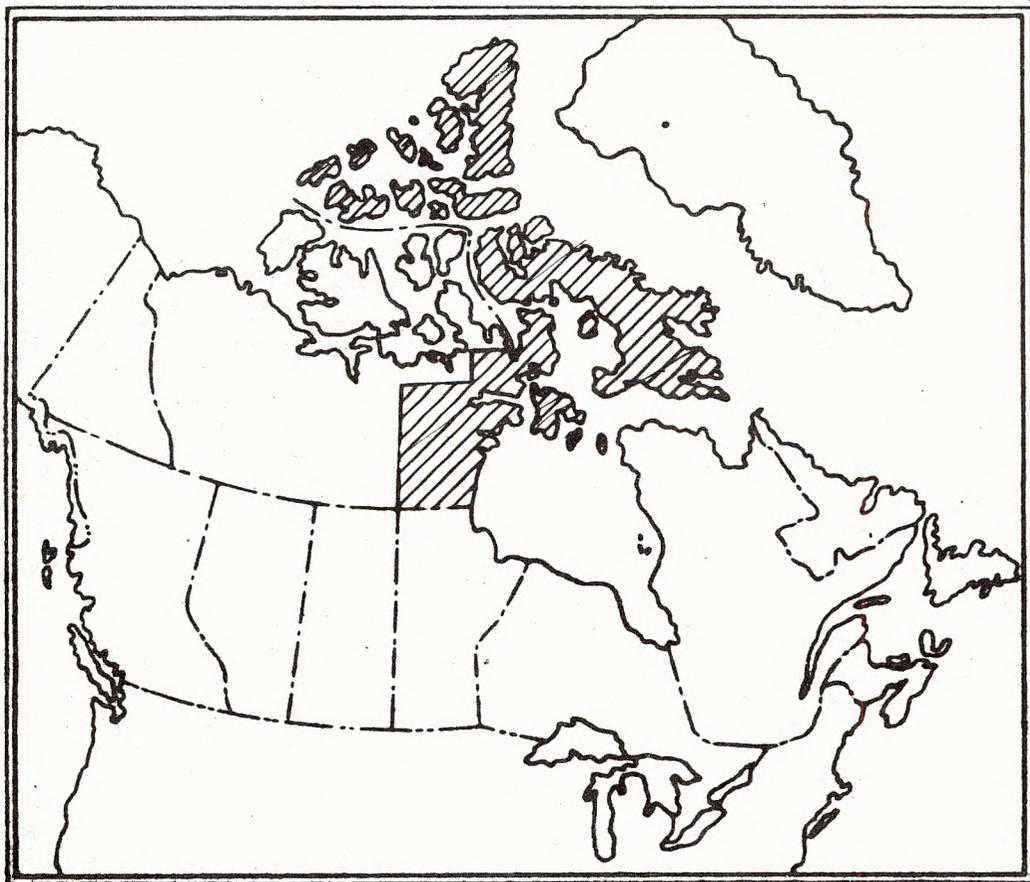
7. The people of the Mackenzie District live near the rivers and lakes.

THE ARCTIC DISTRICT



Polar Bear

THE ARCTIC DISTRICT



THE ARCTIC DISTRICT

1. The Arctic District is the east of the Northwest Territories.
2. Eskimos and Other People live in the Arctic District.
3. No trees grow because it is so cold.

PRINT


Arctic Arctic

cold cold cold

Eskimo Eskimo

people people

THE MACKENZIE DISTRICT



Wood Buffalo

THE MACENZIE DISTRICT



THE MACKENZIE DISTRICT

1. The Mackenzie District is the west of the Northwest Territories.
2. Indians, Eskimos, and Other People live in the Mackenzie District.
3. Trees grow in the south and west.
4. The Mackenzie River runs north into the Arctic Ocean.

PRINT

Mackenzie Mackenzie

trees trees trees

Indian Indian

live live live

DISTANCE



DISTANCE

1. It is a long distance from Baker Lake to Yellowknife.
2. It would take many sleeps to travel by dog team.
3. People from the east do not visit with people of the west.
4. People from the west do not visit with people of the east.


PRINT

● distance distance

visit visit visit

● long long long

● team team



Moose

GROWTH

1. The Arctic District has grown slowly.
2. The Mackenzie District has grown quickly.
3. There are no highways in the Arctic District.

GROWTH

4. Highways have been built in the Mackenzie District.
5. Most settlements in the Arctic District are small.
6. The settlements in the Mackenzie District are small and large.

PRINT

quickly quickly

slowly slowly

large large

small small

REVIEW

Northwest Territories

Arctic District

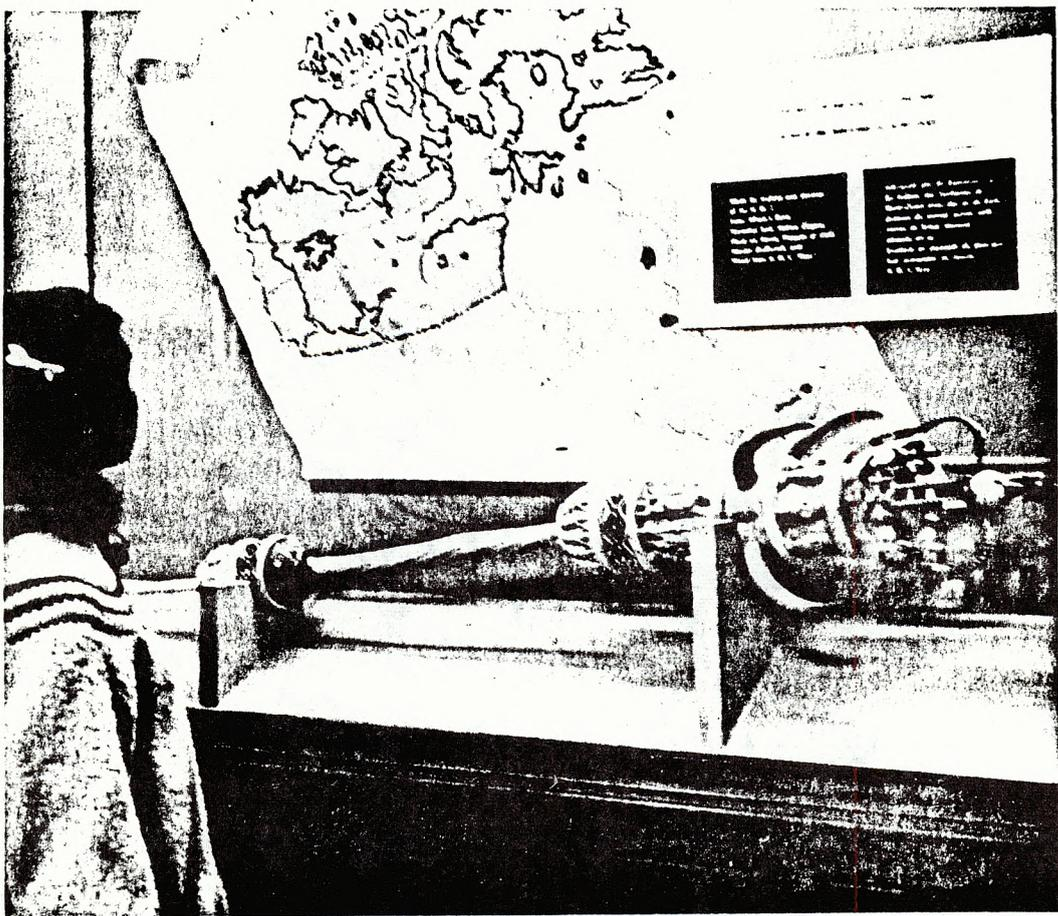
Mackenzie District

THE COUNCIL
OF
THE NORTHWEST TERRITORIES



Arctic avens

THE COUNCIL OF THE NORTHWEST TERRITORIES



The Kace

THE COUNCIL
OF
THE NORTHWEST TERRITORIES

1. The Council of the Northwest Territories governs the Northwest Territories.
2. The Council meets twice a year.
3. The Council makes laws for the people of the Northwest Territories.
4. Laws are made to help the people.

PRINT

Council Council

governs governs

meets meets

laws laws laws

PROVINCIAL GOVERNMENT



BRITISH COLUMBIA



ALBERTA



SASKATCHEWAN



MANITOBA



ONTARIO



QUEBEC



NEW BRUNSWICK



PRINCE EDWARD ISLAND



NOVA SCOTIA



NEWFOUNDLAND

Coats of Arms of the Provinces of Canada

PROVINCIAL GOVERNMENT



PROVINCES

British Columbia
Alberta
Saskatchewan
Manitoba
Ontario

Quebec
New Brunswick
Nova Scotia
Prince Edward Island
Newfoundland

PROVINCIAL GOVERNMENT

- 1. A provincial government governs a province.

2. Each province has a capital city.

- 3. The provincial government meets in the capital city.

4. The provincial government makes laws for the people of the province.

-

PRINT

provincial

government


each each

FEDERAL GOVERNMENT



The Parliament Buildings in Ottawa

FEDERAL GOVERNMENT



An Aerial View of Ottawa

FEDERAL GOVERNMENT

1. A federal government governs the people of Canada.
2. The federal government meets in Ottawa.
3. Ottawa is the capital of Canada.
4. The federal government makes laws for the people of Canada.

PRINT

Canada Canada

federal federal

Ottawa Ottawa

WORD LIST

	<u>English</u>	<u>Vernacular</u>
1.	a	_____
2.	and	_____
3.	Arctic Avens	_____
4.	Arctic District	_____
5.	are	_____
6.	Baker Lake	_____
7.	because	_____
8.	been	_____
9.	built	_____
10.	by	_____
11.	Canada	_____
12.	capital	_____
13.	caribou	_____
14.	city	_____
15.	coat of arms	_____
16.	cold	_____
17.	Council	_____
18.	country	_____
19.	distance	_____
20.	divided	_____
21.	do	_____
22.	dog	_____

WORD LIST


	<u>English</u>	<u>Vernacular</u>
67.	Northwest	_____
68.	not	_____
69.	Ocean	_____
70.	of	_____
71.	Other People	_____
72.	Ottawa	_____
73.	people	_____
74.	Polar Bear	_____
75.	print	_____
76.	province	_____
77.	provinces	_____
78.	provincial	_____
79.	quickly	_____
80.	River	_____
81.	rivers	_____
82.	runs	_____
83.	settlements	_____
84.	sleeps	_____
85.	slowly	_____
86.	small	_____
87.	so	_____
88.	south	_____

WORD LIST

	<u>English</u>	<u>Vernacular</u>
89.	South	_____
90.	square	_____
91.	take	_____
92.	team	_____
93.	ten	_____
94.	Territory	_____
95.	Territories	_____
96.	the	_____
97.	to	_____
98.	twice	_____
99.	two	_____
100.	visit	_____
101.	west	_____
102.	West	_____
103.	will	_____
104.	with	_____
105.	Wood Buffalo	_____
106.	would	_____
107.	year	_____
108.	Yellowknife	_____
109.	you	_____
110.	Yukon	_____



PRINTING & WRITING



ADULT EDUCATION SECTION

EDUCATION DIVISION

NORTHERN ADMINISTRATION BRANCH

Department of Northern Affairs & National Resources

OTTAWA, CANADA

1964

Name- _____

Address- _____

Date- _____

FOREWORD

This workbook is for use with Adult Education courses and provides exercises in printing and writing. It is experimental and subject to revision.

B. Thorsteinsson
Chief, Education Division

Prepared by

G.H. Needham, Curriculum Section

F.I. McKay, Adult Education Section

PRINT

A B C D E F G



PRINT

H

I

J

K

L

M



PRINT

N O P Q R S T



PRINT

U

V

W

X

Y

Z



PRINT

a b c d e f g



PRINT

h

i

j

k

l

m



PRINT

n o p q r s t



PRINT

u

v

w

x

y

z



PRINT your name and number



PRINT your address.



PRINT your name, number & address



ADDRESS the envelope

From
M. Jones
Tuk., N.W.T.

Mr. Johnny Aleekuk
Reindeer Station
N. W. T.

WRITE

a b c d e f g

WRITE

h i j k l m

WRITE

n o p q r s t

WRITE

w w w w y z

WRITE

A B C D E F G

WRITE

H I J K L M

WRITE

N O P Q R S T

WRITE

u v w x y z

WRITE the figures 1 to 10

1 2 3 4 5 6 7 8 9 10

WRITE the figures 11 to 20

11 12 13 14 15 16 17 18 19 20

PRINT or WRITE the days of the
week.

Monday Tuesday
Wednesday Thursday
Friday Saturday
 Sunday

PRINT or WRITE the months of
the year.

January

February

March

April

May

June

July

August

September

October

November

December

A LETTER
to Sally Kate, E2-6, of Baker Lake,
N.W.T.

92 Maclaren St.,
Ottawa, Ontario,
April 29, 1964.

Dear Sally;

Thank you for helping me
when I was in Baker Lake. You
interpreted very well. I will
send your book back in the
summer.

I hope that you are enjoying
your work at school.


Please write and tell me
about the people in Baker Lake.

Yours sincerely,

Glenn Needham

PRINT or WRITE a letter to a
friend.

ADDRESS the envelope to your
friend.



PRINT or WRITE five sentences
about your settlement.

