

**ATL 111** 

Canadian

Sailing

Directions

St. Lawrence River, Île Verte to Québec and Fjord du Saguenay

2022/08



#### Pictograph legend

$\bigcirc$	Anchorage	<del></del>	Current	Ø	Radio calling-in point
$\searrow$	Wharf		Caution	lacksquare	Lifesaving station
	Marina	<b>\</b> .	Light		Pilotage

#### Report discrepancies between real-world observations and descriptions in the publication

Users of this publication are requested to forward information regarding newly discovered dangers, changes in aids to navigation, the existence of new shoals or channels, or other information that would be useful for the correction of nautical charts and publications affecting Canadian waters to: <a href="mailto:chsinfo@dfo-mpo.gc.ca">chsinfo@dfo-mpo.gc.ca</a>.

#### **IMPORTANT NOTICE**

The Canadian Hydrographic Service no longer produces hard copies of its publications.

Updates are published in Notices to Mariners at <u>notmar.gc.ca</u> and on the Canadian Hydrographic Service website at <u>charts.gc.ca</u>

#### REPRODUCTION FOR PERSONAL USE

This digital publication - as published in <u>charts.gc.ca</u> - may be printed or reproduced in any format, without charge or further permission, provided that it is for non-commercial purposes, i.e. not for sale or any profit whatsoever.

To be used for navigation, the reproduction must be an unaltered, true copy of the publication found in <a href="mailto:charts.gc.ca">charts.gc.ca</a>, and kept up-to-date at all times.

#### REPRODUCTION FOR COMMERCIAL PURPOSES

This publication shall not be printed or otherwise reproduced in whole or in part for commercial purposes (i.e. in the purpose of sale or any profit whatsoever, as opposed to personal use), without prior written permission from the Canadian Hydrographic Service.

For full terms and conditions, visit <a href="mailto:charts.gc.ca">charts.gc.ca</a> or email <a href="mailto:chsinfo@dfo-mpo.gc.ca">chsinfo@dfo-mpo.gc.ca</a>.

Published under the authority of the Canadian Hydrographic Service Fisheries and Oceans Canada 200 Kent Street, Ottawa, Ontario, Canada, K1A 0E6

© Her Majesty the Queen in Right of Canada, 2022 Catalogue No. Fs74-53E-PDF ISSN 2816-4814 Ottawa

# **Record of Changes**

As the CHS acquires new information, relevant changes are applied to Sailing Directions volumes in order to maintain safety of navigation. It is the responsibility of the mariner to maintain their digital Sailing Directions file by ensuring that the latest version is always downloaded. Visit <a href="maintaintenant-changes">charts.gc.ca</a> to download the most recent version of this volume, with all current changes already incorporated.

The table below lists the changes that have been applied to this volume of Sailing Directions. This record of changes will be maintained for the current calendar year only

Date	Chapter /	Description of Change
05/2022	Paragraph C3/P123	Specifications added to aid to navigation 1890.
05/2022	C1/P36	Supression of aid to navigation 1774.
08/2022	C1/P134	Addition - Landmarks
08/2022	C2/P43	Update - Lights
08/2022	C2/Table 2.3	Update - Depth
08/2022	C3/P130	Addition - Landmarks
08/2022	C3/P140	Update - Tower

	Preface	V
	Explanatory notes	V
	Abbreviations	VIII
CHAPTER 1	Cap de Bon-Désir to Cap Brûlé through Chenal du Nord General	1-1
	Limits • Coast • Main shipping channel • Risks of collision •	_ `
	Calling-in-points • Current and tidal streams • Saguenay—St. Lawrence	
	Marine Park • Anchorage • Ice • Search and Rescue	
	Cap de Bon-Désir to Cap de la Tête au Chien	_ 1-3
	Cap de la Tête au Chien to Cap aux Oies	_ 1-7
	Port of Pointe-au-Pic	_ 1-9
	Cap aux Oies to Sault-au-Cochon	1-10
	Île aux Coudres	1-10
	Sault-au-Cochon to Cap Brûlé	1-13
CHAPTER 2	Cap Brûlé to Québec General	2-1
	Limits • Coast • Main shipping channel • Risk of collision •	_
	Calling-in-points • Tide and tidal streams • Anchorage • Ice	
	Cap Brûlé to Sainte-Pétronille via the main shipping channel	_ 2-3
	Chenal de l'Île d'Orléans	_ 2-6
	Port of Québec	_ 2-7
	Search and Rescue • Main shipping channel in Port of Québec •	
	Bassin Louise • Petroleum Terminal • Port Services and Facilities	
CHAPTER 3	Île Verte to Pointe de Saint-Vallier through Chenal du Sud	
CIIII ILKS	General	3-1
	Limits • Coast • Secondary shipping route • Calling-in-points •	_
	Tidal streams • Anchorage • Ice • Search and Rescue	
	Île Verte to Pointe aux Orignaux	3-3
	Port of Gros-Cacouna	3-5
	Pointe aux Orignaux to Pointe de Saint-Vallier	_ _ 3-9
CHAPTER 4	Fjord du Saguenay — Tadoussac to Chicoutimi General	4-1
	Limits • Coast • Main Shipping Channel • Risk of Collision •	_ ` `
	Calling-in-points • Tide and Tidal Streams • Saguenay—St. Lawrence	
	Marine Park • Anchorage • Ice • Search and Rescue • Magnetic	
	Disturbances	
	Tadoussac to Cap à l'Est	_ 4-3
	Baie des Ha! Ha!	_ 4-7
	Cap à l'Est to Chicoutimi	4-10
	Port Saguenay	4-10
	Grande-Anse Marine Terminal • Albert-Maltais Terminal	
APPENDICES	Sail Plan	A-1
	Saguenay — St. Lawrence Marine Park	_ A-3
	Tidal Currents Table	A-6
	Upstream Beaumont Cables — Vertical Clearances	_ _ A-6
	Cap Sainte-Marguerite Cable — Vertical Clearances	_ _ A-7
	Cables Upstream Pierre-Laporte Bridge — Vertical Clearances	_ A-8
	Under-Keel Clearance	_ A-9
	Table of marina facilities	A-10
	Table of Distances	A-11
	Meteorological Table of Québec	A-13

DIAGRAMS	Grandes-Bergeronnes	1-4
	Bassin Louise	2-10
	Lévis	2-12
	Sillery	2-13
	Pont de Québec — Pofile	2-15
	Berthier-sur-Mer	3-16
	Index	I-1

he Third Edition of Sailing Directions, ATL 111—St. Lawrence River, Île Verte to Québec and Fjord du Saguenay, 2007, has been fully updated from Canadian Government and other information sources. In general, all hydrographic terms used in this booklet are in accordance with the meanings given in the Hydrographic Dictionary (Special Publication No. 32), published by the International Hydrographic Bureau.

General information for the Atlantic Coast is given in Sailing Directions, ATL 100 — General Information, Atlantic Coast, 2007. It contains navigational information and a brief description of the main port facilities as well as geographic, oceanographic and atmospheric characteristics.

Detailed descriptions of geographical areas are given in a series of volumes and booklets. Their limits are printed on the back cover. The appropriate descriptive booklet(s) of Sailing Directions should be consulted in conjunction with ATL 100 — General Information booklet, which provides additional information.

Tide, water level and current information has been revised by the Canadian Hydrographic Service.

Photographs are supplied by the Canadian Hydrographic Service and the Canadian Coast Guard, Fisheries and Oceans Canada.

Users' comments concerning the format, content or any other matter relating to *Sailing Directions* would be appreciated and should be forwarded to the Director General, Canadian Hydrographic Service, Fisheries and Oceans Canada, Ottawa, Ontario, Canada, K1A 0E6.



anadian Sailing Directions amplify charted details and provide important information of interest to navigation which may not be found on charts or in other marine publications. Sailing Directions are intended to be read in conjunction with charts quoted in the text.

#### Remarks

**Buoys** are generally described in detail only where they have special navigational significance, or where the scale of the chart is too small to clearly show all the details.

Chart references, in italics in the text, normally refer to the largest scale Canadian chart but occasionally a smaller scale chart may be quoted where its use is more appropriate.

**Tidal information** relating to the vertical movements of the water is not given and the *Canadian Tide and Current Tables* should be consulted. However, abnormal changes in water level are mentioned.

**Names** have been taken from the official source. Where an obsolete name still appears on the chart or is of local usage, it is given in brackets following the official name.

**Wreck information** is included where drying or submerged wrecks are relatively permanent features having significance for navigation or anchoring.

### Units and terminology

**Latitudes and Longitudes** given in brackets are approximate and are intended to facilitate reference to the general area on the chart quoted.

**Bearings** and **directions** refer to True North (geographic) and are given in degrees from 000° clockwise to 359°. Bearings of conspicuous objects, lights, ranges and light sectors are given from seaward. Courses always refer to course to be "made good".

**Tidal streams** and **currents** are described by the direction toward which they flow. The **ebb** stream is caused by a falling tide and the **flood** stream is caused by a rising tide. **Winds** are described by the direction from which they blow.

**Distances**, unless otherwise stated, are expressed in nautical miles. For practical purposes, a nautical mile is considered to be the length of one minute of arc, measured along the meridian, in the latitude of the position. The international nautical mile, which has now been adopted by most maritime nations, is equal to 1,852 m (6,076 ft).

**Speeds** are expressed in knots; a knot is 1 nautical mile per hour.

**Depths**, unless otherwise stated, are referred to chart datum. As depths are liable to change, particularly those in dredged channels and alongside wharves, it is strongly recommended that these be confirmed by enquiry to the appropriate local authority.

**Elevations** and **vertical clearances** are given above Higher High Water, Large Tides; in non-tidal waters they are referred to chart datum.

**Heights** of objects, as distinct from the elevations, refer to the heights of structures above the ground.

The List of Lights, Buoys and Fog Signals number is shown in brackets following the navigational aid (light, leading lights, buoy). The expression "seasonal" indicates that the navigational aid is operational for a certain period during the year; mariners should consult the List of Lights, Buoys and Fog Signals to determine the period of operation. The expression "private" means that the aid is privately maintained; it will not necessarily be mentioned in the List of Lights and its characteristics may change without issuance of a Notice to Shipping.

**Time**, unless otherwise stated, is expressed in local standard or daylight time. Details of local time kept will be found in Chapter 2 of booklet *ATL 100 — General Information*.

**Deadweight tonnage** and **mass** are expressed in metric tonnes of 1,000 kilograms. The kilogram is used for expressing relatively small masses.

**Public wharf**, owned by a government authority, is a public port facility governed by various acts and regulations. Local authorities may charge harbour, berthing and wharfage fees for use of the facility. Contact must be made with the wharfinger before using the facility.

**Conspicuous** objects, natural or artificial, are those which stand out clearly from the background and are easily identifiable from a few miles offshore in normal visibility.

**Small craft** is the term used to designate pleasure craft and in general, small vessels with shallow draught.

**Diagrams** are large scale cartographic representations of anchorages, wharves or marinas. The horizontal chart datum used is the North American Datum 1983 (NAD 83). **Depths** are in **metres** and are reduced to the chart datum to which the diagram refers. **Elevations** are in **metres** above Higher High

Water, Large Tides and in non-tidal waters, upstream of Pont Laviolette at Trois-Rivières (46°18′N, 72°34′W), above chart datum.

**Pictographs** are the symbols placed at the beginning of certain paragraphs. Their main purpose is to allow quick reference to information or to emphasize details. Consult the Pictograph Legend shown on the back cover of this booklet.



### References to other publications:

#### Canadian Coast Guard

- List of Lights, Buoys and Fog Signals
- Radio Aids to Marine Navigation (Atlantic and Great Lakes)
- Ice Navigation in Canadian Waters
- Annual Edition of Notices to Mariners

#### **Environment Canada**

- Ice Atlas, Eastern Canadian Seaboard
- The Secrets of the St. Lawrence Marine Weather Guide

#### Canadian Hydrographic Service (www.charts.gc.ca)

- Catalogue of Canadian Nautical Charts and Related Publications (Atlantic Coast)
- Canadian Tidal Manual
- Atlas of Tidal Currents St. Lawrence Estuary, from Cap de Bon-Désir to Trois-Rivières
- Tides in Canadian Waters
- Canadian Tide and Current Tables

#### Units

°C degree Celsius centimetre cm fm fathom ft foot h hour hectare ha HP horsepower kHz kilohertz kilometre km kn knot kPa kilopascal m metre mb millibar min minute MHz megahertz mm millimetre metric tonne degree (plane angle) minute (plane angle)

#### Directions

 ${\bf N}$  north

NNE north northeast NE northeast ENE east northeast

E east
ESE east southeast
SE southeast
SSE south southeast

S south

SSW south southwest SW southwest WSW west southwest

W west

WNW west northwest NW northwest NNW north northwest

#### **Various**

A.P.A. Atlantic Pilotage Authority
A.P.L. Laurentian Pilotage Authority
CCG Canadian Coast Guard
CHS Canadian Hydrographic Service
ETA estimated time of arrival
ETD estimated time of departure

HF high frequency HW high water LW low water

MCTS Marine Communications and Traffic Services

M million, mega

NAD North American Datum

No. number

SAR Search and Rescue
TDW Total deadweight
USA United States of America
VHF very high frequency
VTS Vessel Traffic Services

## Cap de Bon-Désir to Cap Brûlé through Chenal du Nord

#### General

Charts 1203, 1320, 1234, 1233, 1317

- Limits. This chapter describes Chenal du Nord in the St. Lawrence River, between Cap de Bon-Désir and Cap Brûlé.
- 2 Coast. The north shore of the St. Lawrence River, between Cap de Bon-Désir and Cap Brûlé, forms a long, wooded, granitic mountain range which projects over the high, steep cliffs of the St. Lawrence River. At the base of these cliffs, particularly at the mouths of the rivers, there are drying flats strewn with erratic boulders. All along Chenal du Nord the coast forms a series of coves and capes.
- Main shipping channel. Chenal du Nord, dredged to 12.5 m used by commercial shipping, is wide, relatively deep and gradually narrows to a width of 305 m at Cap Gribane. Commencing at Baie-Saint-Paul (47°25′N, 70°26′W), the channel is marked by buoys and leading lights.
- 4 **Risks of collision**. Manoeuvrability of large commercial vessels is restricted. Additionally, the visibility in the wheelhouse of a large vessel is often limited. All small craft must keep out of the way of these vessels which have priority.

5 The following table lists the **calling-in-points** of the *Marine Communications and Traffic Services* (MCTS) in the St. Lawrence River. For more details mariners should consult the *Annual Edition of Notices to Mariners*.

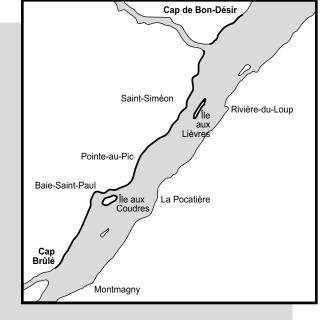


Table 1.1 Calling-in-Points on the Chenal du Nord

No.	Name	Distance (nautical miles)				
		Between	Upstream	Downstream		
		CIP.				
5A, 5E	B Les Escoumins	_	0	113		
6	Haut-fond Prince	16	16	97		
7	Île Blanche	8	24	89		
8	Cap-aux-Oies /	38	62	51		
	Saint-Roch					
9	Sault-au-Cochon /	25	87	26		
	Beaujeu					
10	Saint-Laurent-	26	113	0		
	de-l'Île-d'Orléans					

It should be noted that the local routine expression "Stay to the north", used in the St. Lawrence River communications, means to hug the "north shore" or the starboard limit for vessels navigating upbound. By agreement, an upbound vessel on the St. Lawrence River considers the "north shore" to be on its starboard side while the "south shore" is considered to be on its port side.

6 Current and tidal streams. — In this section of the estuary, the tidal streams are greatly influenced by the profile of the bottom which, at certain locations, causes strong tide rips and surf zones. Mariners may encounter cross and counter currents which may force their vessels off course. The strongest currents — up to 7 knots at the ebb of spring tides — with tide rips and eddies, are located off the banks of Île Rouge, at the junction of the Saguenay and St. Lawrence Rivers, as well as in Passage de l'Île aux Coudres.

7 In this area, when the wind blows against the current, there is a strong **tide rip** generating waves of up to 4 m, depending on the prevailing conditions. This phenomenon may be a **hazard** for small craft. For more details, mariners should consult the *Atlas of Tidal Currents* — *St. Lawrence Estuary, from Cap de Bon-Désir to Trois- Rivières* and other charted information concerning currents and tidal streams.

7.1 The hourly surface currents forecasts for the Estuary and the St. Lawrence River are available on the St. Lawrence Global Observatory Web site at <a href="www.ogsl.ca">www.ogsl.ca</a> (click on the Ocean Forecasts tab). You can obtain hourly details of the direction and speed of surface currents forecasted for the next 48 hours.

For information on water level, mariners should refer to the *Canadian Tide and Current Tables* and the hydrograph shown on the charts. In addition, a network of digital water level gauges is installed along the St. Lawrence River. This system, called *SINECO (Coastal and Ocean Water Level Information System)*, allows mariners to obtain instantaneous water levels at different sites as well as the prediction for the next few days. The most recent information on water levels can be obtained by contacting *MCTS* centres by VHF, or by calling the automated information service at 1-877-775-0790 or by visiting our Web site *www.charts.gc.ca*.

The Saguenay—St. Lawrence Marine Park is committed to the protection and development of marine resources and covers the northern half of the estuary. It stretches from Les Escoumins wharf to Gros Cap à l'Aigle. Activities within the park, as well as the utilization of the facilities, are governed by regulations. Additionally, mariners must always abide the maximum speed limit of 25 knots when proceeding in the protected area of the marine park. For more details, mariners should consult the charted information concerning the limits as well as the summary of the regula-

tions shown in the Appendix; queries may be directed to: Park Staff, 182 de l'Église St., Tadoussac, Québec, G0T 2A0, tel.: 418-235-4703.

9.1 Seasonal Provisional Voluntary Measures. — From May through October inclusively, commercial vessels and cruise ships should reduce their speed to a maximum of 10 knots through the water and maintain a proper lookout when passing through the area extending from Les Escoumins pilot station to the vicinity of Haut-fond Prince lighthouse to reduce the risk of collision with whales in their feeding grounds. It is recommended that vessels proceed north of Île Rouge to minimize the impact of noise on pods of belugas that are in the area south of the island.

 $\mathbb{1}$ 

10 **Anchorage** areas are situated in the following locations:

- north of Rochers du Saguenay (48°08'N, 69°36'W, chart 1320);
- ENE off Baie du Moulin à Baude (48°10′N, 69°37′W, chart 1320);
- east of Baie-Sainte-Catherine wharf (48°07′N, 69°43′W, chart 1320);
- east of Île du Chafaud aux Basques (48°02'N, 69°44'W, chart 1320);
- SW of Cap à l'Aigle (47°39'N, 70°07'W, chart 1234);
- Anse de la Grosse Roche (47°28'N, 70°16'W, charts 1233 and 1234);
- Mouillage de la Prairie (47°25'N, 70°25'W, chart 1233).

Ice.—Ice formation usually begins in this section of the estuary about mid-December and disappears completely in late April. Essentially one can regard the ice as being controlled by tidal streams and river currents whereas the ice in the Gulf of St. Lawrence is dominated by wind and residual water currents. At the mouth of the Saguenay River, the mixing of waters with the vertical motion imparted by the tidal surge and the broader configuration of the channel, all combine to produce an ice free zone (polynya) which may extend 27 to 36 miles east in mild weather. In spring, the extension of the polynya results in a rapid west to east clearing of the region.

During the winter, the lighted **buoys** are removed and some of these are replaced by spar buoys. Consult the *broadcast* and/or *written Notices to Shipping* for the list of buoys and the dates on which they are replaced.

13 Among shoal waters and behind the islands, fast ice can develop for several hundred metres offshore. When mild weather accompanies spring tides, vast areas of this ice, covered with snow, can break away and form what is locally known as "tidal icefoot". The icefoot may drift into the channel and become a hazard to navigation; vessels should

keep as clear of this hazard as is possible. In general, the best ice conditions are found with ebb tides and/or with SW winds which cause the floes to move seaward. Flood tides and NE winds, on the other hand, restrict the motion and congestion can quickly develop, particularly in Passage de l'Île aux Coudres.

A Canadian Coast Guard seasonal Search and Rescue unit serves the St. Lawrence River and the Fjord du Saguenay. Requests for assistance can be addressed at any time to the Marine Rescue Sub-Center (MRSC Québec) through VHF channel 16 (156.8 MHz) or on the frequency 2182 kHz via MCTS Centre, or by telephone 1-800-463-4393. When an emergency or distress situation occurs and the request for assistance cannot be transmitted through VHF channel 16 or the frequency 2182, it is possible for owners of certain cellular telephone models to dial \*16 which will put them directly in contact with the nearest MCTS Centre. It should be noted that it is not possible for the Canadian Coast Guard to trace the origin of calls for those using their cellular telephone and that some areas do not have cellular coverage.

14.1 In the St. Lawrence estuary the **salinity transition** (where salt water meets fresh water) occurs in the area upstream of latitude 47°13'N to downstream of longitude 70°52'W.

#### Cap de Bon-Désir to Cap de la Tête au Chien

Chart 1320

is 3.5 miles above Anse aux Basques. Bon Désir light (1755), situated on the cape, is shown from a white tower with a red upper part. The Cap-de-Bon-Désir Interpretation and Observation Centre is one of the land bases of the Saguenay—St. Lawrence Marine Park used for watching marine mammals. Small craft operators are requested not to navigate closer than one mile off Cap de Bon-Désir so not to disturb the observation of cetaceans.

Marine mammals. — From May to October of each year, there is a large concentration of cetaceans in the area, especially off the area of Grandes-Bergeronnes and Tadoussac. In this area, within the limits of the Saguenay—St. Lawrence Marine Park, all mariners must comply with the Marine activities in the Saguenay—St. Lawrence Marine Park Regulations, and follow the applicable guidelines. These regulations are a means to oversee the marine activities, one of which is recreational navigation, to ensure effective protection of the whales. For more information on these regulations, contact the Saguenay—St. Lawrence Marine Park at 418-235-4703.

Unexploded bombs. — Mariners are advised that in 1949 an unknown quantity of ammunition was dumped in the St. Lawrence River near Grandes-Bergeronnes, in approximately 275 m of water. Even though the ammunitions have been submerged for a number of years, they present a potential hazard to anyone attempting to handle or recover them. If netted or trawled, the local police, Coast Guard, or





military authorities should be contacted immediately. Removal and disposal by qualified Canadian Forces personnel will be arranged. For more details, consult the *Annual Edition of Notices to Mariners*.

Baie des Grandes Bergeronnes lies 4.5 miles SW of Cap de Bon-Désir; the bay dries except for a shallow, narrow stream. The village of **Grandes-Bergeronnes**, with a population of 640, is at the NE extremity of the bay. There is a conspicuous church spire.

A buoyed (private) channel leads to a public wharf which is situated at Pointe à John, the east entrance point to the bay. The wharf, with a length of 110 m, dries on its SE side at low water; there is a launching ramp. Silting has been reported in the channel especially in the bend, therefore lesser depths may be encountered.

20 A marina (Club nautique de Bergeronnes) is in the basin NW of the wharf at Pointe à John; there are floating docks. For further information on facilities, consult the Appendix.

Baie des Petites Bergeronnes lies close SW of Baie des Grandes Bergeronnes. Pointe Sauvage, which has a conspicuous white boulder that can be seen in good weather, is the east entrance point to the bay.

Pointe à la Carriole, situated 2.5 miles SW of Pointe Sauvage, shows up well on the radar screen.

Bancs de l'Île Rouge form an extensive shoal area lying in the middle of the St. Lawrence River. This obstruction divides the river into two channels, namely Chenal du Nord and Chenal du Sud.

24 **Île Rouge**, with an elevation of 5.2 m, is the summit of Bancs de l'Île Rouge. The island, low and sandy, has a lighthouse and several buildings.

25 Île Rouge **light** (1770), situated near the center of the island (48°04'N, 69°33'W), is shown from a grey tower with a red upper part.

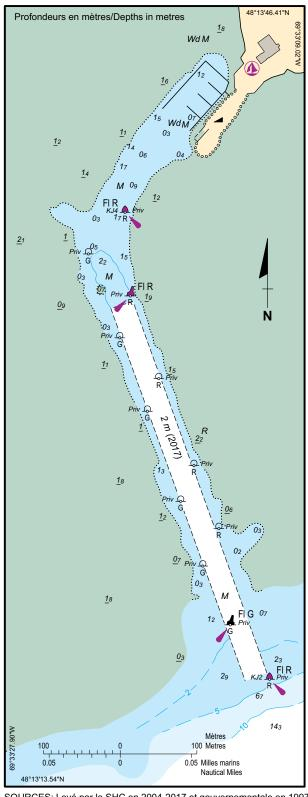
26 There is a MCTS **calling-in-point** abeam of Île Rouge.

In the following text, high and low water refer to the tide at Pointe-au-Père. The first of the **flood** turns SE off Grandes-Bergeronnes; it turns southward, below Bancs de l'Île Rouge, in the period between 3 and 2 hours before high water. From 2 hours before high water until nearly 1 hour after high water, the flood changes direction to south and SW passing through the channels on both sides of Bancs de l'Île Rouge. The flood sets towards Bancs de l'Île Rouge throughout this whole period, which is strongest 1 hour before high water; it sets southward with an average rate of 1.5 knots. At mean tides the flood reaches 3.5 knots in Chenal du Nord between Île Rouge and Battures aux Alouettes.

28 Off Île Rouge in Chenal du Nord, the flow turns to **ebb** between 1 and 2 hours after high water. At first, the set is to the north through the passage then chan-

#### **GRANDES-BERGERONNES**

Échelle 1:5 000 Scale



SOURCES: Levé par le SHC en 2004-2017 et gouvernementale en 1997. SOURCES: Surveyed by CHS in 2004-2017 and governmental in 1997.

ges direction toward Bancs de l'Île Rouge from low water to 2 hours after. The ebb through the passage west of Île Rouge reaches 5 knots with mean tides, and 6 to 8 knots with large tides. Five miles north of the 10 m contour off Bancs de l'Île Rouge, the ebb sets in a northerly direction until it is deviated to the NE by the Saguenay ebb approximately 2 hours before low water. Later, with the increasing flood effect up the river from the north, the direction of the flow veers gradually, from east to south, between 3 hours after low water and 1 hour before high water with a rate for mean tides diminishing from 2 to 1 knot during this period.

Where the **ebb** waters of the Saguenay River meet the streams of the St. Lawrence River, **tide rips** and **eddies**, dangerous to small craft, are set up and cause great turbulence in bad weather, especially over the foul ground north and NE of Île Rouge. With strong NE winds the seas become very rough in this area.

Chart 1203

There are plateaus and high sandy cliffs projecting over **Baie du Moulin à Baude** (48°09'N, 69°40'W), which are conspicuous from seaward. **Rivière du Moulin à Baude** cascades into the bay.

An anchorage area ENE off Baie du Moulin à Baude has depths of 9 m, sand mud bottom, with Pointe à la Carriole bearing 017°, distant 1.5 miles. Another anchorage area, with depths of 14.4 m, is available in the north part of a plateau named Rochers du Saguenay with the same point bearing 352°, distant 2.6 miles.

Rochers du Saguenay is an extensive rocky shoal with depths of 10.3 m.

Pointe aux Vaches, 1.2 miles SW from the mouth of Rivière du Moulin à Baude, is formed by high, grey, precipitous clay cliffs, with **Battures de la Pointe aux Vaches** at its base.

Pointe Rouge, a conspicuous projection of red granite, lies 0.9 mile west of Pointe aux Vaches. It is the NE entrance point to the Saguenay River and the east entrance point to Baie de Tadoussac.

Haut-fond Prince, with a least depth of 4.8 m, is the outermost obstruction in the approaches to the Saguenay River. Haut-fond Prince Pier **light** (1773), situated on the shoal (48°07′N, 69°37′W), is shown from a tower with red and white horizontal bands. A **fog signal**, situated on the pier light, is sounded sequentially from three fog horns; the horns point in directions of 045°, 180° and 288°.

35.1 A rocky **shoal** with depths of 17.9 m lies 0.8 mile NW of the Haut-fond Prince Pier Light.

36 Lateral buoys mark the approach to the Saguenay River.

The **tidal streams** at the mouth of the Saguenay River can reach 7 knots at the ebb of spring

tides. On changes of tidal streams, there are heavy tide rips and eddies over the bar at the mouth of the Fjord du Saguenay (48°07′N, 69°40′W).

When the **ebb flow** is in conjunction with an easterly gale at the mouth of the Saguenay River, a particularly **dangerous cross sea** is raised, which is dangerous for small craft. With strong NW winds, during the flood, the sea becomes very **choppy** with **breakers**.

Note. — The Fjord du Saguenay and River, from its mouth to Chicoutimi, is described in Chapter 4 of this booklet.

40 **Pointe Noire**, the south entrance point to the Saguenay River, 0.9 mile SW of Pointe Rouge, is steep-to. The **Pointe-Noire Interpretation and Observation Centre** is one of the land sites of the Saguenay—St. Lawrence Marine Park used to observe marine mammals. For the benefit of those observing from shore, small craft operators are requested to navigate more than 400 m off Pointe Noire to prevent the disturbance of cetaceans.

41 Pointe Noire **leading lights** (1779, 1780), in line bearing 273°, lead to the entrance channel of the Saguenay River. Each light is shown from a tower with a fluorescent-orange and black daymark, situated on the point (48°07′N, 69°43′W). The lights are visible only when in alignment. Another **light** (1779.1), only visible north of a line bearing 257°, is shown from the front range light (1779) structure.

42 The leading line will allow vessels to cross the Saguenay Fjord bar and its restricted access with depths of 20.7 m. Close north of the leading line there is a rocky ledge with depths of 12.2 m and south of the leading line there is 13.6 m of water over the rocky ledge.

flet aux Alouettes, 3 m in elevation, lies at the NE point of an extensive drying flat covered with sand and boulders known as Batture aux Alouettes; the islet is about 1.5 miles SE of Pointe Noire. On the north end of the islet, there is a conspicuous fluroescent-orange beacon equipped with a radar reflector.

Alouettes and Pointe Noire. The village of **Baie-Sainte-Catherine** (Saint-Firmin), with a population of 316, is on the shore of the bay. A church spire stands on top of the sandy cliffs 0.9 mile NW of Pointe aux Alouettes; another small church spire stands amongst trees about 0.4 mile to the SE.

Baie-Sainte-Catherine public wharf, managed by the Saguenay—St. Lawrence Marine Park, is situated 0.5 mile SSW of Pointe Noire. The wharf, 105 m in length with a 31 m long pierhead equipped with a movable ramp for pedestrians and floating pontoons, is used as a landing pier for tour boat activities only; all other sides of the wharf are prohibited for berthing except in an emergency. There is also a ferry terminal and a launching ramp.

#### **BAIE-SAINTE-CATHERINE** (2005)



46 A crib, linked to shore by a catwalk, is situated close west of the wharf and is used for landing helicopters. Baie Sainte-Catherine **light** (1781) is shown from the movable ramp structure situated on the outer end of the public wharf (48°07′N, 69°43′W). Between Pointe Noire and the public wharf, the shore is rocky and steep-to.

47 There is **anchorage** close to the public wharf, with depths of 33 m, protected from the strong tidal streams but exposed to easterly winds which can cause, at times, a considerable swell to set into the bay.

Pointe aux Alouettes, with an approximate elevation of 23 m, is a wooded, sandy cliff about 1.5 miles SSE of Pointe Noire.

Chart 1320

49 **Pointe au Bouleau** lies 1.7 miles SW of Pointe aux Alouettes. Between these two points, there are sandy clay cliffs, appearing grey, up to 30 m in elevation. Close above Pointe au Bouleau the shore becomes rocky.

fle du Chafaud aux Basques, situated 3.2 miles above Pointe au Bouleau, is a wooded islet which lies at the mouth of a drying small creek. A small bare islet, 6.7 m in elevation, lies 0.2 mile west of the island. A waterfall, in the hills close west of the creek, is very conspicuous after rainy weather. Cap du Basque is a mountainous headland and steep-to situated 1.3 miles south of Île du Chafaud aux Basques.

There is **anchorage** east of Île du Chafaud aux Basques with depths of 17 m, clay and stiff mud bottom. It is protected from the north by Batture aux Alouettes and from the west, by the mainland. There are berths for a number of vessels, but the best berth is with Île du Chafaud aux Basques bearing 259°, 1 mile distant.

The St. Lawrence River, between Île Verte and Cap aux Oies (47°29'N, 70°14'W), is divided into two navigable channels, **Chenal du Nord** and Chenal du Sud. Chenal du Nord is the main shipping channel. The channels are separated by a **bank** which runs for a distance of approximately 22 miles in a NNE-SSW direction, from **Battures de l'Île Blanche** to **Banc de l'Île aux Lièvres**. On this bank are Île Blanche, Île aux Lièvres, the adjacent Îles du Pot à l'Eau-de-Vie and **Récif de l'île aux Fraises** with the few islets which surround it.

fle Blanche (47°56′N, 69°40′W) is a low and sandy islet covered with high grass and situated in the middle of Battures de l'Île Blanche. Le Pilier de l'Île Blanche is a reef with a depth of 0.3 m, which lies about 2.8 miles NNE of the islet. This geographical area includes a national wildlife area and a migratory bird sanctuary (Environment Canada); access regulations apply to these protected areas.

54 There is a MCTS calling-in-point off Île Blanche.

In the following text, high and low water refer to the tide at Pointe-au-Père. Between Île Rouge and Île Blanche, the **flood stream** may reach 3 knots at mean tides; however, the surface current remains at ebb in the middle of Chenal du Nord, between Saint-Siméon and the western end of Île aux Lièvres; the flood stream is present more in depths. From 3 hours before high water to 1 hour after, the flood stream sets along the north shore. Then it increases with greater strength from Chenal du Sud, and the stream flows to the west through the whole breadth of the passage between Île Rouge and Île Blanche. In the period from 1 hour before and 1 hour after high water, the flood stream from Chenal du Sud skirts around Île Rouge and pushes against Batture aux Alouettes joining the flood stream from Chenal du Nord.

The stream turns to **ebb** west of Île Blanche from 2 to 3 hours after high water. Later, from 3 hours before until

2 hours after low water, there is a strong set toward Île Blanche and to the NE end of Battures de l'Île Blanche. For more details, consult the *Atlas of Tidal Currents* — *St. Lawrence Estuary*.

Baie des Rochers, 2.5 miles above Cap du Basque, is a drying flat of sand, mud and large boulders. A rocky pier extends from the SW shore of the bay; it has a launching ramp. Local knowledge is required to cross the bay. Cap du Nid aux Corbeaux, the NE entrance point of the bay, is a rocky cliff and steep-to. A wooded island about 50 m in elevation lies in the SW part of the bay.

#### Cap de la Tête au Chien to Cap aux Oies

Chart 1234

Sample 158 Cap de la Tête au Chien, 2.5 miles above Baie des Rochers, is a conspicuous and cliffy point. Between this point and the bay, the shore is mountainous with high cliffs. Cap de la Tête au Chien **light** (1834) is shown from a white tower on the cape (47°55′N, 69°48′W).

Quilles, a small cove situated 2 miles SW of Cap de la Tête au Chien. Temporary anchorage for small craft can be obtained off the mouth of the stream. Pointe aux Quilles, the SW entrance point to Port aux Quilles, is conspicuous and rises to an elevation of 210 m.

Saint-Siméon, a village with a population of 1,565, is close south of **Pointe à Xavier**  $(47^{\circ}51'N, 69^{\circ}52'W)$ . The village is on top of the hill and a conspicuous church spire rises to an elevation of 140 m.

At Saint-Siméon, there is a public **wharf** consisting of two piers. The north pier is L-shaped, 120 m long and 46 m wide at its outer face; its north face is rocky. The south pier, used for the ferry terminal, is 85 m long and is equipped with a ferry ramp located inside the roadstead; the outer berthing section is 70 m long. The mobile ramp is equipped with a radar reflector on top. The wharf has water and power outlets, telephone, and restaurants are located nearby.

Saint-Siméon **light** (1835) is shown from a tower on the outer end of the south pier of the public wharf.

63 A car and passenger **ferry** operates from mid-April to early in January between Saint-Siméon and Rivière-du-Loup; the usual track of the ferry is shown on the chart.

est width is about 0.8 mile. It rises gradually from both ends to a summit of 84 m in elevation. Île aux Lièvres **light** (1829) is on an islet on the SW end of the island (47°48′N, 69°46′W). The light has fluorescent-orange and white daymarks with a fluorescent-orange triangle in the centre on the NW and NE faces; the light is also equipped with a radar reflector.



65 Midway between the north shore and Île aux Lièvres, the **flood stream** surface current is negligible;

#### SAINT-SIMÉON (2005)



it is felt at greater depths. The flood stream is felt close to the north shore of the river and off Île aux Lièvres from 2 hours before until 1 hour after high water at Pointe-au-Père. During spring tides, the tidal streams set through **Passe de l'Île aux Lièvres** at a rate of 3 to 4 knots, with strong eddies, especially with the ebb stream.

66 Passe de l'Île aux Lièvres, with a depth of 3.7 m, is the **channel** separating Île aux Lièvres and Île aux Fraises. The channel is marked by a fairway light and bell **buoy** ILIEV (1830).

The hamlet of **Port-au-Persil** is 2.3 miles above Saint-Siméon wharf. There is a wharf encased in stone that is used as a breakwater and provides shelter for small craft. A launching ramp is located west of this wharf.

68 **Pointe des Rochers** is a high bold precipitous headland situated 2.1 miles south of Port-au-Persil. **Cap au Saumon light** (1836) is shown from a white tower with a red upper part, located on Pointe des Rochers (47°46′N, 69°54′W), and surrounded by several buildings.

Récif de l'Île aux Fraises lies about 4 miles east of Pointe des Rochers; the drying portion of this reef extends for nearly 2.7 miles in a NE-SW direction. There are two islets 1.2 to 1.8 m in elevation on the ridge of this reef. The largest islet, covered with trees and small bushes, is 0.4 mile long. This geographical area includes a national wildlife area and a migratory bird sanctuary (Environment Canada); access regulations apply to these protected areas.

The hamlet of **Port-au-Saumon**, 2 miles SW of Pointe des Rochers, is adjacent to a small sandy cove with large boulders. The entrance to the cove is marked by two islets, **Île Sabère** and **Île Camarine**, barely visible from offshore.

Gros cap à l'Aigle is a high, wooded cape 3.5 miles above Port-au-Saumon. A small ledge, covered at high water, extends 0.1 mile from the south side of the cape. This also marks the upstream limit of the Saguenay—St. Lawrence Marine Park; for more details, consult the beginning of this chapter and the Appendix.

72 Inshore, on the south side of Cap de la Tête au Chien, Cap au Saumon and Gros cap à l'Aigle, eddies occur in **ebb** periods. These eddies cause heavy tide rips at times, seldom extending more than 0.5 mile from the shore. The flood and ebb flows attain the following rates at mean tides 1 mile off these points: Cap de la Tête au Chien 1.5 and 3 knots; Gros cap à l'Aigle 1 and 2 knots. At Gros cap à l'Aigle the flood occurs 3 to 2 hours before high water at Pointe-au-Père and the ebb 3 to 2 hours before low water.

73 At certain stages of the tide, there are heavy tide rips and eddies which are dangerous for small craft. For more details, consult the *Atlas of Tidal Currents* — *St. Lawrence Estuary, from Cap de Bon-Désir to Trois-Rivières*.

Landmarks. — • A microwave tower, 456 m in elevation and marked by red lights, is 1.5 miles WNW of Gros cap à l'Aigle. • One mile inland, there is a church spire midway between Port-au-Saumon and Gros cap à l'Aigle at Saint-Fidèle-de-Mont-Murray. The municipality has a population of 1,014.

The village of **Cap-à-l'Aigle**, with a population of 775, is 5 miles above Gros cap à l'Aigle. The shore between these two points is composed of high wooded cliffs, bordered by flats of sand and large boulders, and uncovers at about half tide. A conspicuous white church with a spire is located in the village.

The **wharf** at Cap-à-l'Aigle is backed by a breakwater on its SE side. A service floating wharf is adjacent to the wharf, on its SE side. There is a **launching ramp** at the inner end of the wharf. **Cap à l'Aigle light** (1840) is shown from a tower on the outer end of the breakwater  $(47^{\circ}40'N, 70^{\circ}06'W)$ .

77 A marina (Port de refuge de Cap-à-l'Aigle) is located in a basin formed by a breakwater NNE of Cap-à-l'Aigle wharf; floating docks are inside the basin. For more information on facilities, consult the Appendix.

78 Cap-à-l'Aigle Marina breakwater private **light** (1839) is shown from a tower at the entrance of the basin. Cap-à-l'Aigle Marina Catwalk **light** (1839.5) is private and shown from a tower. The catwalk leads to the floating docks.

79 **La Malbaie** is a bay that lies between Cap à l'Aigle and a point situated approximately 3 miles SW. **Rivière Malbaie** empties into the bay which dries. The drying flat consists of mud, sand, gravel and scattered large boulders. A jetty, almost entirely rock filled, is situated on the west shore at the mouth of the river. An **overhead cable** and a **fixed road bridge**, with a clearance of 3.3 m, span the river close to its mouth.

80 A **submarine pipeline** crosses the bay 0.4 mile below the bridge. In addition, at 0.2 mile SE of Pointe à Gaz, the outer end of an **outfall pipe** has 4.4 m of water over it. Mariners are cautioned not to anchor in the vicinity of these obstructions.

The town of **La Malbaie—Pointe-au-Pic**, with a population of 5,009, occupies both sides of Rivière Malbaie. There are several hotels and facilities for tourists; the conspicuous Manoir Richelieu of the Fairmont hotel chain, and its casino, are on the cliffs above Pointe au Pic.

82 **Landmarks.** — • La Malbaie church, near the mouth of the river, has a conspicuous spire 50 m in elevation. • There is also a conspicuous cross, illuminated at night, on a hill near the north entrance point of the river.

#### PORT OF POINTE-AU-PIC (2005)



#### Port of Pointe-au-Pic

83 On the public **wharf** of the residential district of Pointe-au-Pic there is a warehouse. The SE face of the wharf has a berthing length of 125 m and a least depth alongside of 8.0 m; the wharf can accommodate vessels up to 168 m in length. Rail service, telephone, water and power outlets are available at the wharf. In 2005, the Port of Pointe-au-Pic handled 66,000 tonnes of cargo, primarily pulp and paper. Pointe-au-Pic **light** (1844) is shown from a tower on the NE part of the wharf (47°37′N, 70°08′W). Berthing is not allowed alongside the NE face of the wharf.

84 There is a small harbour NE of the public wharf. The harbour is protected to the NE by a floodlit breakwater-wharf that is linked to the inner end by a catwalk; the wharf has a berthing length of 35 m with a height of 2.7 m and depths alongside of 0.8 to 1.2 m. A light (private and seasonal) is situated on the SE end of the breakwater-wharf. These facilities are used by tour boats and pleasure craft with a length of 18 m or more. The facilities are managed by *Corporation régionale d'administration portuaire de Pointe-au-Pic*.

85 **Pilotage** is compulsory. Inbound vessels are boarded by pilots off Les Escoumins pilot station at Anse aux Basques (48°19′N, 69°25′W) for the passage to Pointe-au-Pic.

86 For departure from Pointe-au-Pic wharf, a first notice shall be given to the *MCTS* Centre 12 hours before the estimated time of departure (ETD) and a final notice confirming or correcting the ETD, at least 4 hours before the

ETD. The harbour pilots will dock any vessel with a minimum deadweight tonnage of 17,500 tonnes; however, any vessel can request the services of a harbour pilot. Communications should be made to the Pilot Dispatch Centre at the following telephone numbers: 1-800-361-0747 or 1-866-674-2752. For further information on pilotage, consult the *Annual Edition of Notices to Mariners*.

Anchorage with good holding ground can be obtained in 22 m of water, with La Malbaie—Pointe-au-Pic (La Malbaie) church bearing 289°, distant 1.5 miles. This anchorage is unaffected by the tidal streams and is well sheltered from the prevailing wind. There is also anchorage farther out in slightly deeper water, but here the tidal streams are much stronger. There is a temporary anchorage with depths of 21 m, with the outer end of the public wharf at Pointe-au-Pic bearing 283°, distant 0.4 mile, but the tidal streams here are very strong with occasional heavy tidal eddies. There is anchorage for small craft within the 20 m contour, with Pointe-au-Pic light bearing 349°, distant 0.2 mile.

88 **Haut-fond Morin**, with a least depth of 6.1 m, is rocky and lies 4.3 miles ESE of Pointe-au-Pic light. A port bifurcation light and bell buoy (1841) HFMOR is moored on the shoal. In reduced visibility great caution must be exercised when navigating in the vicinity.

The village of **Saint-Irénée**, with a population of 759, is 4.2 miles upstream of Pointe-au-Pic and has a conspicuous church spire. A rock-filled wharf extends 190 m offshore, approximately 0.5 mile upriver from the village.

Mont des Éboulements, 766 m in elevation — the highest mountain along this part of the river — is situated 3.5 miles NW of Cap aux Oies. It is surrounded by smaller conical-shaped hills.

Cap aux Oies is a bold wooded bluff 4.7 miles above Saint-Irénée. Cap aux Oies light (1849) seasonal — is shown from a tower on the cape (47°29'N, 70°14'W).

92 Banc des Anglais, with a least depth of 10.4 m, lies in the middle of the St. Lawrence River off Cap aux Oies. In calm weather, the bank and shoal water north of it afford good anchorage.

In the following text, high and low water refer to the tide at Pointe-au-Père. From Gros cap à l'Aigle to Cap aux Oies, the **flood stream** sets in the channel during the period from 1 hour before high water until 2 hours after. Above Haut-Fond Morin it sets toward Saint-Irénée bight; in the same sector, there is also an area where flood streams are almost non-existent. The flood stream is more predominant close along the north shore than offshore. The rate is about 2 knots with mean tides. With large tides the set is westerly and not as pronounced. At about 2 miles off Cap aux Oies, the flood stream is divided and sets toward Passage de l'Île aux Coudres and Traverse du Milieu.

The ebb stream, at its strength around the time of low water at Pointe-au-Père and with mean tides, flows from off Cap aux Oies, parallel to Banc des Anglais directly toward the south end of Banc de l'île aux Lièvres. Approximately 4 miles above Banc de l'Île aux Lièvres the stream branches with a portion entering Chenal du Sud. With mean tides the ebb stream has a rate of 2 to 3 knots below, and 3 to 4 knots above Haut-fond Morin; with large tides the rate between Cap aux Oies and Haut-fond Morin increases to 5.5 knots, and it is strongest from low water to 1 hour after.

Off Cap aux Oies, the streams turn approximately 3 hours after and 2 hours before high water. Flood stream rate with mean tides is 1.5 knots and it is strongest from high water to 1 hour after. The ebb stream rate reaches 5 knots at low water, from a point 1.5 miles SE of Cap aux Oies. There are violent tide rips at times in the vicinity of Cap aux Oies which are dangerous for small craft.

#### Cap aux Oies to Sault-au-Cochon

Chart 1233

Above Cap aux Oies, the St. Lawrence River is divided into three channels by shoals and islands. Traverse du Milieu lies between Haut-fond du Centre and Île aux Coudres, with a depth of only 1.8 m in its SW portion. In general, this channel is shallow and difficult for navigation, therefore it is not further described in this publication.

Chenal du Sud is described in Chapter 3 of this booklet.

Through Passage de l'Île aux Coudres, Chenal du 98 Nord runs along the north shore of the river to Cap Brûlé. This is the main shipping channel for vessels proceeding up and down the river; it is considered to be the best and easiest for navigation. Toward the end of December, when Chenal du Sud becomes unnavigable, Chenal du Nord often remains ice free.

aux Oies.

There is a MCTS calling-in-point off Cap

100 In the following text, high and low water refer to the tide at Pointe-au-Père. The tidal stream turns to **flood** in Passage de l'Île aux Coudres approximately 2 hours before high water. There is an hour of variation in the time of the slack low water within the limits of the passage. The turn to ebb occurs more sharply from 3 hours to 2 h 40 min before low water. In the summer season, with mean tides, flood and ebb streams attain a rate of 3.5 and 6 knots respectively. A maximum ebb rate of 7 knots may be encountered and ebb rates are stronger during the spring due to the high flow in the river.

**Speed restrictions**. — During the boating 101 season, downbound vessels must reduce their speed off L'Isle-aux-Coudres marina (47°25'N, 70°24'W) in order to avoid damages to the marina facilities and to moored boats; see the Annual Edition of Notices to Mariners, page A12-1.

The ebb stream sweeps strongly around Baie Saint-Paul and creates strong tide rips which are dangerous for small craft. Furthermore, mariners are cautioned that in the greater part of the ebb period there is a northerly flow over the whole breadth of the channel opposite Cap à Labranche continuing toward the north shore in the general direction of Cap aux Corbeaux and the leading lights just below it.

103 Cap Martin is a conspicuous sharp projecting cliff 3 miles above Cap aux Oies.

£ Between Cap aux Oies and Cap Martin, there is anchorage in approximately 13 m of water, sheltered from northerly winds.

The municipality of Les Éboulements, with a popu-105 lation of 1,023, is close above Cap Martin; it has a conspicuous church with a spire 331 m in elevation.

#### Île aux Coudres

**Île aux Coudres**, with an elevation of 100 m, is nearly 6 miles long with an average width of 2 miles. The NW shore of the island rises sheer from the water, forming cliffs 30 m high.

#### SAINT-JOSEPH-DE-LA RIVE (2005)



Pointe du Bout d'en Bas, at the NE end of Île aux Coudres, lies 5 miles SW of Cap aux Oies. The point slopes from a wooded mound 19 m in elevation which appears as an islet from a short distance at certain angles.

above Cap Martin, is a promontory in front of which there are sand cliffs. Saint-Joseph-de-la-Rive public wharf extends 280 m from Cap Saint-Joseph. Consult the chart for depth information. Fresh water is available. There are two ferry ramps, one is situated on the outer face, the second is on the west side. The car and passenger ferry plies between this wharf and Pointe des Roches wharf on Île aux Coudres. There is a marine terminal.

With NE winds, it is not recommended to tie up alongside the east face.

110 Cap Saint-Joseph **light** (1849.5) is shown from the ferry ramp structure on the SSE end of the public wharf  $(47^{\circ}27'N, 70^{\circ}22'W)$  and is equipped with a radar reflector.

Passage de l'Île aux Coudres running from the mainland to Île aux Coudres; some cables are abandoned. For more information, consult the chart for their positions. Mariners are cautioned not to anchor in the vicinity of these cables.

112 An **outfall pipe** extends 375 m SSE from the shore, close west of the public wharf at Saint-Joseph-de-la-Rive.

 $\searrow$ 

The municipality of L'Isle-aux-Coudres has a population of 1,114. There a

public **wharf** 3 miles west of Pointe du Bout d'en Bas. The above-mentioned **ferry** plies between this wharf and Saint-Joseph-de-la-Rive. The wharf has an outer face of 40 m with a least depth of 5.3 m along its NW and NE faces; the SW face has depths of 1.6 to 4.7 m alongside. Near the centre of the outer face there is a ferry ramp 5.5 m wide; another ferry ramp is near the inner end of the wharf on the east side. Berthing on the north and east sides of the wharf is limited to ferry boats only. There is a marine terminal.

114 Île-aux-Coudres **light** (1850) is shown from the ferry ramp superstructure at the NW end of the wharf  $(47^{\circ}25'N, 70^{\circ}24'W)$ .

SSW of the public wharf. There are floating wharves in the basin. The basin dries completely at low water. Depths to the approach of the basin may be less, owing to continuous **silting** over rock bottom. It is recommended to obtain depth confirmation from the local authorities before entering.

A shipyard (Industries Océan) is located approximately 200 m below the public wharf. The shipyard is equipped with a slipway which has a capacity of 5,000 t, a workshop with a lifting capacity of 600 t and mobile cranes. Construction of medium tonnage vessels is carried out as well as repairs for vessels up to 95 m in length. There is a 100 m long wharf at the shipyard with varying depths up to 5 m at its outer end. A private yellow light is on the wharf.

 $\left|\frac{\mathring{+}}{\downarrow}\right|$ 

Pointe de la Prairie is on the NW coast of Île aux Coudres, 1.2 miles above Pointe des Roches.

#### L'ISLE-AUX-COUDRES (2005)



Mouillage de la Prairie, with depths of 5.5 to 18 m, lies between these two points; it is sheltered from all winds. The clay bottom is good holding ground, and the tidal streams are moderate if a vessel is not anchored too far from the shore. The best berth is in 10 m of water near the middle of the anchorage.

119 Cap à Labranche is the west point of Île aux Coudres and rises to a steep bluff 55 m in elevation. Between this point and Pointe de la Prairie, La Grande Batture extends 0.6 mile offshore; numerous large boulders lie on the shoal and dry at low water.

Pointe de la Prairie **light** (1851) is shown from a red cylindrical structure with a white upper part, situated on the NW edge of La Grande Batture (47°25′N, 70°26′W).

121 **Cap aux Corbeaux** is a steep conspicuous rock cliff on the north shore 3.5 miles above Saint-Joseph-de-la-Rive.

Cap aux Corbeaux leading lights, in line bearing 024°, are on the north shore approximately 1 mile east of the cape (47°26′N, 70°26′W). It is the first of a series of range lights which marks Chenal du Nord up to Québec City. Each of these lights (1852, 1853) is shown from a tower with a fluorescent-orange daymark. Two additional lights (1852.1, 1853.1), one on each structure, are visible from eastward.

Baie Saint-Paul is between Cap aux Corbeaux and Cap de la Baie, 3.5 miles upriver, where two rivers empty into it. The bay is large and is composed of mud and sand banks with large boulders drying at low water. The wooded point,

which separates the mouths of the rivers, rises to a sand hill 9 m in elevation.

At the mouth of **Rivière du Gouffre**, on the SW shore, there is a rock filled wharf on all sides and forms a 165 m long jetty.

The town of **Baie-Saint-Paul**, with a population of 3,765, is situated 1.1 miles above the mouth of Rivière du Gouffre. Two church steeples, located on the NW shore of the bay, are visible from some sectors of the shipping channel.





126 A **marina** (Club nautique de Charlevoix) is located at the mouth of Rivière

du Gouffre, close NW of the jetty. There is a small boat basin which is only accessible at high water and is equipped with floating docks. For further information on facilities, consult the Appendix. The **wreck** of a schooner lies north of these floating docks.

Baie-Saint-Paul Marina **leading lights** (private), in line bearing 309°, are close to the floating docks and they lead into the bay towards the small boat basin. Each of these lights (1857.2, 1857.21) is shown from a tower with a fluorescent-orange daymark with a black vertical stripe; they are visible only when in alignment.

The SW point of Île aux Coudres is a narrow peninsula consisting of a wooded hummock, 12 m in elevation, which appears as an island from a short distance.

Anse de l'Église is a small inlet on the SSW coast of Île aux Coudres. On the east point of the inlet there is a jetty (formely *Quai de l'Anse*) – almost rock filled – with a ramp

at the end of it. A church with two spires, 36 m in elevation, stands on the shore of the inlet.

Coast. — The shore between Baie Saint-Paul and Petite-Rivière-Saint-François rises steeply to the summits of high wooded hills, some of which attain elevations of over 600 m. These hills are indented by numerous valleys. From a point 1.5 miles SW of Cap de la Baie for a distance of 5 miles upriver, there is a small strip of low land lying between the foot of the hills and the high water mark.

The municipality of **Petite-Rivière-Saint-François** (Saint-François-Xavier-de-la-Petite-Rivière), with a population of 811, is on the narrow small strip of land 5 miles upstream from Cap de la Baie; there is a conspicuous church with a spire. The **wharf** is rock filled on all sides and forms a jetty.

132 A marina (Marina de Petite-Rivière) is on the NW side of the jetty which has floating docks; there is a ramp. For further information of facilities, consult the Appendix.

refer to the tide at Pointe-au-Père. This section of the St. Lawrence River, from Cap de la Baie to Cap Brûlé, is free from cross currents except near the turn of the stream, where they are weak. The **ebb stream** starts at approximately the same time over the whole of this reach, about 2 hours before low water. The turn of the flood for this reach occurs approximately 2 to 1 hour before high water. With mean tides, flood rates vary from 3 to 4 knots in this stretch and up to 5.5 knots for ebb rates off Cap de la Baie.

Cap Maillard is 3 miles above Petite-Rivière-Saint-François and rises to a conical wooded hill, 240 m in elevation, approximately 0.3 mile inland; it is conspicuous from the NE and SW. The ski resort *Le Massif* is conspicuous with its ski trails that face the river. To the east of the ski area base, the Club Med hotel is visible.

### Sault-au-Cochon to Cap Brûlé

Chart 1317

Sault au Cochon is a place-name on the north shore 4 miles above Cap Maillard. Sault-au-Cochon **light** (1893), on the shore near **Cap d'Éboulis** (47°12′N, 70°38′W), is placed on a tower with three fluorescent-orange **daymarks** with a black stripe, and is equipped with a radar reflector. There is a MCTS **calling-in point** abeam of the Sault-au-Cochon light.

137 **Silting** has been reported in the main shipping channel between **Anse aux Bardeaux** (47°10′N, 70°40′W) and Saint-Jean (46°55′N, 70°53′W), therefore there may be less water than shown on the chart. For information on

the condition of the main shipping channel, mariners should regularly consult the website www.marinfo.gc.ca or contact a *MCTS* Centre through VHF.

through Chenal du Nord

buoys.

Least depths up to 0.9 m from the charted depths are reported outside the main shipping channel.

The area affected is downstream from latitude 47°05′N to the limits of *chart 1317*.

139 Cap Gribane is on the north shore 4 miles above Sault-au-Cochon. Récifs de Longue Pointe, 0.4 mile below Cap Gribane, is a rocky shoal with a least depth of 5.9 m which extends offshore in a southeasterly direction. The main shipping channel, SE of this ledge, is marked by

140 Cap Gribane **leading lights** (47°08′N, 70°41′W), in line bearing 024°, lead into Chenal du Nord to Cap Brûlé and are situated in the vicinity of the cape. Each of these lights (1895.2, 1895.3) is shown from a tower with a fluorescent-orange daymark with a black stripe; the lights are visible only when in alignment.

141 **Cap Rouge leading lights**, in line bearing 221°, lead into Chenal du Nord between Sault-au-Cochon and the entrance to the dredged area off Cap Gribane; these lights are situated in the vicinity of the cape (47°07′N, 70°42′W). Each of these lights (1895.6, 1895.7) is shown from a tower with a fluorescent-orange daymark with a black stripe.

142 **Cap Brûlé** is on the north shore 2.3 miles upriver from Cap Gribane. Cap Brûlé **light** (1902), situated on the cape (47°07′N, 70°43′W), is shown from a tower with fluorescent-orange daymarks on each of the seaward faces.

Brûlé, in line bearing 213½°, lead into the Chenal du Nord off Cap Maillard (see Chart 1233). The front light (1898) is shown from a white and red tower on a wide pillar and also has a fluorescent-orange daymark with a black stripe located on a shoal (47°06′N, 70°42′W). The rear light (1899) is located on a white tower with a red upper portion on a wide pillar and has a Racon (—•—) and a fluorescent-orange daymark with a black stripe. The lights are visible only when in alignment.

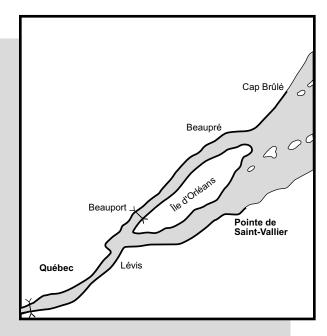
144 Pointe Argentenay **leading lights**, in line bearing 213½°, are situated at the NE end of Île d'Orléans (47°00′N, 70°48′W); these lights (1910.5, 1910.6) lead into Chenal du Nord between Anse aux Bardeaux and Cap Brûlé. Each light is shown from a tower and visible only when in alignment.

## Cap Brûlé to Québec

#### General

Charts 1317, 1316, 1315

- Limits. This chapter describes the St. Lawrence River, from Cap Brûlé to the upstream limit of the Port of Québec, passing through Chenal du Nord, Chenal des Grands Voiliers and Chenal de l'Île d'Orléans.
- 2 **Coast.** At Cap Tourmente, the high mountain range which runs along the north shore from the Saguenay River, curves inland; from there the land is low, with cultivated farmland and small communities.
- The south shore is low with cultivated farmland, bordered by low cliffs and drying flats composed of rocks or mud, with high grass extending offshore at low water. Both shores of Chenal de l'Île d'Orléans are low with large, grassy and marshy drying flats.
- Main shipping channel. The main channel, used by commercial shipping, passes between Île d'Orléans and the south shore. This channel is marked with leading lights and buoys and is dredged at certain locations. Least depth: 12.5 m. Least width: 305 m. Minimum clearance: 44 m if there are no icing conditions (overhead cables close off and above Pont Pierre-Laporte) or \*33 m under severe icing conditions.
- Least depths up to 0.9 m from the charted depths are reported outside the main shipping channel. The area affected is downstream from latitude 47°05′N to the limits of *Chart 1317*.
- 6 **Risk of collision.** Manoeuvrability of large commercial vessels is restricted. Additionally, the visibility in the wheelhouse of a large vessel is often limited. All small craft must keep out of the way of these vessels which have priority.
- 7 The following table lists the **calling-in-points** of the *Marine Communications and Traffic Services* (MCTS) in the St. Lawrence River. For more information mariners should consult the *Annual Edition of Notices to Mariners*. It should be noted that the local routine expression "Stay to the north", used in the St. Lawrence River communications, means to hug the "north shore" or the starboard limit for vessels navigating upbound. By agreement, an upbound vessel on the St. Lawrence River considers the "north shore"



**Table 2.1 Calling-in-Points** 

No.	Name	Distance (nautical miles)					
		Between	Upstream	Downstream			
		CIP.					
9	Sault-au-Cochon / Beaujeu		0	38			
10	Saint-Laurent-de- l'Île-d'Orléans	26	26	12			
11 * 1	* Sainte-Pétronille	5	31	N/A			
12	Québec	4	35	3			
13 *	Sillery	3	N/A	0			

<sup>\*</sup> Downbound vessels only.

to be on its starboard side while the "south shore" is considered to be on its port side.

Fide and tidal streams. — The flow, initially from variable directions, becomes directly up and down the main channel as it approaches Québec City. Due to the narrowing of the river within the Port of Québec, there is an increase in the tidal range and in the strength of the tidal streams. For more information, mariners should consult the Atlas of Tidal Currents — St. Lawrence Estuary, from Cap de Bon-Désir to Trois-Rivières and other charted information concerning tides and tidal streams.

8.1 The hourly surface currents forecasts for the Estuary and the St. Lawrence River are available on the St. Lawrence Global Observatory Web site at www.ogsl.ca (click on the Ocean Forecasts tab). You can obtain hourly details of the direction and speed of surface currents forecasted for the next 48 hours.

For information on water level, mariners should refer to the *Canadian Tide and Current Tables* and the hydrograph shown on the charts. In addition, a network of digital water level gauges is installed along the St. Lawrence River. This system, called *SINECO (Coastal and Ocean Water Level Information System)*, allows mariners to obtain instantaneous water levels at different sites as well as the prediction for the next few days. The most recent information on water levels can be obtained by contacting *MCTS* Centres by VHF, or by calling the automated information service at 1-877-775-0790 or by visiting our Web site *www.charts.gc.ca*.



10 **Anchorage** areas are situated in the following locations:

- Pointe Saint-Jean (46°55′N, 70°52′W, chart 1317);
- Pointe de Saint-Vallier (46°56′N, 70°50′W, chart 1317);
- Rivière Dauphine (46°58'N, 70°50'W, chart 1317);
- Rivière Maheu (46°53'N, 70°57'W, chart 1317);

Table 2.2 Summary of air obstructions for this booklet

Location	Туре	Position (centroid)	Overhead clearance (on nautical charts)		Datum	Datum Relative to C.D.
			Bridge / Bare cable	Cable with ice		
Main Shipping Channel		(see Chapter 2)				
Beaumont - Upstream	Cable	46°50.6'N; 71°03.3'W	50 m	35 m	H.H.W.L.T.	6.1 m
Pont de Québec	Bridge	46°44.8'N; 71°17.3'W	47 m	_	H.H.W.L.T.	6.1 m
Pont de Québec - Upstream	Cable	46°44.7'N; 71°17.4'W	48 m	33 m	H.H.W.L.T.	6.1 m
Pont Pierre-Laporte	Bridge	46°44.8'N; 71°17.5'W	49 m	_	H.H.W.L.T.	6.1 m
Pont Pierre-Laporte - Upstream	Cable	46°44.7'N; 71°17.7'W	44 m <sup>(1)</sup>	33 m	H.H.W.L.T.	6.1 m
Chenal de l'Île d'Orléans		(See Chapter 2)				
Pont de l'Île d'Orléans	Bridge	46°52.8'N; 71°07.9'W	32 m	_	H.H.W.L.T.	6.1 m
L'Ange-Gardien	Cable	46°53.9'N; 71°06.2'W	32 m	16 m	H.H.W.L.T.	6.1 m
Fjord du Saguenay		(See Chapter 4)				
Cap de la Boule	Cable	48°08.7'N; 69°48.8'W	89 m	78 m	H.H.W.L.T.	5.4 m
Cap Sainte-Marguerite	Cable	48°14.0'N; 69°56.2'W	47 m	43 m	H.H.W.L.T.	6.7 m
Anse de Tabatière	Cable	48°16.8'N; 70°12.1'W	62 m	50 m	H.H.W.L.T.	6.7 m
Pont Sainte-Anne (Chicoutimi)	Bridge	48°26.0'N; 71°04.1'W	3.1 m	_	H.H.W.L.T.	6.1 m

<sup>(1)</sup> Bare cable at Pont Pierre-Laporte — Upstream (in zero wind condition):

The minimum safety clearance of 44 m is at 250 m north of the centre of the usual main shipping channel.

At 60 m north of the centre of the usual main shipping channel, the safety clearance is 50 m.

At 30 m north of the centre of the usual main shipping channel, the safety clearance is 53 m.

At the centre of the usual main shipping channel, the safety clearance is 56 m.

At 30 m south of the centre of the usual main shipping channel, the safety clearance is 59 m.

At 60 m south of the centre of the usual main shipping channel, the safety clearance is 62 m.

<sup>\* \*</sup> Upbound vessels only.

- off Trou Saint-Patrice (46°51′N, 71°03′W, chart 1317);
- anchorage berths within the Port of Québec *(chart 1316)*.
- 11 Ice. The ice formation pattern is similar to that of the lower river (see paragraph on "Ice" in Chapter 1). It is important to note that ice jams may develop in the spring especially in the vicinity of Pont Pierre-Laporte where the river is much narrower (due to the bottleneck effect off Québec City). These ice jams are generally cleared by Coast Guard icebreakers.

During the winter, the lighted **buoys** are removed and some of these are replaced by spar buoys. Consult the *broadcast* and/or *written Notices to Shipping* for the list of buoys and the dates on which they are replaced.

13 Mariners are cautioned that **ice floes** and ice jams develop in the approaches to Québec City, especially in the vicinity of the bridges, above the harbour. The ice may immobilize vessels and may carry them onto the shoals or into the bridge abutments.

13.1 Ice conditions from the east end of Île d'Orléans to immediately upstream Pont de Québec can be treacherous as they **obstruct sea water intakes**. A combination of currents, depths, fresh water and tides may generate **frazil ice** in depths of up to 10 m. These frazil ice conditions can be encountered at several locations along the St. Lawrence River, but particularly in this area. This phenomenom seldom occurs in other parts of the world.

## Cap Brûlé to Sainte-Pétronille via the main shipping channel

Chart 1317

Main shipping channel. — From a position abeam 14 of Cap Brûlé (47°07′N, 70°43′W), the main shipping channel heads in a 204° direction for 3 miles to the Traverse du Nord. This channel, east of Île d'Orléans, has a least width of 305 m and is marked with leading lights and buoys. The channel is maintained to a depth of 12.5 m through periodic dredging. The channel between Cap Brûlé and Saint-Jean-de-l'Île-d'Orléans (46°55'N, 70°53'W) is subject to continuous silting; therefore, there may be less water than shown on the chart. For information on the condition of the main shipping channel, mariners should regularly consult the website www.marinfo.gc.ca or contact a MCTS Centre through VHF. Under the St. Lawrence Waterway MCTS Centres, mariners must comply with the Under-keel Clearance Rules. For more details, consult *Under-keel Clearance* described in the Appendix of this booklet.

17 A **submerged crib** containing metal rods, with 9.7 m of water over it, lies 0.8 mile SSW of Cap Brûlé light. The structure, used for a corrosion study, is anchored by four corner anchors each with 46 m of chain. Divers may be in the vicinity at irregular intervals; mariners will be informed in advance through the *broadcasts* and/or *written Notices to Shipping* of the diving operations.

18 Banc du Cap Brûlé Upstream **leading lights** are shown from the same pillars as the Banc du Cap Brûlé Downstream leading lights; these lights, bearing 033½°, lead into Traverse du Nord channel. The front light (1900) is shown from a white building with a fluorescent-orange daymark and black stripe (47°05′N, 70°43′W); it is equipped with a **Racon** (—•—). The rear light (1901) is shown from a white tower with a fluorescent-orange daymark. These lights are visible only when in alignment.

19 Saint-Michel **leading lights**, in line bearing 213°, lead through Traverse du Nord in conjunction with the Banc du Cap Brûlé Upstream leading lights. Each of these lights (1918, 1919) is shown from a tower with a fluorescent-orange daymark and black stripe, close west of Saint-Michel wharf (46°53'N, 70°55'W).

Cap Tourmente, 1.7 miles SW of Cap Brûlé, marks the SW end of the mountain chain that rises steeply from the river. Its summit is a densely wooded hill, 563 m in elevation, 0.7 mile NW of the cape. This geographical area is a national wildlife area (Environment Canada); access regulations apply to the protected area.

21 From Banc du Cap Brûlé to Battures de la Traverse, the **tidal streams** are influenced by the flow in and out of Chenal de l'Île d'Orléans. The cross currents are therefore moderate in the vicinity of Cap Brûlé and weak opposite Battures de la Traverse. Mid-flood and ebb rates with mean tides are about 2 knots at Battures de la Traverse and 3 knots opposite Banc du Cap Brûlé. The streams turn about 20 to 40 minutes before high and low water at Québec City.

Pointe Argentenay, 4.5 miles SW of Cap Tourmente, forms the NE end of Île d'Orléans which divides the St. Lawrence River into two channels. The island is 17.5 miles long with an average width of 3.5 miles. It is generally well cultivated on the slopes and in the valleys between the hills; the hills reach an elevation of 150 m about 3 miles from the SW end. The south coast consists of wooded hills with low escarpment, bordered with rocky banks. On the north coast, the hills are at some distance from the river, the intermediate land being flat and cultivated; the shore is fringed by a mud flat on which a coarse grass grows, indented by numerous creeks.

23 The municipality of **Saint-François-de-l'Île-d'Orléans**, with a population of 515, is 1.5 miles SSW of Pointe Argentenay. There is a public **wharf** 175 m long; berthage is prohibited (2014) until further

#### SAINT-FRANÇOIS-DE-L'ÎLE-D'ORLÉANS (2005)



notice. The downstream side of the wharf is fringed with large boulders for most of its length; the upstream side of the wharf dries almost completely. Saint-François **light** (1913) is shown from a tower on the outer end of the wharf ( $47^{\circ}00'N$ ,  $70^{\circ}49'W$ ).

24 Île au Ruau and Île Madame, east of Saint-François-de-l'Île-d'Orléans, separate Traverse du Nord and Chenal du Sud (described in chapter 3); these islands, low and wooded, are bordered by large drying reefs covered with sand and mud. At each end of these islands, there are orange beacons with radar reflectors.

25 **Tides and tidal streams**. — Off Saint-François-de-l'Île-d'Orléans, the tide rises 5.2 and 6.5 m at mean tides and spring tides, respectively. This point may be considered as the true head of the St. Lawrence estuary. The **tidal streams** curve into Traverse du Nord close along Île d'Orléans side, then the flow is directly up and down the main channel starting at Pointe Saint-Jean.

The mid-flood and ebb rates for mean tides off Pointe Saint-Jean are about 2 knots and the turn to **flood** occurs generally 20 to 60 minutes after low water, while the turn to **ebb** occurs from high water to 1 hour after, in reference to Québec City. In this area, when the wind blows against the current it generates **large waves** of up to 4 m, depending on the prevailing conditions. This phenomenon may be hazardous for small craft.

River approximately 2.2 miles SW of Saint-François-de-l'Île-d'Orléans; a small lagoon at its mouth affords shelter

for small craft. There is good **anchorage** off the mouth of Rivière Dauphine in less than 10 m of water, mud bottom. In addition, there are two **anchorages** for ocean vessels available 0.9 mile SSE of Pointe Saint-Jean and 1.7 miles WNW of Pointe de Saint-Vallier.

28 The municipality of Saint-Jean-de-l'Île-d'Orléans, with a population of 869, is 3.5 miles above Rivière Dauphine; there is a church spire. Close above the municipality, there is a former wharf, rock filled on all faces, except on its SW face which dries. The SW face of the wharf forms a 126 m long jetty. Saint-Jean d'Orléans light (1923) is shown from a tower situated on the outer end of the jetty (46°55′N, 70°54′W). The light has fluorescent-orange daymarks on three sides with a black stripe and is equipped with a Racon (——•).

From the upstream end of Traverse du Nord, the main shipping channel, **Chenal des Grands Voiliers**, follows the natural channel of the river to the Port of Québec limit, 12.5 miles upstream.

Cap au Diable leading lights, in line bearing  $233\frac{1}{2}^{\circ}$ , lead into Chenal des Grands Voiliers. These lights (1925.2, 1925.3) are west of the cape (46°50'N, 71°02'W) and each is shown from a tower with a fluorescent-orange daymark and black stripe. The lights are visible only when in alignment.

31 The municipality of **Saint-Michel-de-Bellechasse**, with a population of 1,662, is on the south shore of the river, approximately 2.5 miles SSW of Saint-Jean-de-l'Île-d'Orléans; there is a church spire. A **marina** (Marina

#### SAINT-LAURENT-DE-L'ÎLE-D'ORLÉANS (2005)



Anse Saint-Michel), protected by two breakwaters, is located opposite the church. For further information on facilities, consult the Appendix.

32 An approach channel, 20 m wide, and with a depth of 1.3 m (2017) in mid-channel, is marked by piles topped with **day beacons** and **leading lights** that are privately maintained. A **ramp** is adjacent to the small craft basin which has depths of 0.4 to 2.1 m. An **outfall pipe** extends from the shore near the marina. To obtain the most recent information on depths, pleasure craft operators must contact the clubhouse.

32.1 There is a spoil ground approximately 0.4 mile NE of the Saint-Michel-de-Bellechasse marina.

flow into the St. Lawrence 1.5 and 2.7 miles SW of Saint-Jean d'Orléans light. These rivers run through deep ravines and afford shelter to small craft that may lie aground in the entrance at low water. There are three good **anchorages**, *RM1*, *RM2* and *RM3*, off the entrance to Rivière Maheu, in 10.4 to 12.3 m of water. An **overhead cable**, with a clearance of 8.6 m, spans the mouth of Rivière Lafleur.

Pointe de la Martinière **leading lights**, in line bearing 252°, are in the vicinity of the point (46°50′N, 71°07′W). Each of these lights (1925.6, 1925.7) is shown from a tower; the lights are visible only when in alignment.

The municipality of **Saint-Laurent-de-l'Île-d'Orléans**, with a population of 1,612, is on the south shore of Île d'Orléans, 6 miles SW of Saint-Jean-de-l'Île-d'Orléans; a church with spire lies close to the shore.

36 A marina (Club Nautique Île Bacchus) opposite the church is protected from upstream by a breakwater and from downstream by a public wharf. For further information on facilities, consult the Appendix.

A mobile ramp, supported on cribs, extends the wharf 30 m in a SSE direction. Catwalks connect the cribs to the wharf. These structures and a floating wharf — which serves as a boom — that is on the upstream side of the cribs are strictly reserved for ferries' and authorized boatmen. Saint-Laurent-de-l'Île-d'Orléans light (1924) is shown from the mobile ramp (46°51′N, 71°00′W). The whole downstream side of the wharf is rock filled. A strong current is reported near the end of the structures which may hamper the approach. Mariners should proceed with caution in this area.

38 **Speed restrictions**. — During the boating season, all vessels must reduce their speed off the marina in order to prevent damage to the facilities and to boats tied up at the marina; see the *Annual Edition of Notices to Mariners*, page A12-1.

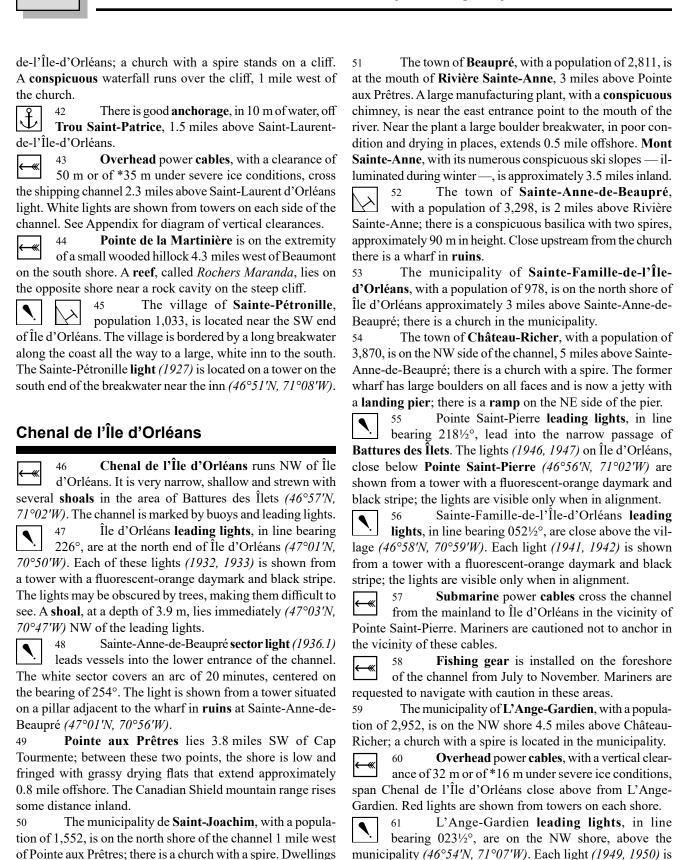
39 A floating breakwater, on the west side of the wharf, provides protection but restricts the entrance to the marina; the breakwater is marked by two private **lights**.

40 There is a MCTS **calling-in-point** abeam of Saint-Laurent-de-l'Île-d'Orléans.

The village of **Beaumont**, with a population of 2,025, is on the south shore of the river opposite Saint-Laurent-

are practically continuous along the shore from here to Québec

City.



shown from a tower with a fluorescent-orange daymark and

black stripe; the lights are visible only when in alignment.

- The municipality of **Boischatel**, with a population of 4,069, is 2 miles SW of L'Ange-Gardien. A church with a spire is near the shore. **Rivière Montmorency** empties into the channel 2.7 miles above L'Ange-Gardien. **Chute Montmorency**, 76 m high, is conspicuous.
- A suspension **bridge**, Pont de l'Île-d'Orléans, spans Chenal de l'Île d'Orléans approximately 1 mile above Boischatel. The distance between the two main piers is 323 m, with a vertical clearance of 32 m; the channel is 183 m wide.

64 **Submarine cables** cross the channel approximately 1 mile above Pont de l'Île-d'Orléans. A prohibited anchorage area is indicated on the chart.

The city of **Beauport**, with a population of 72,259, is between Rivière Montmorency and Québec City. A large church, with two **conspicuous** square spires, stands 2.7 miles WSW of Pont de l'Île-d'Orléans; another large church with two **conspicuous** spires, stands 3.5 miles WSW of the same bridge.

#### Port of Québec

Chart 1316

- The operations of the **Port of Québec** are primarily in the vicinity of the mouth of Rivière Saint-Charles but extend to a broader section of the St. Lawrence River. Therefore, the downstream port limit in Chenal de l'Île d'Orléans is the SW end of Île d'Orléans, while in Chenal des Grands Voiliers, the limit is a line drawn between Pointe Saint-Jean and Pointe Saint-Michel. The upstream port limit is in Cap-Rouge, 2 miles above Pont Pierre-Laporte.
- 67 **Ice** starts to form around mid-December and disappears around the end of March. The port is open year round, but it is recommended that vessels navigating to Québec City during that period be ice strengthened.
- Québec City, capital of the province of Quebec with a population of 175,039, is on the north shore at the junction of the St. Lawrence River and Rivière Saint-Charles. Communauté urbaine de Québec (CUQ), with a population of 511,805, comprises 13 municipalities situated on the north shore of Québec City metropolitan area between Beauport and Saint-Augustin-de-Desmaures.
- Québec City consists of Upper and Lower Town. Upper Town is located on the ridge overlooking the St. Lawrence River and the Port of Québec. The Citadelle, 103 m in elevation, is a fortification occupying the highest part of the town. An imposing hotel, *Fairmont Le Château Frontenac* overshadows the ferry wharf in the Upper Town. Lower Town, as its name implies, is built on the low land to the north of Upper Town; there are numerous manufacturing plants, warehouses and commercial centres. The Québec City

area is a service centre and an industrial heartland (pulp and paper, lumber), as well as an agricultural region (farming and livestock production).

In 2005, the Port of Québec handled 22.7 M tonnes of cargo, mainly grains, liquid bulk, dry bulk and general cargo. There is a petroleum refinery in the Port. It is also a port of call for numerous cruise ships.

Pilotage is compulsory. Pilots board inbound vessels at Les Escoumins pilot station (Anse aux Basques; 48°19′N, 69°25′W) for the passage to Québec City. Vessels bound for destinations farther west exchange pilots at Québec City. The harbour pilots will dock any vessel of 65 m or more in length arriving from the downstream limit of the Port of Québec. They will also handle all ship movements in the port. The following types of departing downbound vessels are required to have a harbour pilot onboard: tankers from berths 86 or 87 with a 40,000 tonnes dwt or greater or any vessel requesting a pilot. The distance, via the main shipping channel, from the pilot station at Les Escoumins to Québec city is 120 miles.

72 The master of a ship that is to depart from the Port of Québec must give a first notice of departure 12 hours before the estimated time of departure (ETD) to a MCTS Centre and a final notice confirming or correcting the ETD at least 6 hours before the ETD. The master of a ship that is to make a movage within Port of Québec must give notice of movage 3 hours prior to movage. For further information concerning pilotage, mariners should consult the Annual Edition of the Notices to Mariners.

73 The pilot dispatch office is located at 555 Boul. René-Lévesque Ouest, Room 1501, Montréal, QC, H2Z 1B1; telephone: 514-496-2155 or 2156 or 2157, or 1-800-361-0747 or 1-866-674-2752.

- Arrival information. Québec City is a customs port of entry but not a quarantine station. For details on the *Quarantine Regulations* consult booklet *ATL 100 General Information*. In accordance with the *International Health Regulations*, Deratting Certificates and Deratting Exemption Certificates can be issued by the customs officer. The fumigation of vessels is however within the jurisdiction of the Department of Agriculture and Agri-Food.
- 75 **Regulations**. Under the *Canada Marine Act*, vessels manoeuvring or otherwise underway in the Port of Québec, and also while at a berth or at anchor, are subject to the *Port Authorities Operations Regulations*. Mariners may obtain a copy of the regulations from the *Québec Port Authority*.
- Any vessel manoeuvring or otherwise underway in the port shall at all times be under the orders of the *Marine Communications and Traffic Services (MCTS)*. *Québec Port Authority* has full authority over vessels in the port and may order vessels to move, to use tugs, to berth or anchor in loca-

tions which it designates. Vessels must inform *Québec Port Authority* in advance of their intention to berth in the port.

- Regulations require that no vessel shall move in the port at a speed that may endanger life or property.
- 58 Specific guidelines govern the use of tug services, including manoeuvres for docking and departing in restricted visibility or in adverse weather conditions. Other regulations refer to mooring procedures in the Port of Québec during winter.
- Vessels are regulated with respect to cargo-handling operations including the usage of equipment and lighting in these operations. Also included are instructions for reporting in the event of accidents, cargo or gear lost overboard and safety requirements.
- 80 Specific vessel regulations are to be observed for carriage and handling of explosives and dangerous goods, as well as fire prevention.
- Any vessel about to leave any berth, wharf or pier shall, before leaving, sound one long blast on its whistle or siren. Any vessel going astern from any wharf, basin or dock shall sound on its whistle or siren three short blasts in succession. A vessel shall sound on its whistle or siren two long blasts, immediately before entering or leaving the outer Bassin Louise, or Estuaire de la Rivière Saint-Charles; if towing, the vessel shall sound two long blasts followed immediately by one short blast.
- No vessel shall engage in calibration or compass adjustment except with permission and in the area designated by the harbour master.

Rescue station provides services in the St. Lawrence River. Requests for assistance can be addressed, at any time, to the *Marine Rescue Sub-Centre (MRSC Québec)* in Québec City through VHF Channel 16 (156.8 MHz) or on the frequency 2182 kHz via MCTS Centre, or by telephone 1-800-463-4393. When an emergency or distress situation occurs and the request for assistance cannot be transmitted through VHF channel 16 or the frequency 2182, it is possible for owners of certain cellular telephone models to dial \*16 which will put them directly in contact with the nearest MCTS Centre. It should be noted that it is not possible for the Canadian Coast Guard to trace the origin of calls for those using their cellular telephone and that some areas do not have cellular coverage.

The main shipping channel in the port is wide, deep and marked with lights and buoys.

Anchoring within the port limits is prohibited without the permission of the harbour master, and then only at the assigned location. Permission to anchor is to be obtained from the MCTS Centres. Anchorage berths "A", "B" and "C" are on the east side of the river between Quais de la Reine and Anse au Foulon

Terminal; anchorage berth "D" is in the northern part of the port near the entrance to Chenal de l'Île d'Orléans. These berths are shown on the chart.

A prohibited anchorage area is north of anchorage berth "A". Submarine cables cross the river in this prohibited area and a submerged crib is located in the middle of the channel off Estuaire de la Rivière Saint-Charles (46°50′N, 71°11′W). There is another prohibited anchorage area abeam of Anse au Foulon Terminal. These prohibited anchorage areas are shown on the chart.

Tides and tidal streams. — At Québec City, the rise of the tide is more rapid than the fall, as in all estuaries. Low water maintains a fairly constant level throughout the year, whereas the height of high water varies more between springs and neaps. As a general rule, the water rises higher with NE winds, and falls lower with SW winds. The level at Québec City is also affected noticeably by the height of the water in the river, which is highest in the spring around April, and falls gradually to attain its lowest level during winter.

The duration of the low water slack is approximately 35 minutes at Anse au Foulon, during which the flow does not exceed 0.5 knot in either direction. The beginning of the **flood stream** comes up the north side of the main channel, reaching the lower end of the berthing area of Anse au Foulon, approximately 1 h 20 min after low water. Before the turn of the tide occurs in the river, there are reverse streams along the wharves; these are generated from a recirculation effect caused by the shape of the shoreline. The flood stream runs an average time of 5 hours and comes to full strength approximately 1 hour before high water. For mean tides, the rate of the flood flow along the edge of the channel is 2.5 knots which holds roughly until 1 hour before high water slack. Toward the end of the flood in midstream an eddy forms in the middle of Anse au Foulon, and above the wharves the flow turns downwards inshore.

89 From 1 hour before until 1 hour after high water, there are reverse **streams** within the berthing area, the stream setting in mid-channel and turning inward by the upper end of the wharves to join the downward stream along the shoreline.

90 The duration of the high water slack in the channel is approximately 35 minutes. At Anse au Foulon, above the wharves, there are reverse **streams** approximately 1 hour after high water. The ebb stream runs an average time of 7 h 30 min and reaches full strength 3 hours to 3 h 30 min after high water. The rate is about the same as for the flood stream, 2.5 knots and may reach 3 knots with spring tides. For further details concerning tidal streams, consult the *Atlas of Tidal Currents*—St. Lawrence Estuary, from Cap de Bon-Désir to Trois-Rivières.

91 There is a MCTS **calling-in-point**, for upbound vessels only, abeam of the western end of Île d'Orléans.

The town of **Lévis**, with a population of 119,000, is on the south shore of the river.

A **shipyard** (*Industries Davie*) is located at Lévis (Lauzon residential district) (46°50′N, 71°10′W), approximately 1.5 miles SW of the west end of Île d'Orléans. The services offered by the shipyard are detailed in the next section of this chapter, *Harbour Services and Facilities*.

93.1 A **launch ramp** is available at Pointe de Lévy, approximately 0.5 miles upstream of the shipyard.

94 A water intake pipeline extends 475 m from the shore in Anse aux Sauvages. The crib at the end of the pipeline has 2.3 m of water over it. Fishing gear is installed on the foreshore of the channel from July to November. Mariners are requested to navigate with caution in these areas.

A conspicuous MCTS Centre white radar **tower**, elevation of 55 m, stands on Pointe de Lévy and is marked with red aerial obstruction **lights**.

pordered by wharves on which there are several port facilities such as *Sailor's Home*. On the north shore of **Estuaire de la rivière Saint-Charles**, there are several tanks and a plant with its two chimneys (*Papeterie Stadacona*). Several grain silos are located between Bassin Louise and Rivière Saint-Charles. Recreational nautical facilities for small boating are located at a park close downstream of the mouth of Rivière Saint-Charles, on the sandy point that extends from the wharves.

97 A marina (Marina Port of Québec) is located in the inner Bassin Louise. Floating docks and a ramp are located in the basin where the water is regulated to maintain a constant level; for further information on facilities, consult the Appendix. For information concerning the water level in the inner basin, mariners should contact the lock master on VHF channel 71 or through port authorities; telephone: 418-648-7254. West of the Bassin Louise lock, the chart datum is 1.5 m above the Geodetic Datum.

A **lock**, length 55.8 m, width 14 m, with a sill depth of 1.91 m, connects the outer basin to the inner basin. Requests for the opening of the lock can be made daily between 0700 hours and 2300 hours, on VHF channel 71. The lock is operational from the first week of May to the last week of October or beyond these dates on request and at the expense of the mariner; telephone: 418-648-2234. A division of the Canada's Naval Reserve is located in the area.

99 North Limit Anchorage **light** (1958) is on the SE corner of a building located on **Quai de la Reine** (46°49′N, 71°12′W). The regional base of the Canadian Coast Guard is located in this area.

Québec City and Lévis; the usual track of the ferries is shown on the chart. There is also a seasonal **ferry service** between Montréal, Québec City, Matane and Cap-aux-Meules.



There is a MCTS **calling-in-point** abeam of Quai de la Reine.



102 A marina (Parc Nautique Lévy), protected by breakwaters, is on the south shore of the river,

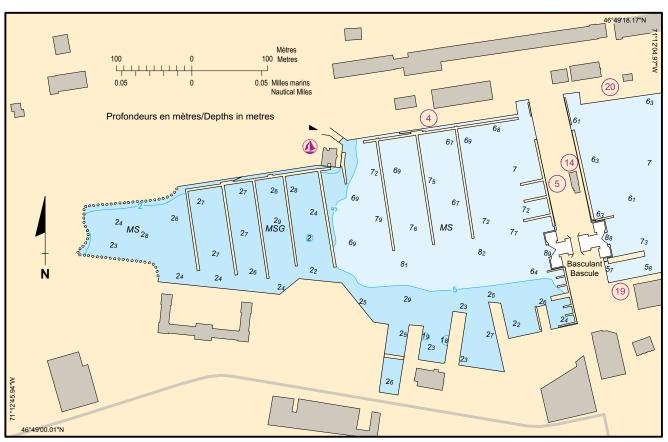
#### **INDUSTRIES DAVIE SHIPYARD** (2005)



#### WHARVES AT THE ENTRANCE TO RIVIÈRE SAINT-CHARLES (2005)



#### BASSIN LOUISE Échelle 1:5 000 Scale



SOURCES: Levé par le SHC en 1988 et autre que gouvernementale de 2017 à 2020 SOURCES: Surveyed by CHS in 1988 and non gouvernmental from 2017 to 2020

#### **BASSIN LOUISE** (2005)



WHARVES NO. 21 AND 22 (2005)



1.3 miles above the ferry wharf. There are floating docks and a **ramp** in the small craft basin. For further information on facilities, consult the Appendix.

obstructed by a **pontoon** used for boom installation in case of an oil spill. The pontoon is attached to the outer end of the south breakwater with a **submerged cable**;

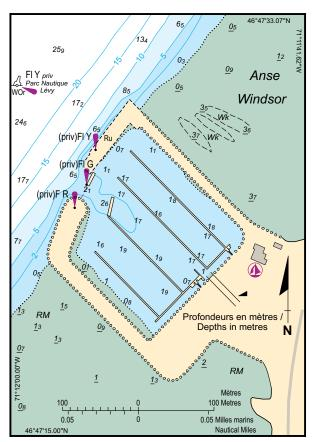
vessels should not drag their anchor in the entrance. Private **lights** (seasonal) mark the entrance of the marina.

Anse au Foulon, a slight indentation of the coast bordered by steep cliffs, is on the north shore of the river between Cap Diamant and Pointe à Puiseaux, 1.2 miles SW of Cap Diamant. There are two dolphins in Bassin Brown; one of the dolphin is linked to the shore by a catwalk. There are drying wharf ruins lying close south.

#### WHARVES NO. 93 TO 98 (2005)



LÉVIS Échelle 1:5 000 Scale



SOURCES: Levé par le SHC en 1988-2019 et non-gouvernementale en 2006 SOURCES: Surveyed by CHS in 1988-2019 and non-governmental in 2006

A large **shoal**, with a depth of 8.1 m, is situated close to berths 104 and 105. There is a ramp above berth 108.

105 A marina (Yacht Club de Québec) is located in Anse au Foulon, 0.7 mile below Pointe à Puiseaux. Floating docks and a ramp are located in a basin that is protected by breakwaters; there are mooring buoys NE of the basin. For further information on facilities consult the Appendix.

106 Yacht Club de Québec **lights** (1960.3, 1960.6) — seasonal —, are each shown from a tower on the outer end of the two breakwaters (46°47′N, 71°14′W).

107 Yacht Club de Québec **leading lights** — seasonal —, in line bearing 299°, lead into the inner basin of the marina. Each light (1960.4, 1960.5), located west of the basin (46°47′N, 71°14′W), is shown from an onshore tower with a fluorescent-orange daymark and black stripe. The lights are visible only when in alignment.

108 Pointe à Puiseaux **light** (1962) is shown from a tower situated on the point (46°46′N, 71°15′W). There is a rock-filled jetty immediately downstream of the light.

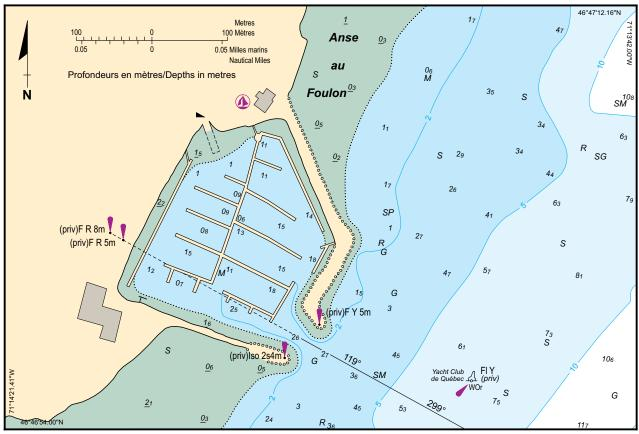
There is a MCTS **calling-in-point**, for down-bound vessels only, abeam of Pointe à Puiseaux.

On the SE shore and adjacent to a church with spire standing on top of the cliffs, there is the Valero Energy Refinery **Petroleum Terminal**. The T-shaped terminal extends 600 m from the shore; it is made out of big round cribs linked by catwalks supporting the pipelines that lead to the refinery. There are cargos handling structures, including a crane, on one of the cribs.

#### **ANSE AU FOULON WHARVES (2005)**



SILLERY Échelle 1:5 000 Scale



#### **VALERO ENERGY REFINERY PETROLEUM TERMINAL** (2005)



with yellow **daymarks** mark the limit of the dredged area 12.4 m alongside Berth 86. Two other orange daymarks with red lights (12698, 12699) still exist, but there is no longer a dredged area at this location.

111 A 470 m long **submarine pipeline**, just downstream of the petroleum terminal, extends offshore to a crib which has 9.7 m of water over it. Mariners must use extreme caution when navigating in the vicinity.

Juvénat Notre-Dame-du-Saint-Laurent is a conspicuous building standing on Pointe Atkinson at the mouth of **Rivière Etchemin**, 1.6 miles above the Valero Energy Petroleum Terminal. The residential district of **Saint-Romuald** is on the south side of Rivière Etchemin; there is a church with a spire.

Sillery, with a population of 13,082, is on the NW shore of the St. Lawrence River; there is a church with a spire 0.5 mile north of Pointe à Puiseaux.

The former wharf situated on the NW shore of the St. Lawrence River, 1.5 miles above Pointe à Puiseaux (46°46′N, 71°15′W), is partly encased with stone and forms a pier on which stands an observation tower.

St. Lawrence River from the south shore, 2.2 miles above Pointe à Puiseaux. **Overhead** power **cables**, with a vertical clearance of 18 m, cross Rivière Chaudière near its mouth.

117 A **marina** (Marina de la Chaudière) is situated near the mouth of Rivière Chaudière. There is a

service wharf with a **ramp** on the east shore of the mouth of the river while there are **mooring buoys** and long detached **floating docks** moored in the basin, opposite the marina. For further information on facilities consult the Appendix.

When the tide is at its full strength, violent **currents** have been reported in the entrance of the basin of the marina.

119 **Bridges.**—Two bridges span the St. Lawrence River close above the mouth of Rivière Chaudière; at this point the St. Lawrence narrows to a width of 0.4 mile. **Pont de Québec**, an illuminated road and rail combined cantilever bridge, has a distance between the piers of 549 m, with a vertical clearance of 47 m. Remains of metallic structures that collapsed during the construction of the bridge are lying entangled on the seafloor. **Pont Pierre-Laporte**, close upstream of Pont de Québec, has a distance between the piers of 665 m, and a vertical clearance of 49 m.

120 At any given time, when ice is present in the St. Lawrence River, vessels are prohibited from meeting or passing under Pont de Québec. Should vessels meet, the vessel with the current has priority.

Pont de Québec, close to the centre line of the central span. Two white lights and two racons ((—) and (—•••)), established under each end of the central span, mark the north and south limits of the channel; the two lights are 231 m apart. In the middle of the central span, for a width of 175 m, the vertical clearance is 47 m. Two red lights, 396 m apart, are

# PONT PIERRE-LAPORTE AND PONT DE QUÉBEC (2005)



placed under the middle section of the cantilever arms, where the vertical clearance is 27 m.

side of Pont Pierre-Laporte to mark the centre of the channel. There are **white lights**, established on each side of the bridge, 113 m north and 117 m south of the green lights, to mark the channel limits where the vertical clearance is 49 m. There are **red lights** shown on each side of the bridge, 175 m north and 193 m south of the green lights; the vertical clearance under the red lights is 48 m.

is called **Le Sault** because of the strength of the currents. With an **ebb tidal stream**, the flow at times reaches 5.5 knots; with a **flood tidal stream**, the rate is nearly 5 knots. **Tidal eddies** are formed 0.7 mile below the bridges at the beginning of the flood tidal stream, and close above the bridges at the beginning of the ebb tidal stream. There is also

a launching ramp at the head of the basin, on the eastern side of Rivière du Sud.

124 **Overhead** power **cables**, with a vertical clearance of 48 m or \*33 m under severe ice conditions, span the St. Lawrence River between the two bridges. Other power cables, close above Pont Pierre-Laporte, have a vertical clearance of 44 m or of \*35 m under severe ice conditions.

The town of **Sainte-Foy**, with a population of 74,328, is on the north shore near the two bridges.

Obstructions. — • A wreck, with a depth of 15.5 m, lies 0.2 mile downstream of Pont de Québec. • Ruins of former bridge structures which fell during construction lie on the river bed, just downstream of the bridge. The structure represents (or constitutes) an obstruction, with depths of 23.3 m and 45 m. • A water intake lies 1.3 miles upstream of Pont Pierre-Laporte.

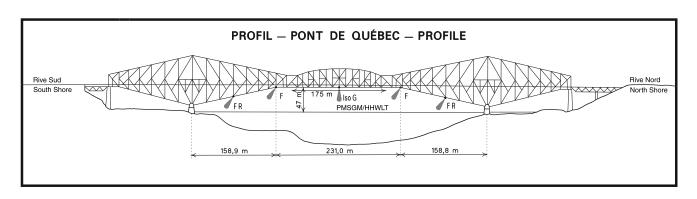


Table 2.3 Port of Québec: Québec Port Authority Wharves and Facilities

Berth	Length	Depth †	Elevation ††	Remarks
	m	m	m	
Battures de Beaupo	ort			
50	296	12	1.9	Liquid and Dry Bulk Cargo; Open Space: 16,000 m <sup>2</sup>
51	236	12.5	1.9	Liquid and Dry Bulk Cargo; Open Space: 34,000 m <sup>2</sup>
52	261	13.5	1.9	Liquid and Dry Bulk Cargo; Open Space: 39,000 m <sup>2</sup> ; Four Gantry Cranes
53	325	15	1.9	Liquid and Dry Bulk Cargo; Open Space: 47,000 m²; Four Gantry Cranes
Estuaire de la rivièr	re Saint-Charles			
24	168	_	-	Wharf in ruins: berthage prohibited.
27	293	12.0	1.6	Ro-Ro Ramp; Open Space: 9,300 m <sup>2</sup> ; Shed: 11,220 m <sup>2</sup> and Silo.
28	277	12.0	1.7	Grain loading (5,000 t/h); Ships berth starboard side to; Ro-Ro Ramp.
29	305	10.5	1.7	General Cargo; Shed: 10,350 m <sup>2</sup> .
30	224	*8.1 to 10.3	1.7	General Cargo; Open Space: 13,570 m <sup>2</sup>
31	224	*6.5	1.7	General Cargo; Open Space: 10,220 m <sup>2</sup>
St. Lawrence River				• • •
18	241	11.0	2.0	Grain unloading (1,800 t/h)
21	206	11.7	1.8	Cruise Ships
22	325	10.7	1.8	Cruise Ships
25	223	*9.0	1.3	General Cargo; Shed: 4,570 m <sup>2</sup> .
26	241	11.0	1.6	General Cargo; Shed: 7,290 m².
Bassin Louise				
4	240	*6.5	1.3	Marina and Cruise Ships
5	180	*7.5	1.7	Marina and Cruise Ships
14	178	*7.1	1.7	Tourism and Wintering
17	210	*7.8	1.7	Minor Repairs and Wintering
19	192	*5.5	1.9	Sightseeing Excursions. Cruise Ships.
20	342	*6.9	1.7	Minor Repairs and Wintering; Open Space: 8,000 m <sup>2</sup>
Anse au Foulon				
101	198	11.3	1.8	General Cargo; Open Space: 8,800 m²; Shed: 13,840 m²
102	160	11.3	1.8	General Cargo; Open Space: 4,000 m <sup>2</sup>
103	185	12.0	1.9	General Cargo; Open Space: 9,900 m²; Berth with a protrusion
104	211	11.3	1.9	General Cargo; Shed: 5,690 m <sup>2</sup>
105	195	11.3	1.8	General Cargo; Open Space: 17,140 m <sup>2</sup>
106	195	11.3	1.8	General Cargo; Open Space: 14,600 m <sup>2</sup>
107	173	10.3	1.7	General Cargo; Open Space: 11,550 m <sup>2</sup>
108	180	10.3	1.6	General Cargo.

<sup>†</sup>Depth below chart datum

\*Depth not maintained by dredging

127 **Berthing**. — The following tables provide detailed information on the *Québec Port Authority* berths, their adjacent sheds and private berths.

128 **Cargo handling facilities.** — The grain elevators north of Bassin Louise can store up to 224,000 tonnes of wheat. Berth 18 has two marine towers that unload wheat at a rate of 2,000 tonnes per hour. Berth 28 has galleries for loading grain and it operates at a rate of 5,000 tonnes of wheat per hour. Berths 52 and 53 are equipped with cranes that unload ore at an average rate of 1,800 tonnes per hour. The Port of Québec is also equipped with terminals for self-unloading vessels and a Ro-Ro ramp at Berth 27.

129 Mariners should use extreme caution when they are manoeuvering their vessel near the wharves where the **cranes** are located. In fact, any part of a vessel

extending outward toward the wharf can run into the cranes. In addition, certain parts of cranes overhang the dock wall. Therefore, the available vertical clearance is restricted under these structures and mariners must be watchful of the equipment and structures overhanging their vessel such as derrick cranes and antennae.

- Supplies of fuel, water and provisions. In the Port of Québec, fresh water is available at all berths; electric power is available at certain berths. All types of provisions as well as deck and engine stores are available.
- A wide variety of fuel, diesel and lubricating oils are also available. Deliveries of liquid fuels can be made by tanker truck upon prior arrangement with the oil companies and the harbour master.

<sup>††</sup>Elevation above Higher High Water, Large Tide

Table 2.4 Port of Québec: Private Berths

Berth	Wharf Length	Depth †	Elevation ††	Remarks
	m	m	m	
Industries Davie (Lé	ėvis)			
70	152	*7.1	1.3	Entrance to Champlain Dry Dock, east side. There is less water at the entrance of the Dry Dock.
71	122	*7.1	1.3	Entrance to Champlain Dry Dock, west side
72	107	*3.7	1.3	Outfitting Wharf
73	164	*7.8	1.3	Outfitting Wharf
74	141	*0.5 to 4.8	1.3	Outfitting Wharf
75	169	*6.0	1.3	
76	183	*4.9 to 6.0	1.3	Outfitting Wharf
77	170	*5.0	1.3	Entrance to Lorne Dry Dock, east side
78	95	*5.0	1.3	Entrance to Lorne Dry Dock, west side. There is less water at the entrance of the Dry Dock.
79	81	_	1.3	Outfitting Wharf. For depth information, consult the chart.
Société des travers	iers du Québec			<u> </u>
82	96	4.9	1.0	Lévis (Ferry Wharf)
92	140	*4.5	1.0	Québec (Ferry Wharf)
Valero Energy Petro	oleum Terminal			
86	295	12.5	3.4	Tankers up to 20,000 DWT
87	335	16.4	3.4	Tankers up to 180,000 DWT
Canadian Coast Gu	ard			
93	134	*9.0	0.8	Canadian Coast Guard
94	106	*10.0	1.0	Canadian Coast Guard
95	99	*9.0	0.9	Canadian Coast Guard
96	89	*9.2	0.8	Canadian Coast Guard
97	117	*9.1	0.8	Canadian Coast Guard
98	113	*9.3	0.8	Canadian Coast Guard
Town of Lévis				
81	220	*9.1	1.8	Open Space: 14,000 m <sup>2</sup>
Québec City				
91	91	*3.5	0.8	Excursion Boats; Open Space: 2,000 m <sup>2</sup>

†Depth below chart datum

\*Depth not maintained by dredging

- 132 **Environmental emergencies**. When a marine oil spill occurs, mariners will immediately inform the Canadian Coast Guard via the *MCTS* centre through VHF Channel 12 or 16.
- 133 The Eastern Canada Response Corporation (ECRC) is a private company, certified by the Canadian Coast Guard, which can provide marine oil spill response services. It has equipment located at various strategic locations along the St. Lawrence River, including the Port of Québec. The company can be reached by telephone at 418-692-8989.
- 134 **Port services.** *Industries Davie* shipyard located at Lévis (Lauzon) has five shipbuilding berths which are also available for repairs of all kinds. Champlain dry dock is 350.5 m long, with an entrance gate 36.6 m wide; it can be divided into two sections. The depth over the sill is 6.6 m at chart datum. Lorne dry dock is 190.2 m long, with an entrance

width of 18.7 m, and a depth over the sill of 7.8 m at high water

- The companies *OCEAN Remorquage Québec*, located in Québec City, can provide all kinds of ship repairs and overhauls.
- The service of various types and capacities of **cranes** can be provided.
- The necessity for use of **tugs** for ship handling in the harbour is dependent upon the size of the vessel, the location of the berth, the state of the tide, the expected tidal stream and the weather conditions. *OCEAN Remorquage Québec* operates a fleet of five to six 4,000 HP to 8,000 HP tugs.
- The **service** of linesmen **to tend mooring lines** for docking, departing, or for any vessel movement, is performed by a group of local boatmen. A minimum of three hours notice is required for this service and should be requested through

<sup>††</sup>Elevation above Higher High Water, Large Tide

# St. Lawrence River — Île Verte to Québec and Fjord du Saguenay

the ship's local agent. This service is compulsory for ocean-going vessels.

- Ships' gangways or accommodation ladders may be used in Québec City. However, **gangways** are available at all berths, and vessels requiring them should inform their agent well in advance of arrival.
- 140 **Communications**. There is a broad railway system, owned by Canadian Pacific Railway and CN, which connects to railways in the Port of Québec. Trucking firms link the port to many regions in Canada and the United States.
- 141 Coastal shipping serves various parts of the Gulf of St. Lawrence, the Saguenay River and ports on the Atlantic Coast. From April to December, the St. Lawrence Seaway connects the Port of Québec to ports on the Great Lakes.
- International Airport Jean-Lesage, at Ancienne-Lorette, links Québec City with most major cities as well as remote locations.

Note. — The St. Lawrence River, above Québec

City, is described in booklet ATL 112 - Cap-Rouge to

Montréal and Richelieu River.

# Île Verte to Pointe de Saint-Vallier through Chenal du Sud

# General

Charts 1320, 1234, 1233, 1317

- Limits. This chapter describes the St. Lawrence River, from Île Verte to Pointe de Saint-Vallier passing through Chenal du Sud.
- 2 Coast. In this area the south shore of the St. Lawrence River is generally low and flat. Low hills and mountains are visible in the background, while the intermediate lands are cultivated and inhabited in places. The shore is a succession of coves and points, bordered with mud and clay banks strewn with boulders, sometimes extending a good distance offshore.
- 3 From Île Verte, the St. Lawrence River is strewn with islands and islets owned by various private organizations. Several islands are also protected by migratory bird sanctuaries or national wildlife areas. There are facilities for the conservation of wildlife and cultural resources however, access to these islands and recreational activities are restricted. Mariners wishing to visit must obtain information from the responsible organizations.
- Secondary shipping route. Chenal du Sud is not recommended for commercial shipping. Up to Pointe de Saint-Vallier the channel is shallow and strewn with islets and **shoals**. The channel is marked by buoys and at Traverse de Saint-Roch (47°23′N, 70°15′W) has a least width of 0.25 mile between the 10 m contour lines. Navigation in the vicinity of Traverse de Saint-Roch is difficult and local knowledge is required.
- Least depths of up to 0.9 m from the charted depths are reported outside the main shipping channel. The area affected is downstream from latitude 47°05′N to the limits of *Chart 1317*.

6 For upbound and downbound vessels, the following tables list the **calling-in-points** of the *Marine Communications and Traffic Services (MCTS)* in the St. Lawrence River. For more information mariners should consult the *Annual Edition of Notices to Mariners*. It should be noted that the local routine expression "Stay to the north", used in the St. Lawrence River communications, means to hug the "north shore" or the starboard limit for vessels navigating upbound. By agreement, an upbound vessel on the St. Lawrence River considers the "north shore" to be on its

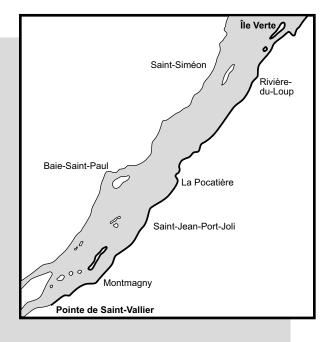


Table 3.1 Calling-in-Points, upbound vessels on the Chenal du Sud

	une circum u		
No.	Name	Distance (na	autical miles)
		Between CIP.	Cumulative
5A	Les Escoumins	_	0
6 *	Haut-fond Prince	19	19
7	Île Blanche	9	28
8	Cap-aux-Oies / Saint-Roch	40	68
9	Sault-au-Cochon / Beaujeu	21	89
10	Saint-Laurent-de- l'Île-d'Orléans	27	116

SE of Haut-fond Prince.

Table 3.2 Calling-in-Points, downbound vessels on the Chenal du Sud

No.	Name	Distance (na	utical miles)
		Between CIP.	Cumulative
10	Saint-Laurent-de- l'Île-d'Orléans		0
9	Sault-au-Cochon / Beaujeu	27	27
8	Cap-aux-Oies / Saint-Roch	21	48
7	Île Blanche	40	88
6 *	Haut-fond Prince	9	97
5B	Les Escoumins	13	111

<sup>\*</sup> SE of Haut-fond Prince.

starboard side while the "south shore" is considered to be on its port side.

Tidal streams. — The streams are

similar to those in Chenal du Nord for eddies and tide rips encountered in some areas; consult the paragraph on tidal streams under "General" in Chapter 1. In Traverse de Saint-Roch the tidal streams attain their greatest strength on abb rate up to 8 knots at apring tidas. For

est strength, an **ebb** rate up to 8 knots, at spring tides. For more information mariners should consult the *Atlas of Tidal Currents* — *St. Lawrence Estuary, from Cap de Bon-Désir to Trois-Rivières* and other charted information concerning currents and tidal streams. There are also Current Tables for Traverse de Saint Boch available in the Canadian Tida and

Traverse de Saint-Roch available in the *Canadian Tide and Current Tables, Volume 3*.

7.1 The hourly surface currents forecasts for the Estuary

7.1 The hourly surface currents forecasts for the Estuary and the St. Lawrence River are available on the *St. Lawrence Global Observatory* Web site at <a href="https://www.ogsl.ca">www.ogsl.ca</a> (click on the *Ocean Forecasts* tab). You can obtain hourly details of the direction and speed of surface currents forecasted for the next 48 hours.

- For information on water levels, mariners should refer to the *Canadian Tide and Current Tables* and the hydrograph shown on the charts. In addition, a network of digital water level gauges is installed along the St. Lawrence River. This system, called *SINECO* (*Coastal and Ocean Water Level Information System*), allows mariners to obtain instantaneous water levels at different sites as well as the prediction for the next few days. The most recent information on water levels can be obtained by contacting *MCTS* Centres by VHF, or by calling the automated information service at 1-877-775-0790 or by visiting our Web site *www.charts.gc.ca*.
- Saguenay—St. Lawrence Marine Park. The Saguenay—St. Lawrence Marine Park is committed to the protection and development of marine resources and covers the northern half of the estuary. It stretches from Les Escoumins wharf to Gros Cap à l'Aigle. Activities within the park, as well as the utilization of the facilities, are governed by regulations. Additionally, mariners must always abide the maximum speed limit of 25 knots when proceeding in the protected area of the marine park. For more details mariners should consult the charted information concerning the limits as well as the summary of the regulations shown in the Appendix; queries may be directed to: Park Staff, 182 de l'Église St., Tadoussac, Québec, G0T 2A0, tel.: 418-235-4703.

£

10 **Achorage** areas, described later in this chapter, are situated at the following locations:

- NE of Île aux Pommes (48°07'N, 69°19'W, Chart 1320);
- Rade de l'Île Verte (48°05'N, 69°24'W, Chart 1320);
- east of the reef called "Le Pilier de l'Île Blanche" (47°58′N, 69°37′W, Charts 1234 and 1320);
- north of Rocher de Cacouna (47°58'N, 69°30'W, Charts 1234 and 1320);
- NNE of Îles du Pot à l'Eau-de-Vie (47°55'N, 69°39'W, Charts 1234 and 1320);
- off Îles du Pot à l'Eau-de-Vie (47°52'N, 69°41'W, Chart 1234);
- SW of Îles de Kamouraska (47°35′N, 69°55′W, Chart 1234);
- off Pointe aux Orignaux (47°30′N, 70°03′W, Chart 1234);
- NW of Trois-Saumons (47°11′N, 70°21′W, Chart 1317);
- off La Grosse Île (47°01'N, 70°40'W, Chart 1317).

Ice. — Ice conditions are the same as for Chenal du Nord; consult the note on *ice* under "General" in Chapter 1.

During the winter, the lighted **buoys** marking Chenal du Sud are removed with the exception of the fairway buoy marking Passe de l'Île aux Lièvres and that is replaced by a **spar buoy**. Consult the *broadcast* and/or *written Notices to Shipping* for the list of changes to aids to navigation and the dates on which they occur.

# Île Verte to Pointe de Saint-Vallier through Chenal du Sud

A Canadian Coast Guard seasonal Search and **Rescue unit** serves the St. Lawrence River. Requests for assistance can be addressed at any time to the Marine Rescue Sub-Center (MRSC Québec) through VHF channel 16 (156.8 MHz) or on the frequency 2182 kHz via MCTS Centre, or by telephone 1-800-463-4393. When an emergency or distress situation occurs and the request for assistance cannot be transmitted through VHF channel 16 or the frequency 2182, it is possible for owners of certain cellular telephone models to dial \*16 which will put them directly in contact with the nearest MCTS Centre. It should be noted that it is not possible for the Canadian Coast Guard to trace the origin of calls for those using their cellular telephone and that some areas do not have cellular coverage.

# Île Verte to Pointe aux Orignaux

Chart 1320

Chenal du Sud. — This section of Chenal du Sud is 14 preferred by some mariners, especially those who have local knowledge regarding the tidal streams; the tidal streams are not as strong as those in Chenal du Nord and nowhere is the water too deep for anchorage.

Bancs de l'Île Rouge is an extensive shoal area lying in the middle of the St. Lawrence River. Île Rouge is the summit of the shoal of the same name. Île Rouge **light** (1770) is near the centre of the island. For further details concerning the island and its light, consult Chapter 1 of this booklet.

There is a MCTS calling-in-point abeam of 16 Île Rouge.

In the following text, high and low water refer to the tide at Pointe-au-Père. Between Île Rouge and Île Blanche, the tidal stream turns to **flood** 2 to 1 hour before high water and runs strongest at high water (HW) with mean tides, almost westerly and at a rate of 2.5 knots. The flood stream from Chenal du Sud passes nearby Île Rouge and sets toward the south portion of Batture aux Alouettes. This condition is most definite 1 hour before to 1 hour after HW.

Commencing approximately 3 hours after HW, in the vicinity SE of Île Rouge and over to the west end of Île Verte, the first of the ebb flow comes from Chenal du Sud. Two hours later, the ebb of Chenal du Nord passes between Île Blanche and Île Rouge, and until 3 hours after LW, the flow of Chenal du Sud turns toward Île Verte. Approximately 1.5 miles SE of Île Rouge the rate of flow with mean tides, 30 minutes before to approximately 1 h 30 min after LW, is about 5 knots, and with large tides may attain 6 to 7 knots. The maximum ebb flow is one hour following low water (LW). Parallel to the shore of Île Verte the ebb rate at-

tains 3 knots with mean tides and is strongest around the time of LW. The stream sets strongly NE over the reefs extending from the lower end of the island.

With the change of tidal streams, heavy tide **rips** are generated in a line drawn approximately from the east end of Île Verte to Battures de l'Île Blanche, varying their position along this line as the stream sets eastward (ebb) or westward (flood). For more information mariners should consult the publication Atlas of Tidal Currents — St. Lawrence Estuary, from Cap de Bon-Désir to Trois-Rivières and other charted information concerning currents and tidal streams.

The municipality of Notre-Dame-des-Sept-**Douleurs**, with a population of 41, extends over the whole length of **Île Verte**. The island, approximately 6.5 miles long, is situated about 3 miles SW of Île aux Pommes. The NE point of the island consists of a rocky ridge which at high water forms a series of islets about 7 m high. The NW coast of the island is composed of low wooded lands fringed by rocky ridges. There are low, cultivated and inhabited plains on the SE coast of the island. Pointe du Bout d'en Haut is low and grassy.

At the locality of La Richardière, on the SE side of Île Verte 1.7 miles from the NE end, there is a L-shaped public wharf (Quai d'en Bas) with an outer face of 29 m on the east side. The wharf is 85 m long and dries completely at low water. There is a **ramp** used as a landing pier for the ferry on the SW side of the wharf.

Near the SW end and on the same side of the island, 22 there is a dock and a boat launch.

A marina (Marina du Gros Cap) is on the east side of *Quai d'en Bas* and has floating docks. The marina is accessible at high water only and local knowledge is required; for further information on facilities consult the Appendix.

Île Verte **light** (1761) is shown from a white tower with a red upper part, situated on the NW shore, on the NE side of the island (48°03'N, 69°25'W). The point is low and appears to be detached from the island when seen at a distance from the NE.

24.1 Landmark. — • A private white beacon is situated SE of the Île Verte light (1761).

A seasonal **light** (1762) is shown from a tower on the end of the *Quai d'en Bas* of Île Verte (48°02'N, 69°24'W).

Rade de l'Île Verte is north of the NE point of the island and has good anchorage. A good berth is in 10 m of water with the Île Verte light (1761) bearing 214°, distant 1.9 miles; the holding ground is stiff mud. Smaller vessels can anchor closer to the island.

The village of L'Isle-Verte, with a population of 1,040, is on the south shore abeam of Île Verte; there is a church with a spire. The shore NE of the village is low and

# **QUAI D'EN BAS ON ÎLE VERTE** (2005)



bordered by grassy swamps. Earth cliffs, 15 to 30 m high, are in the background of the village.





L'Isle-Verte public **wharf**, which dries completely, has an outer end of approximately

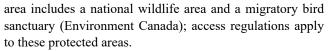
90 m long. The north end of the wharf is fringed with rocks on all sides which forms a jetty with **daybeacons**. A narrow

and tortuous channel leads to the wharf; lighted and unlighted **buoys** mark the channel.

29 A **ferry ramp** and a **ramp** are located on the SSW face of the wharf. A seasonal **ferry** (cars and passengers) plies between the mainland and Île Verte during high tides only. **Floating docks**, used for small craft, are situated on the NE side of the wharf in a drying area. This geographical

# L'ISLE-VERTE WHARF (ON THE MAINLAND) (2005)





30 In the following text, high and low water refer to the tide at Pointe-au-Père. The **flood stream** at midchannel, between the reef called "Le Pilier de l'Île Blanche" and Le Gros Cacouna, sets up channel 2 to 3 hours after low water. At mean tides the flood stream attains a rate of 2 knots.

approximately 2 hours after high water. The rate varies from 2 to 4 knots one hour before low water and the stream sets down channel, then turns towards Île Verte when joined by currents south of Île Rouge.

**Île Ronde**, 23 m in elevation, lies on sand and mud flats nearly 1.5 miles WNW from the outer end of L'Isle-Verte wharf.

33 **Cacouna-Est** is a hamlet on the south shore 4 miles above L'Isle-Verte. There is a public **wharf**, drying at low water, which offers dockage alongside the 10 m long outer face.

34 Four **submarine cables** are laid between Cacouna-Est and Île Verte. Mariners are cautioned not to anchor in the vicinity of these cables.

Rocher de Cacouna is a bare rock 7 m in elevation, situated 0.3 mile west of the NE point of Le Gros Cacouna.

There is good **anchorage** with depths of 13 to 14 m between the SW end of Île Verte and Rocher de Cacouna, the latter bearing 167°, distant 0.7 mile; the anchorage has mud bottom and is protected from easterly

winds. Small craft can anchor in depths of 7 m, 0.3 mile NE of the previous anchorage position, thereby escaping the heavy tidal eddies which are occasionally experienced in the outer anchorage.

Le Gros Cacouna, 86 m in elevation, lies with its NE end 2 miles south of Île Verte. This peninsula is joined to the south shore by swampy grasslands crossed by a causeway. Le Gros Cacouna is wooded and faced by cliffs along the NW and south sides. It is very **conspicuous** as it stands out clearly against the gradual rise of the mainland.

#### Port of Gros-Cacouna

Chart 1320

38 **Port de Gros-Cacouna** is a harbour enclosed with breakwaters at the SW end of Gros Cacouna. The navigable entrance between the breakwaters is 170 m wide. Leading lights and lateral buoys mark the entrance. A 282 m long **wharf** runs along the ESE side of the harbour. It has a minimum depth of 8.2 m.



Due to **silting**, mariners are cautioned that depths may be less than those shown on the chart.

Port of Gros-Cacouna **leading lights**, in line bearing 082°, are situated on the mainland east of the harbour (47°56′N, 69°29′W). Each of these lights (1824.1, 1824.2) is shown from a tower with a fluorescent-orange

#### **PORT OF GROS-CACOUNA (2005)**



daymark and black stripe; the lights are visible only when in alignment.

Port of Gros-Cacouna North and South **lights** (1824.3, 1824.4) are each shown from a tower on the outer ends of the breakwaters (47°56′N, 69°31′W).

Port of Gros-Cacouna is open year-round; Canadian Coast Guard icebreakers ensure access in winter.

44 **Pilotage** is compulsory. Inbound vessels are boarded by pilots at Les Escoumins pilot station (Anse aux Basques, 48°19′N, 69°25′W) for the passage to Port of Gros-Cacouna. A vessel, with a minimum deadweight tonnage of 17,500 t, arriving or departing, is required to have a harbour pilot onboard; however, any vessel can request the services of a harbour pilot.

Port of Gros-Cacouna must give a first notice of departure 12 hours before the estimated time of departure (ETD) to a *MCTS* Centre and a final notice confirming or correcting the ETD at least 6 hours before the ETD. Communications should be made by telephone to the Pilot Dispatch Centre at 1-800-361-0747 or 1-866-674-2752. For further information concerning pilotage, mariners should consult the *Annual Edition of the Notices to Mariners*.

- 46 **Arrival information**. Port of Gros-Cacouna is a **customs** port of entry but not a quarantine station; however, deratting certificate extensions can be issued at the port. For details on *Quarantine Regulations*, consult the booklet *ATL 100 General Information*.
- 47 **Regulations**. The port is under the jurisdiction of the *Société portuaire du Bas-Saint-Laurent et de la Gaspésie*. Vessels manoeuvring or otherwise underway, berthed alongside or at anchor in Port of Gros-Cacouna, are subject to the *Public Ports and Public Port Facilities Regulations*. The harbour master's office is on site and can be reached by telephone at 418-867-1784 or 418-868-9920 (24/7).
- The harbour master has full powers over vessels in the harbour and may order vessels to move, use tugs, berth, or anchor in designated locations.
- 49 No vessel in a public port shall navigate at a speed exceeding 7 knots, or such other speed as may be set out in the *Annual Edition of Notices to Mariners*, when passing port facilities, works under construction, another vessel or within 300 m of the shore.
- Masters of vessels are regulated with respect to mooring and anchoring procedures and to cargo-handling operations. There are specific vessel regulations for the carriage and handling of explosives and dangerous goods, as well as rules to be observed for the prevention of fire. Mariners should consult the *Public Ports and Public Port Facilities Regulations*.

- Harbour services and facilities. Located adjacent to the wharf is a 2,471 m2 warehouse and an outdoor storage area of over 100,000 m2.
- The service of various types of mobile **cranes**, ranging up to 100 t in capacity, can be provided.
- Supplies of fuel, water and provisions. Fresh water and provisions are available on site. Deliveries of fuel, diesel and lubricating oil can be made by truck.
- The village of **Cacouna**, with a population of 1,864, is situated south of Gros Cacouna; there is a church with two spires 51 m in elevation.

Chart 1234

The St. Lawrence River between Île Verte and Cap aux Oies (47°29′N, 70°14′W) is divided into two navigable channels, known as Chenal du Nord and Chenal du Sud. Chenal du Nord is the main shipping channel. The channels are separated by an extensive flat — comprised of Île Blanche, Île aux Lièvres, and Récif de l'île aux Fraises with a few surrounding islets — which extends for approximately 22 miles in a NNE-SSW direction, from Battures de l'Île Blanche to Banc de l'Île aux Lièvres. For details concerning these islands and their **lights**, consult Chapter 1 of this booklet.

There is a MCTS **calling-in-point** off Île

Blanche.

57 There is **anchorage**, with depths of 11 to 13 m, 1.5 miles NE of the NE end of Île aux Lièvres.

Banc du Milieu and marked by starboard hand light and bell **buoy** H56 (1825). The rock situated to the NE is covered with 1.8 m of water and another has 3 m of water over it.

Solution Space Chenal du Pot à l'Eau-de-Vie, between Banc du Pot à l'Eau-de-Vie and Banc du Milieu, leads to Passe de l'Île aux Lièvres described in Chapter 1. Vessels may anchor anywhere in this channel as the holding ground is good throughout. In Chenal du Sud, Hauts-fonds du Milieu is marked by starboard hand light buoy (1825.5).

60 East of Île aux Lièvres are **Îles du Pot à l'Eau-de-Vie** 1.7 miles south of the NE end of Îles aux Lièvres; they are joined together at low water. This geographical area includes a national wildlife area and a migratory bird sanctuary (Environment Canada); access regulations apply to these protected areas.

of the islets are wooded and fringed with rocks; the west islet of this group is the highest with an elevation of 40 m. There is good anchorage for small craft sheltered from easterly and westerly gales; there are good anchorage berths on either side of the islets. A submerged rock lies approximately 0.2 mile NE of the islets.

fles du Pot à l'Eau-de-Vie **light** (1827) is shown from a tower situated near a building,

surmounted by a white tower with a red upper part, which is also the disused lighthouse located on the east end of the east islet  $(47^{\circ}52'N, 69^{\circ}41'W)$ .

63 In Chenal du Sud, the rate of the **tidal streams** varies from 2 to 3.5 knots. Off Rivière-du-Loup, the **ebb tidal stream** sets strongly around the bay and along the south side of Pointe de la Rivière du Loup public wharf. At the end of the wharf, strong tide rips are generated with strong northerly winds combined with an ebb stream.

64 There is **spoil ground** on the SE side of Chenal du Sud, 4 miles upstream of Port of Gros-Cacouna. Mariners should not attempt to navigate through this area.

65 **Pointe de la Rivière du Loup** is on the south shore approximately 5 miles above the Port of Gros-Cacouna. There is a chapel with a steeple, barely visible, situated 0.7 mile NE of the point. A **wharf** 80 m long is for **ferry** use (seasonal) — cars and passengers — which plies between Rivière-du-Loup and Saint-Siméon.

There are also several **floating docks** and **landing piers** for tour boat activities, located SE of the wharf. In addition, a 366 m long jetty extends west of the point.

1

A private **light** is at the outer end of the jetty.

66 A marina (Club nautique de Rivière-du-Loup), protected by a breakwater to the west, is situated between the ferry wharf and the jetty. A ramp is located at the marina. For further information on facilities, consult the Appendix.

Due to **silting**, mariners are cautioned that depths may be less than those shown on the chart. Continual silting occurs especially at the entrance of the marina and mariners should contact the marina clubhouse for the latest information about depths.

68 Pointe de la Rivière du Loup **light** (1826) is shown from a tower on the outer end of the ferry wharf (47°51′N, 69°34′W).

#### RIVIÈRE-DU-LOUP (2005)



The town of **Rivière-du-Loup**, with a population of 14,354, is approximately 0.5 mile inland on the hill SE of the point. There are three conspicuous churches; a variety of supplies can be obtained in town. A hospital is also located in town. The land in the vicinity of Rivière-du-Loup consists of a series of ridges that are parallel to the river and separated by cultivated valleys. In the valley east of Pointe de la Rivière du Loup an isolated hill rises to an elevation of 83 m; from the west the hill appears as a sharp cone. The shore ridges, all of which are faced by cliffs, extend 5.5 miles south to Notre-Dame-du-Portage.

Landmarks. — • A church with a steeple, 59 m in elevation, is situated at the head of the town. • An illuminated cross 22 m high is 0.7 mile SE of the above-mentioned church. • A microwave tower with an elevation of 188 m stands 0.7 mile SSW from this cross. • Behind the town two other churches with spires stand on the summit of the ridge.

The municipality of **Notre-Dame-du-Portage**, with a population of 1,193, is 5 miles SSW of Pointe de la Rivière du Loup; there is a church with a spire. Two radio **towers** and an aeronautical **light** are farther inland. A rock-filled jetty with a landing pier is situated at the head of the village; a **ramp** is at the inner end on the NE side of the jetty.

73 On the south shore of the St. Lawrence River, from Notre-Dame-du-Portage to La Pocatière (47°22′N, 70°03′W, Chart 1233), the foreshore is obstructed by a significant amount of **fishing gear** and most of the locations are shown on the chart. Mariners are requested to proceed with caution in this area.

Port hand light and bell **buoy** H63 (1831) is moored on the SE side of Chenal du Sud to pass off **Battures des Pèlerins**.

75 Les Pèlerins form a group of five islands with some rocks situated on the SE side of Chenal du Sud, 5.5 miles SW of Notre-Dame-du-Portage. This geographical area includes a national wildlife area and a migratory bird sanctuary (Environment Canada); access regulations apply to these protected areas. Le Long Pèlerin is a narrow island, partially wooded and approximately 2 miles long; its NE end rises up to 35 m in elevation.

76 Long Pèlerin **light** (1832) — seasonal — is shown from a tower situated at mid-island, beside the old lighthouse (47°43′N, 69°45′W).

of the group, is composed of grey rock partly covered with grass and stunted trees in the hollows. The extremities of the island rise to rounded hills of about 70 m in elevation. Le Pèlerin du Milieu is partly wooded and 50 m

in elevation; a **rocky foreshore** connects it to **Le Pèlerin du Jardin**, a smaller island 30 m in elevation. **Le Petit Pèlerin**, 27 m in elevation, is the most southerly island of the group and is almost linked to Le Long Pèlerin. A narrow **passage** leads into a small craft **anchorage** situated between Le Long Pèlerin and Le Pèlerin du Jardin; the anchorage is well protected but local knowledge is required.

The village of **Saint-André**, with a population of 731, is on the south shore abeam of Le Petit Pèlerin; there is a church with a spire. **Pointe Saint-André**, situated 0.7 mile above Saint-André, is a round and rocky peninsula, 40 m in elevation, with a few stunted trees.

79 **Îles de Kamouraska** form a group of five wooded islets and bare rocks extending approximately 2 miles offshore. They run parallel to the south shore and are joined to it by a drying flat. **La Grande Île**, the NE islet of this group, is partially wooded with an elevation of 33 m. This geographical area includes a national wildlife area and a migratory bird sanctuary (Environment Canada); access regulations apply to these protected areas.

80 La Grande Île **light** (1838) — seasonal — is shown from a tower on the NE part of the island  $(47^{\circ}37'N, 69^{\circ}52'W)$ .

**Île Brûlée**, with an elevation of 28 m, is wooded and lies in the middle of the group. Île Brûlée and La Grande Île are steep-to on the NW side. **Île aux Corneilles** is a long narrow islet situated 0.7 mile south of Île Brûlée. On the summit of Île aux Corneilles, towards the SW end, there is a **conspicuous** cross with an elevation of 33 m.

The shore between Saint-André and the village of Kamouraska, 8.5 miles above, is flat, low and fringed by grassy swamps. There is a range of hills that rise abruptly close inland. Abeam of the NE part of Îles de Kamouraska, and connected by grassy swamps to the mainland are **Îlots** de la Ferme, which are rocky with an approximate elevation of 30 m.

83 The village of **Kamouraska**, with a population of 778, is 4 miles above Îlots de la Ferme; it has a church with a **conspicuous** spire 52 m in elevation. Close above the church, there are two public **wharves** that dry at low water. The downstream wharf is in **ruins** but a **ramp** located at its inner end is in good condition. The upstream wharf is L-shaped and 110 m long.

84 There is an **anchorage** off Kamouraska in 14 to 15 m of water with mud bottom. It is exposed to winds from the NW. The best berth is with Kamouraska church bearing 111° and La Grande Île light bearing 042°.

#### **POINTE AUX ORIGNAUX WHARF (2005)**



Cap au Diable lies 3 miles SW of Kamouraska. The north extremity of the cape is low and sandy, but it rises to a round wooded hill 70 m in elevation, making the cape conspicuous.

The municipality of **Saint-Denis**, with a population of 466, is on the low, flat lands south of Cap au Diable; it has a church with a spire, 86 m in elevation, showing over the shore ridges.

Pointe Saint-Denis lies 3 miles SW of Cap au Diable and forms the NE extremity of a low wooded peninsula. Pointe aux Orignaux is low and situated 1.7 miles SW of Pointe Saint-Denis. There is a wharf fringed with rocks on its NE and SW sides; the outer end is 15 m with a ramp. A hotel, a few houses and a small chapel are located close to the wharf.

88 There is **anchorage**, with mud bottom, 1.1 miles NW of Pointe aux Orignaux in 9 to 11 m of water.

# Pointe aux Orignaux to Pointe de Saint-Vallier

Chart 1233

Orignaux, Chenal du Sud. — From Pointe aux Orignaux, Chenal du Sud trends SW to Traverse de Saint-Roch, then for the most part, it runs parallel to the south shore via Chenal de Beaujeu and Chenal de Saint-Thomas, joining the main shipping channel above Traverse du Nord. This secondary shipping route leads along the SE side of Archipel de L'Isle-aux-Grues. This section of Chenal du Sud is not recommended for commercial shipping. Except for Traverse de Saint-Roch, the tidal streams are more moderate than in Chenal du Nord. The limiting depth through the narrows of Chenal de Beaujeu Ouest is 7.9 m.

90 **Rivière Ouelle** flows into the St. Lawrence River south of **Pointe de la Rivière Ouelle**, 4 miles above Pointe aux Orignaux. This **conspicuous** point gradually reaches an

elevation of 33 m, forming the west summit of a partially wooded ridge that extends some distance inland.

The municipality of **Rivière-Ouelle**, with a population of 1,313, is 2 miles upstream from a fixed road bridge, with a vertical clearance of 1.5 m, which spans the river; there is a church with two spires. Just east of the bridge, an **overhead cable** with a vertical clearance of 6.2 m crosses the river. A **marina** (Parc nautique de la rivière Ouelle), equipped with a **ramp**, is situated 0.4 mile below the bridge. The marina is accessible at high water and local knowledge is required. There are private **beacons** from the river mouth to the marina. For further information on facilities, consult the Appendix.

The town of **La Pocatière**, with a population of 6,860, lies on the slopes of **Montagne du Collège**, a prominent round hill, situated 4 miles south of Rivière-Ouelle; there is a large college with a **conspicuous** cupola. Several isolated hills lie SW of Montagne du Collège.

94 Starboard hand light and bell **buoy** H68 (1867) is moored at the NE extremity of Haut-fond du Centre. The buoy marks the northern extremity of the boundary between Chenal du Sud and **Traverse du Milieu**. There is a MCTS **calling-in-point** abeam of this buoy.

95 **Traverse de Saint-Roch** is the portion of Chenal du Sud lying between **Hauts-fonds de Sainte-Anne** and **Hauts-fonds de Saint-Roch** to the east, and **Haut-fond du Centre** to the west. The channel at Traverse de Saint-Roch is marked by buoys and has a least width of 0.25 mile between the two 10 m contour lines.

96 In Traverse de Saint-Roch the **tidal streams** attain their greatest strength in the St. Lawrence estuary. The rate of the **ebb tidal stream** is 7 to 8 knots, and that of the **flood stream** 6 to 7.5 knots. These rates decrease gradually upstream to about 1.5 miles below Haut-fond du Chenal, where the ebb tidal steam attains a rate of 4.5 knots with spring tides. The rate of the ebb stream increases to 5 knots south of Les Piliers, and decreases to 3 knots at Île aux Grues, while the flood stream runs about 1 knot less at the respective locations.

97 For more information concerning tidal streams consult the publication Atlas of Tidal Currents—
St. Lawrence Estuary, from Cap de Bon-Désir to Trois-Rivières and other charted information. There are also current tables of Traverse de Saint-Roch in the Canadian Tide and Current Tables, Volume 3.

The municipality of **Saint-Roch-des-Aulnaies**, with a population of 1,073, situated on the south shore 6.5 miles SW of La Pocatière; there is a church, with two spires, that stands close to the shore.

The shore from Saint-Roch-des-Aulnaies to Saint-Jean-Port-Joli, 7 miles upstream, is generally bordered by small rocky cliffs and wooded hills that rise to elevations of approximately 90 m.

The municipality of **Saint-Jean-Port-Joli**, with a population of 3,414, is situated 7 miles above Saint-Roch-des-Aulnaies; it has a church with two spires. The public **wharf** is 216 m long and dries; a curved breakwater extends north from the wharf.

# **SAINT-JEAN-PORT-JOLI** (2005)



# **MUSÉE MARITIME DU QUÉBEC** (2005)



101 The presence of a **strong current** during the ebb stream is reported at the end of the breakwater and may hamper the approach.

102 A marina (Parc Nautique Saint-Jean-Port-Joli), protected by a breakwater, is above the public wharf; there is a ramp at the marina. For further information on facilities, consult the Appendix.

seasonal — is shown from a tower situated on the outer end of the wharf (47°13′N, 70°16′W).

lights — private and seasonal — in line bearing 144½°, lead to the marina entrance. The front light (1875.5) is on the NE face of the wharf; the rear light (1875.7) is shown from a lamppost. Each light has a white daymark with a red stripe. The leading lights are visible only in line of range. There are lights (1875.9, 1875.8) on each end of the breakwaters, at the entrance to the basin.

Haut-fond du Chenal, with depths of 5.9 m, is a narrow shoal lying on the NW edge of Chenal du Sud, approximately 2.5 miles NW of Saint-Jean-Port-Joli wharf light. Chenal du Sud, abeam of Haut-fond du Chenal, narrows to a width of approximately 0.25 mile.

Le Pilier de Pierre is a small bare rocky islet situated 3.5 miles WSW of Saint-Jean-Port-Joli wharf.

Le Pilier de Bois, 14 m in elevation, is a steep rocky islet 1.5 miles WSW of Le Pilier de Pierre. Le Pilier du Milieu lies between the two above-mentioned islets; this rock is especially dangerous because it covers when the tide reaches the height of 3.5 m. Roche à Veillon is a drying rock lying 0.3 mile SE of Le Pilier de Pierre; there are ruins of an old structure.

106 Le Pilier de Pierre **light** (1876) — seasonal — is shown from a tower situated on the islet  $(47^{\circ}12'N, 70^{\circ}22'W)$ .

# ÎLE AUX GRUES (2005)



There is good **anchorage** off the south shore, along the shoal edge 1.7 miles south of Le Pilier de Pierre, with good clay bottom holding ground.

Chart 1317

Least depths of up to 0.9 m from the charted depths are reported outside the main shipping channel. The area affected is downstream from latitude 47°05′N to the limits of *Chart 1317*.

The village of L'Islet-sur-Mer is situated on the south shore, 6.5 miles above Saint-Jean-Port-Joli. The *Musée Maritime du Québec* is located at the heart of the village. There is a **wharf** which dries completely; a **ramp** is situated on the NE side. This geographical area includes migratory bird sanctuaries (Environment Canada); access regulations apply to these protected areas. The hamlet of L'Anse-à-Gilles is situated 4 miles above L'Islet-sur-Mer.

110 **Landmarks**. — • A church with two spires at L'Isletsur-Mer. • A black cross with an elevation of 18 m stands on a cliff 1 mile NE of the church.

Île aux Oies, situated abeam of L'Islet-sur-Mer, is 2.8 miles long in a NE-SW direction, with a greatest width of 0.7 mile. The island is wooded and divided by a valley between two ridges that run the length of the island. **Batture de l'Île aux Oies** extends for 4.5 miles to SW of Île aux Oies and connects it with Île aux Grues. With spring tides, Batture de l'Île aux Oies is only slightly visible at high water.

112 **Chenal de Beaujeu**, which runs parallel to Batture de l'Île aux Oies, is marked by a north cardinal light **buoy** BEAUJ (1879.5), moored NW of **Banc de Beaujeu**.

114 Île aux Grues **light** (1887) — seasonal — is on the mobile ramp structure of the Île aux Grues wharf  $(47^{\circ}03'N, 70^{\circ}32'W)$ .

Pointe aux Pins light (1891.2) — seasonal — is shown from a tower and is situated on the point at the SW end of Île aux Grues (47°02′N, 70°35′W).

There is a MCTS calling-in point in Chenal de Beaujeu, 2.6 miles downstream of Pointe MacPherson-LeMoine.

117 **Île aux Grues** is 3.3 miles long in a NE-SW direction and 0.7 mile wide. It is generally flat in outline, its greatest

#### **MONTMAGNY** (2005)



elevation being 40 m close to the SW end. The lower parts of the land are cultivated but the summit and the SW slope are wooded. **Pointe MacPherson-LeMoine** is the NE point of Île aux Grues.

A large concrete pier (47°04′N, 70°31′W), in ruins, 0.5 mile south of Pointe MacPherson-LeMoine, is exposed.

119 A public wharf is on the east side of the island 1.5 miles above Pointe MacPherson-LeMoine; it is 220 m long and 50 m wide at the outer end with a least depth of 3.3 m alongside. There is a mobile ramp for the ferry (cars and passengers) that plies between Montmagny and Île aux Grues. There are also landing piers situated on each side of the wharf, at the inner face.

120 A **submarine** power **cable** crosses the channel from the SE side of Île aux Grues, 1 mile below the wharf to Cap Saint-Ignace on the south shore. Another **submarine cable** crosses the channel from Île aux Grues, 0.4 mile above the wharf to the south shore. Two additional **submarine cables** cross the channel 0.9 mile above the wharf. Mariners are cautioned not to anchor in the vicinity of these cables.

121 **Cap Saint-Ignace** is a rocky and wooded mound, 16 m in elevation, extending offshore; it is situated on the south shore, 6.7 miles above L'Islet-sur-Mer. This geographical area includes a migratory bird sanctuary (Environment Canada); access regulations apply to this protected area. The municipality of **Cap-Saint-Ignace**, with a population of 2,983, lies approximately 0.7 mile beyond the cape; there is a church with a spire.

122 Information light **buoy** MTGNY (1890.6), moored 1 mile SE of Pointe aux Pins, indicates the approach channel to Montmagny. This channel, marked by buoys and a sector light, leads through **Banc de Saint-Thomas**, and dries at low water.

light (1890) marks the approach channel leading to Montmagny. It consists of a 30-minute white sector centred on the  $168\frac{1}{2}$ ° bearing. The light is shown from a tower that has a white rectangular daymark with red bands and is at the inner end of the old wharf ( $46^{\circ}59$ 'N,  $70^{\circ}33$ 'W). A **channel marked** by buoys, some of which are lighted, starts about 0.7 mile from the public wharf. There are also (private) stakes fitted with daybeacons which lead to the Montmagny public wharf through a narrow channel. Another channel, marked by **buoys and a leading light (private)**, leads to the marina which is on the east side of the basin.

124 **Landmarks**. — • A church with a spire is situated near the junction of the two rivers that are described later in the text. A hospital chimney stands approximately 1.7 miles WSW of the Montmagny church.

The town of **Montmagny**, with a population of 11,830, is on the south shore, 5 miles above Cap Saint-Ignace, where two rivers, **Bras Saint-Nicolas** and **Rivière du Sud**, join. Rivière du Sud, blocked by a dam that is approximately 9 m high, empties into a small bight called **Le Bassin**.

126 At Montmagny, there is an L-shaped public **wharf**, with an outer face 61 m long, which dries at low water. Diesel fuel and gasoline are avail-

# ARCHIPEL DE L'ISLE-AUX-GRUES (LA GROSSE ÎLE IN THE FOREGROUND) (2005)



able by truck. There is a mobile ramp on the east side and a landing pier on the south side of the wharf; when tides permit, it is used by the **ferry** that plies between Montmagny and Île aux Grues. There is a ferry terminal.

127 A former wharf, on the west side of Le Bassin close below the falls, is completely rock-filled. There is a **ramp** east of the falls near the ruins of a windmill. A **shipyard** (Les Chantiers Lachance) is situated on the SE shore of Le Bassin; shipbuilding and repairs of vessels up to 21 m in length can be carried out. The shipyard is equipped with a **ramp** and a **slipway** with a capacity of 75 tonnes. This geographical area includes a migratory bird sanctuary (Environment Canada); access regulations apply to this protected area.

128 A marina (Marina de Montmagny) is on the east shore of Le Bassin; there is a 79 m long floating dock and a campsite. For further information on facilities, consult the Appendix.

La Grosse Île, 4 miles WSW of Pointe aux Pins, is the highest island of Archipel de L'Isleaux-Grues; it rises to an elevation of 65 m. La Grosse Île is a national historic site (Grosse Île and the Irish Memorial National Historic Site of Canada). The site is managed by Parks Canada and access to this protected area is regulated.

130 La Grosse Île **wharf** is situated on the SE shore, 0.3 mile below the SW end of the island; it is 153 m long and 26 m wide with a least depth of 5.5 m alongside the outer face. Access to the landing piers, situated on each side of the wharf, is restricted to boatmen in possession of a commercial permit from Parcs Canada. Therefore, mooring at La Grosse Île wharf is prohibited to all boats without a permit. To the west of the wharf, buildings with red roofs and a cross are visible.

Grues, there are several islets separated by narrow **passages** which lead to "*Traverse du Milieu*". These fairways are strewn with **reefs** which dry at times and the

#### **BERTHIER-SUR-MER** (2005)



**ebb tidal streams** are quite strong which makes navigation hazardous. Local knowledge is required when navigating in the vicinity.

Haut-fond de la Grosse Île is a rocky ledge with a depth of 2 m situated 0.5 mile SE La Grosse Île wharf; it is 1.1 miles long extending in a NE/SW direction. Rocher de la Grosse Île, with a depth of 1.8 m, lies 0.2 mile ENE of the wharf and a drying rock of 1.1 m lies 0.3 mile to the NNE. Batture Sainte-Marguerite, drying at low water, is an extensive isolated rocky shoal area extending south from Île la Sottise and Île Sainte-Marguerite.

133 There is good **anchorage** in 9 m of water between Haut-fond de la Grosse Île and Batture Sainte-Marguerite. Vessels may also anchor between La Grosse Île and Haut-fond de la Grosse Île.

In Chenal de Saint-Thomas, Rocher Wye lies approximately 3 miles west of Montmagny. Rocher Wye dries 0.2 m and is marked by port hand light buoy H121 (1891.6) moored 0.2 mile north of the shoal.

The municipality of **Berthier-sur-Mer**, with a population of 1,132, is situated on the south shore near **Pointe Verte**, approximately 8 miles SW of Montmagny; there is a church with a spire. A rock-filled wharf extends just below the entrance to **Trou de Berthier**; a **ramp** is located at the wharf.

136 A marina (Le Havre de Berthier-sur-Mer), protected by a breakwater, is situated in Trou de Berthier; the approach to the marina is marked with private buoys and leading lights. There are perches indicating the

drying area. (For further information on facilities, consult the Appendices.) A floating **wharf** used by tour boats is situated near the end of the breakwater. (See the *Berthier-sur-Mer* diagram.)

136.1 **Caution**. — Mariners are cautioned that depths may be less due to **silting**. The approach channel to the small craft basin is particularly subject to silting. Mariners should contact the marina clubhouse for the latest information about depths.

137 A **shoal**, with a depth of 0.1 m, is 0.4 mile NW of **Pointe de Berthier Est** (46°57′N, 70°44′W).

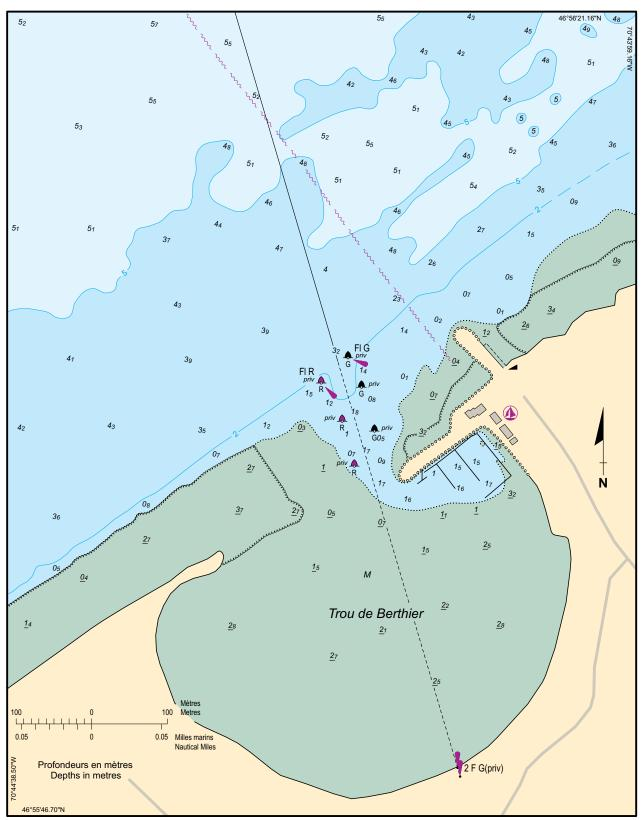
139 An abandoned **submarine cable** crosses Chenal du Sud from Pointe Verte to La Grosse Île wharf.

140 **Île de Bellechasse** is a narrow rocky islet situated 1.5 miles WSW of Pointe Verte. Île de Bellechasse **light** (1920) — seasonal — is shown from a grey tower on the summit of the island (46°56′N, 70°46′W).

Pointe de Saint-Vallier marks the end of a conspicuous wooded bluff, 39 m in elevation and situated on the south shore, 1.3 miles above Île de Bellechasse. This geographical area includes a migratory bird sanctuary (Environment Canada); access regulations apply to this protected area. The municipality of Saint-Vallier, with a population of 1,078, is 1.8 miles SW of the point; there is a church with a spire.

142 A **shipyard** (Le Chantier de la Rivière des Mères), accessible at high water, is situated in the SW part of Anse de Bellechasse in the mouth of the river; shipbuilding of small

# BERTHIER-SUR-MER Échelle 1:5 000 Scale



SOURCES: Levé par le SHC en 2015-2019 et par TPSGC en 2003-2014. SOURCES: Surveyed by CHS in 2015-2019 and by PWGSC in 2003-2014.

# CHAPTER 3 Île Verte to Pointe de Saint-Vallier through Chenal du Sud

boats and repairs can be carried out and storage facilities can 143 **Note**. — The St. Lawrence River, above Pointe de be provided.

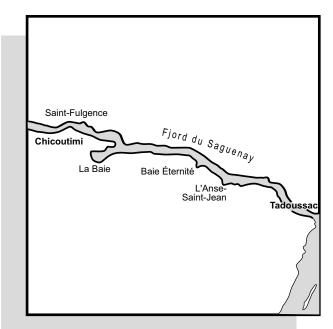
Saint-Vallier, is described in Chapter 2 of this booklet.

# Fjord du Saguenay Tadoussac to Chicoutimi

#### General

Charts 1203, 1202, 1201

- 1 Limits. This chapter describes Fjord du Saguenay from Tadoussac to the upstream limit of Chicoutimi bridges.
  2 Coast. Fjord du Saguenay is a fiord, formed during the ice age, which flows into the St. Lawrence River between Pointe Rouge and Pointe Noire (48°07′N, 69°43′W). For the first 50 miles the Saguenay has a width of 0.6 to 2 miles and flows between granite hills that are at right angles to the St. Lawrence River. The hills rise more or less abruptly from the river and form, in places, steep-to headlands over 305 m in elevation. These granitic formations are generally quite bare except for the wooded valleys through which tributary streams descend. These streams are filled with alluvial deposits of sand and clay.
- 3 Above Cap de la Mer (48°27′N, 70°54′W), Fjord du Saguenay becomes Saguenay River. The north shore is inhabited and composed of low plateaus and drying flats; the mountains rise close inland. The slopes on the south shore are farmlands and less elevated than the north shore; the shore is composed of clay or sandy drying flats with large boulders.
- 4 **Main Shipping Channel**. Fjord du Saguenay and the Saguenay River are approximately 93 miles in length and navigable for 68 miles, beginning 6 miles above Chicoutimi. The minimum vertical clearance, situated at Cap Sainte-Marguerite (48°14′N, 69°56′W), is 47 m (when there is no ice on cables) or \*33 m at Anse de Tabatière (48°17′N, 70°12′W) under severe ice conditions. From Pointe Noire to Baie des Ha! Ha! (48°21′N, 70°49′W), there are significant depths of 183 to 278 m. These depths become rapidly shallower above Cap de la Mer, where the channel narrows and is marked by **buoys** and **leading lights**.
- 5 Above Chicoutimi, the channel is **shallow**, sinuous and suitable only for small craft; local knowledge is required.
- A series of hydro-power dams and rapids intersect the Saguenay River which has its upstream limit at **Lac Saint-Jean**. The lake is a large body of water, 22 miles long and 18 miles wide, bordered by low and fertile land. It is characterized by a smooth and shallow bottom with shores fringed by long sandy beaches, making it an ideal location for recreational navigation; there are several marinas.



Although the lake offers little danger, mariners should exercise caution near the mouth of its numerous tributaries. There are sandy banks and islands that are created and move with floods and storms. In addition, in the last few years, a shore stabilization project has been implemented using several rockfills and breakwaters along the lake shores; these infrastructures are not always shown on *Chart 6100* which covers Lac Saint-Jean.

8 A seasonal **shuttle** with **shore-to-shore service** for pedestrians connects several landing piers situated at stop-overs on the shores of the Saguenay and of the Lac Saint-Jean. There are also a variety of **tour boats** on the Saguenay, from Tadoussac to Chicoutimi, as well as on Lac Saint-Jean.

9 **Risk of Collision**. — Manoeuvrability of large commercial vessels is restricted. Additionally, the visibility from the wheelhouse of a large vessel is often limited. All small craft must keep out of the way of these vessels which have priority.

10 For upbound and downbound vessels, the following table lists the **calling-in-points** of the *Marine Communications and Traffic Services (MCTS)* in the St. Lawrence River. For more information, mariners should consult the *Annual Edition of Notices to Mariners*. It should be noted that the local routine expression "Stay to the north", used in the St. Lawrence River communications, means to hug the "north shore" or the starboard limit for vessels navigating upbound. By agreement, an upbound vessel on the St. Lawrence River considers the "north shore" to be on its starboard side while the "south shore" is considered to be on its port side.

Tide and Tidal Streams. — The tide is present in the Saguenay up to Barrage de Shipshaw, 6 miles above Chicoutimi. The waters of the Saguenay form two distinct layers; the fresher and warmer waters — reaching 18°C during the summer — cover the colder and saltier waters (1°C), which are situated below depths of 20 m. With mean tides, Fjord du Saguenay waters flow under the fresh surface waters of the Saguenay River to approximately Rivière

**Table 4.1 Calling-in-Points** 

No.	Name	Dista	nce (nautica	al miles)
		Between	Upstream	Downstream
		CIP.		
6	Haut-fond Prince	_	0	57
S1	Île Saint-Louis	19	19	38
S2	Chicoutimi	38	57	0

Saguenay are generally weak and run parallel to the shores.

12 The **flood tidal stream** enters Fjord du Saguenay at Tadoussac at a rate of 3 to 4 knots with spring tides. However, the body of water associated with the flood tidal stream sets under the Saguenay River flow and produces a noticeable front. The flood tidal stream in the river is almost unnoticeable above Baie Sainte-Marguerite, 14 miles

au Caribou  $(48^{\circ}27'N, 71^{\circ}00'W)$ . The surface streams in the

above Tadoussac, except for a weak stream close to shore.

13 The ebb tidal stream varies from 3 to 5 knots, according to the width of the river, and is strongest near the mouth of the river, where with spring tides it sets at a rate of 6 to 7 knots. In this area, when the wind blows against the current, there is a strong tide rip and large waves may present a significant hazard for small craft. See pertinent remarks in Chapter 1, under Current and tidal streams.

13.1 The hourly surface currents forecasts for the mouth of Fjord du Saguenay are available on the *St. Lawrence Global Observatory* Web site at <a href="www.ogsl.ca">www.ogsl.ca</a> (click on the *Ocean Forecasts* tab). You can obtain hourly details of the direction and speed of surface currents forecasted for the next 48 hours.

14 From Anse Saint-Jean to Cap de la Mer, the surface current is never strong. However, in many locations, especially during spring tides, sudden and variable currents occur below the surface to a depth of 20 m. These current variations are caused by obstructions such as rocks, shoals, the shoreline or a wharf, at which time the current may be decreased, deviated or increased. These currents are strong with the flood tidal stream but almost unnoticeable during the ebb stream.

14.1 Guidelines for the Transit of Wide Beam Vessels and Long Vessels are described in Notice C27A of the *Annual Edition of Notices to Mariners*.

15 From Cap de la Mer to the entrance of Rivière Chicoutimi, the **stream** is steady and even, in some areas setting onto the **shoals** but without any undercurrent. At spring tides a large body of water passes over the shoals in Chicoutimi at a very high rate during the **ebb tidal stream**, then falling suddenly into deep water leaving just a slight stream on the surface.

For information on water levels, mariners should refer to the *Canadian Tide and Current Tables* and the hydrograph shown on the charts. In addition, a network of digital water level gauges is installed along the St. Lawrence River. This system, called *SINECO* (*Coastal and Ocean Water Level Information System*), allows mariners to obtain instantaneous water levels at different sites as well as the prediction for the next few days. The most recent information on water levels can be obtained by contacting *MCTS* Centres by VHF, or by calling the automated information service at 1-877-775-0790 or by visiting our Web site *www.charts.gc.ca*.

Saguenay—St. Lawrence Marine Park. — The Saguenay—St. Lawrence Marine Park is committed to the protection and development of marine resources and covers Fjord du Saguenay between Tadoussac and Cap à l'Est. Activities within the park, as well as the utilization of the facilities, are governed by regulations. Additionally, mariners must always abide the maximum speed limit of 25 knots when proceeding in the protected area of the marine park. For more details mariners should consult the charted information concerning the limits as well as the summary of the regulations shown in the Appendix; queries may be directed to: Park Staff, 182 de l'Église St., Tadoussac, Québec, G0T 2A0, tel.: 418-235-4703.

1

- 18 **Anchorage** areas, described later in the text, are situated in the following locations:
- Baie de Tadoussac (48°08'N, 69°43'W, Chart 1203);
- Anse à la Barque (48°09'N, 69°44'W, Chart 1203);
- Anse de Saint-Étienne (48°12'N, 69°54'W, Chart 1203);
- SE of Île Saint-Louis (48°15'N, 70°01'W, Chart 1203);
- Anse Saint-Jean (48°15′N, 70°12′W, Chart 1203);
- Baie Éternité (48°18'N, 70°20'W, Chart 1202);
- Baie des Ha! Ha! (48°21'N, 70°52'W, Chart 1202);
- SE of Cap de la Mer (48°26'N, 70°52'W, Chart 1202).

Ice. — There is ice in the Saguenay from mid-December until the end of March. The ice covers the whole width of the fiord and forms fast ice attached to the shore. Vessels navigating up the Saguenay must be ice strengthened. Therefore, vessels can navigate up to Grande Anse (48°24′N, 70°50′W), but icebreaker assistance from the CCG is sometimes necessary. At the mouth of Fjord du Saguenay the mixing of waters, combined with the vertical motion imparted by the tidal surge and the broader configuration of the channel, produce an ice free zone (polynya).

The lighted **buoys** are removed for the winter; consult the *broadcast* and/or *written Notices to Shipping* to confirm the dates of their removal.

21 Every year, from December through March, **fishing cabins** are temporarily placed on the ice in several bays and coves of Fjord du Saguenay, including Baie des Ha! Ha! To minimize the movement of these cabins, mariners are requested to take all appropriate action, especially by reducing their speed between Île Saint-Louis and Cap Éternité.

22 A Canadian Coast Guard seasonal **Search and Rescue unit** serves the St. Lawrence River and Fjord

du Saguenay. Requests for assistance can be addressed, at any time, to the *Marine Rescue Sub-Center (MRSC Québec)* through VHF channel 16 (156.8 MHz) or on the frequency 2182 kHz via MCTS Centre, or by telephone 1-800-463-4393. When an emergency or distress situation occurs and the request for assistance cannot be transmitted through VHF channel 16 or the frequency 2182, it is possible for owners of certain cellular telephone models to dial \*16 which will put them directly in contact with the nearest MCTS Centre. It should be noted that it is not possible for the Canadian Coast Guard to trace the origin of calls for those using their cellular telephone and that some areas do not have cellular coverage.

23 **Magnetic Disturbances**. — There are magnetic disturbances at some places in the Saguenay River; these locations are mentioned later in this chapter.

# Tadoussac to Cap à l'Est

Chart 1203

Baie de Tadoussac lies between Pointe Rouge and Pointe de l'Islet. The bay is well sheltered, but with NW winds the gusts down the river are extremely strong. There is anchorage for vessels in 30 to 33 m of water, hard sand and clay bottom. Small craft may anchor closer to the shore in depths of 13 to 15 m but caution should be exercised because debris of a wreck can be found.

The village of **Tadoussac**, with a population of 856, is situated at the head of the bay on semi-circular terraces of sand and clay. It is backed by slopes of granite and is frequented by tourists during the summer months. Provisions and fresh water can be obtained in the village. The village has an illuminated cross and three churches, one of which is the oldest wooden chapel in America having been erected in 1747. Tadoussac also has several hotels, one that is **conspicuous**, red and white in colour, surmounted by a cupola and is visible for many miles from the SE.

Pointe de l'Islet is a bare rocky point, 3 m in elevation, situated 0.6 mile west of Pointe Rouge. It is joined to a small peninsula, 28 m in elevation with a few stunted trees, and forms the west entrance point of Baie de Tadoussac. On the NE side of this peninsula, there is a public wharf with a 77 m long outer face and depths of 6.1 m along-side; a mobile ramp for pedestrians is located nearby. The SE section of the wharf, 31.5 m long, has depths alongside of 2 to 5 m.

27 Cathodic protection to control corrosion is present on the Tadoussac public wharf. When mooring to this wharf certain **operational procedures** must be observed to prevent damage to vessels. For general informa-

#### TADOUSSAC (2005)



tion and more information on the operational procedures, mariners should contact the port warden at 418-665-5243.

Tadoussac is home port for several excursion boats. Due to **heavy traffic** in the area, mariners are advised to exercise extreme caution when approaching the harbour, especially in reduced visibility. There is also a **floating dock** and a landing pier located on the NW face of the wharf; these facilities are used by the CCG cutter for Search and Rescue. Close to the west of the wharf there are other **floating docks** used by the excursion boats; they are connected to the wharf by a catwalk.

29 A marina (Club Nautique de Tadoussac) is located close NW of the public wharf; for further information on facilities consult the Appendix. The small craft basin is equipped with floating docks.

Pointe de l'Islet **light** (1783) is shown from a tower on the point  $(48^{\circ}08'N, 69^{\circ}43'W)$ .

A **dry dock** is located approximately 0.3 mile NW of Pointe de l'Islet; it is used for wintering small craft and small vessels. Approach to the dry dock can only be made in the fall and spring at large tides.

Anse à l'Eau is a cove situated close west of Tadoussac; it includes a fish hatchery. There are **ferries** that maintain a year round, 24 hours a day, service between Anse à l'Eau and **Anse du Portage**, 0.5 mile west of Pointe Noire on the south side of the Saguenay; the normal track of the ferry is shown on the chart.





Public **wharves** at Anse à l'Eau and Anse du Portage are equipped with mobile

ramps and are used exclusively by the ferries; there is a marine terminal. The **lights** at Anse à l'Eau (1784) and Anse du Portage (1784.5) are each shown from a tower situated on the outer end of the wharves  $(48^{\circ}08'N, 69^{\circ}44'W)$ . Anse à l'Eau light is equipped with a radar reflector.

Anse à la Barque is situated 1 mile above Tadoussac on the same side of the river and provides limited but well sheltered anchorage for small craft.

Solution 235 Cap de la Boule, 3.5 miles above Tadoussac on the north shore, is a high rounded hill forming a steep headland. Cap de la Boule **light** (1785) is shown from a tower on the cape  $(48^{\circ}09'N, 69^{\circ}48'W)$ .

Overhead cables, with a minimum vertical clearance of 89 m or \*78 m under severe ice conditions, cross the river 0.5 mile west of Cap de la Boule.

Anse de Sable light (1786) is on the south shore of the river, approximately 2 miles west of Cap de la Boule (48°09′N, 69°51′W).

Three coves including Anse de Saint-Étienne, with a total width of 1 mile, are on the west shore of the river. Pointe de Saint-Étienne, the downstream end of these coves, is situated 3.1 miles above Anse de Sable light. There is anchorage in the bay, along the edge of the drying flat, with depths of 18 to 55 m with clay bottom.

39 **Pointe aux Crêpes** is situated NNE of Anse de Saint-Étienne. Pointe aux Crêpes **light** (1788) is shown from a tower on the point (48°13′N, 69°54′W).

Anse de Roche lies on the shore opposite to Pointe aux Crêpes. There is a public wharf 75 m long

# SACRÉ-COEUR (L'ANSE-DE-ROCHE AREA) (2005)



with a pierhead 31 m in length; there is a **ramp** and a landing pier adjacent to the wharf.

A marina (Club de Yacht de Sacré-Coeur) is located on the NE side of the hamlet L'Anse-de-Roche public wharf; for further information on facilities consult the Appendix. The marina is exposed to northwesterly winds. Therefore a floating breakwater is located at the NW end perpendicular to the wharf.

42 L'Anse-de-Roche private **light** (1789) is on the wharf (48°13′N, 69°53′W). **Anse à Pierrot light** (1787), in position (48°14′N, 69°54′W), is on the north shore 1.2 miles above the afore-mentioned wharf.

A radio **tower**, with an elevation of 30 m, is 0.3 mile SE of L'Anse-de-Roche wharf.

44 Overhead power cables, with a vertical clearance of 47 m or \*43 m under severe icing conditions, cross the river about 2 miles above Pointe aux Crêpes. The towers on both shores are marked with red lights. (See the CAP SAINTE-MARGUERITE CABLE — VERTICAL CLEARANCES diagram in the Appendices.)

146 Île Saint-Louis **light** (1790) is shown from a square tower on the north side of the island (48°15'N,  $70^{\circ}01'W$ ).

Les Îlets Rouges (La Petite Île and Île Saint-Barthélemy) are two steep-to islets situated on the north shore of the Fjord du Saguenay, near Anse Gagnon, 1 mile NW of Île Saint-Louis. There is anchorage for small craft NW of the east islet (Île Saint-Barthélemy) in 15 to 27 m of water.

Anse du Petit Saguenay lies on the south shore of the Saguenay, 3 miles above Île Saint-Louis. A public wharf with an outer face 44 m long is situated at the extremity of a 325 m long jetty, which is at the west entrance point of the cove. A floating dock, joined to a landing pier and a ramp, is located on the downstream side of the wharf.

49 **Pointe Claveau** is situated on the north shore of the Saguenay, 2.8 miles above Les Îlets Rouges. There is an area of **magnetic disturbance** in the vicinity of Pointe Claveau. Pointe Claveau **light** (1791) in on the point (48°16′N, 70°07′W).

Anse Saint-Jean lies on the south shore of the Saguenay with Pointe au Boeuf, its NW entrance point, 3 miles west of Pointe Claveau. There is a detached islet 0.2 mile SE of Pointe au Boeuf. A waterfall is visible in the spring or during heavy rain on the west side of the cove. In Anse Saint-Jean, off the drying flat, there is anchorage for small craft in 15 to 55 m of water with mud bottom.

Saint-Jean — population 1,309 — is situated on the south shore of the cove and is fringed with rocks forming a jetty with a landing pier. There is a ramp on the east side of the jetty.

#### PETIT-SAGUENAY (2005)



#### L'ANSE-SAINT-JEAN (2005)



52 A marina (Club Nautique de L'Anse-Saint-Jean) is located west of the jetty and floating docks are situated nearby. A floating breakwater, marked by a private light and two daybeacons, protects the floating docks. For further information on facilities consult the Appendix. An outfall pipe extends from the shore close west of the marina.

Anse de Tabatière **light** (1793), situated on the extremity of a point (48°16′N, 70°12′W), is approximately 0.5 mile above and on the same side as Anse Saint-Jean.

of 61 m or \*50 m under severe ice conditions, cross the river just upstream of the Anse de Tabatière light.

Chart 1202

55 Cap Éternité, on the south side of the river, 4 miles above the Anse de Tabatière light, is the SE entrance point of **Baie Éternité**. There is good anchorage near the head of the bay, on the SW side in 8 to 30 fm (15 to 55 m) of water with mud bottom; there are also **mooring buoys**.

Floating docks, 80 feet (24 m) long and 20 feet (6 m) wide, are located on the NW side of Baie Éternité at its SW extremity and near the mouth of Rivière Éternité. One side of the floating docks is reserved for excursion boats while the other sides are available for boats on short visits.

#### SAINTE-ROSE-DU-NORD (2005)



Cap Trinité is the NW entrance point of Baie Éternité and it has the appearance of three steps when seen from upstream or downstream. A statue, 32 feet (10 m) high, is erected on the lowest step, approximately 400 feet (122 m) in elevation. A cross stands on the next step, about 700 feet (213 m) in elevation. The cape rises to an elevation of 1,500 feet (457 m).

La Niche is a conspicuous cavity in the cliffs situated on the south shore 1.5 miles above Cap Trinité.

Baie Trinité **light** (1794) is situated on the north shore opposite La Niche (48°21'N, 70°21′W). There is no anchorage in **Anse des Fortin** and **Baie** Trinité as both have deep water and are exposed. There is a local magnetic disturbance in the vicinity of the light.

The municipality of Saint-Basile-de-Tableau is on the north shore 5 miles upstream of Baie Trinité Light; there is a chapel. Le Tableau is a conspicuous rocky cliff situated on the south shore opposite the municipality.

Pointe Rouge (Cap Rouge) is a conspicuous point on the north shore of the river, 2.7 miles west of Saint-Basile-de-Tableau. Cap Rouge light (1795) is shown from a tower on the point  $(48^{\circ}22'N, 70^{\circ}32'W)$ .

The municipality of Sainte-Rose-du-Nord, with a population of 423, lies along the shores of **Anse Théophile** 2.2 miles above Pointe Rouge. A church stands near the shore. South of the church, there is a public wharf 253 feet (77 m) long, with a pierhead 40 feet (12 m) in length. There is a conspicuous rocky cliff situated between Anse Théophile and Anse à Cléophe (Anse Xavier).

A marina (Halte Nautique Sainte-Rosedu-Nord) is situated just north of the wharf; there is a 128 feet (39 m) long floating dock — used as a small craft landing pier — and a ramp at the marina. For further information on facilities, consult the Appendix.

Anse à la Croix is situated on the south shore of the river, 3.5 miles above Anse aux Érables. There is a local **magnetic disturbance** in the vicinity of Anse à la Croix.

Cap à l'Est lies on the north shore approximately 4.7 miles above Sainte-Rose-du-Nord. Cap de l'Est **light** (1798) is on the cape  $(48^{\circ}23'N, 70^{\circ}42'W)$ . The Saguenay—St. Lawrence Marine Park, committed to the protection and development of marine resources, extends downstream of Cap à l'Est.

#### Baie des Ha! Ha!

General Information. — Baie des Ha! Ha! is a deep natural harbour 6 miles long. Four rivers empty into the bay at its SW extremity. The harbour is open year round with berths for a considerable number of vessels, but it is exposed to easterly winds. Beginning at **Pointe du Fort**, situated 3 miles SW of Cap de l'Est, the land surrounding the bay is mostly cultivated. There is a sawmill 0.4 mile above Pointe du Fort. The residential district of La Baie, part of the city of Saguenay, lies at the WSW extremity of the bay. La Baie includes the former municipalities of Port-Alfred, Bagotville

and **Grande-Baie**. The aluminum manufacturing plant *Alcan* is located at La Baie. At Grande-Baie there is a church with a spire and a wharf. The wharf is rock-filled on its east and west faces which forms a jetty that ends with an outer face 66 feet (20 m) long and drying completely.

The harbour facilities of Baie des Ha! Ha! are administered by Port Saguenay: Port Saguenay, 6600 Quai-Marcel-Dionne Rd, La Baie, Quebec, G7B 3N9; telephone: 418-697-0250.

In 2005 4.7 M tonnes of cargo, such as bulk cargo (alumina and bauxite) and aluminum, were handled at the facilities of Baie des Ha! Ha!.



There is an area of local magnetic disturbance on the north side of Baie des Ha! Ha!

Ice. — The average thickness of the smooth shore-71 fast ice is 33 in (83 cm) with a record maximum thickness in 1972 of 40 in (102 cm). Freeze-up usually occurs at the beginning of December and the bay is completely ice covered around the middle of the month. Break-up begins during the last week of March with the bay clearing of ice about mid-April. One to four week variations in break-up and freeze-up can occur.

Pilotage is compulsory. Inbound vessels are boarded by pilots at Les Escoumins pilot station (Anse aux Basques; 48°19'N, 69°25'W), for the passage to La Baie. A vessel, with a minimum deadweight tonnage of 50,000 t, arriving or departing, is required to have a harbour pilot onboard; however, any vessel can request the services of a harbour pilot.

The master of a ship that is to depart Port Saguenay must give a first notice of departure 12 hours before the estimated time of departure (ETD) to the pilot dispatch center and a final notice confirming or correcting the EDT 6 hours before the EDT. These notices are given by calling the pilot dispatch center at: 1-800-361-0747 or 1-866-674-2752. The master of a ship that is to make a movage within Port Saguenay must give notice 15 minutes to the MCTS prior to movage. For further information concerning pilotage, consult the Annual Edition of Notices to Mariners. Arrival Information. — Baie des Ha! Ha! is a customs port of entry but not a quarantine station; however, Deratting Certificate Extensions or Deratting Exemption Certificates can be issued by the customs officer. For details on the Quarantine Regulations consult ATL 100 — General *Information*. The fumigation of vessels is however within the jurisdiction of the Department of Agriculture and Agri-Food. **Regulations**. — Baie des Ha! Ha! berths are under the control of Port Saguenay. Under the Canada Marine Act,

vessels manoeuvring or otherwise underway in the Port of

Saguenay, and also while at a berth or at anchor, are subject

to the Port Authorities Operations Regulations. Mariners

may obtain a copy of the regulations from the Saguenay Port Authority.

Regulations require that no vessel shall move in the port at a speed that may endanger life or property. Saguenay Port Authority has full authority over vessels in the port and may order vessels to move, to use tugs, to berth or anchor in locations in which it designates. Vessels must inform Saguenay Port Authority in advance of their intention to berth in the port.

77 Vessels are regulated with respect to cargo-handling operations including the usage of equipment and lighting in these operations. Also included are instructions for reporting in the event of accidents, cargo or gear lost overboard and safety requirements.

Specific vessel regulations are to be observed for carriage and handling of explosives and dangerous goods, as well as fire prevention.

All vessels proceeding into Baie des Ha! Ha!, west of Pointe du Fort, shall monitor VHF channel 9 (156.45 MHz) in accordance with the MCTS system. Berthing instructions are given on this channel.

The Alcan Company has its own specific regulations 80 for vessels docking at Duncan and Powell wharves.

Port-Alfred private leading lights are in line bearing 262° and lead to Duncan and Powell wharves. The lights (1799.2, 1799.3) are each shown from a mast situated on buildings (48°20'N, 70°52'W) and are visible only when in alignment.



Bagotville wharf **light** (1799.4) is on a dolphin 82 situated just SE of the wharf (48°21'N, 70°53'W).



A private light is shown from each of the outer corners of Powell wharf as well as at the outer end of Duncan wharf.

84 Landmarks. — • A church with a spire at Port-Alfred 0.5 mile WSW of the above-mentioned wharf. • The hospital situated 0.2 mile west of the Bagotville public wharf. • A church with a spire at Bagotville approximately 0.3 mile SW of the same wharf.



Vessels awaiting berths can anchor off Anse à Philippe (48°21'N, 70°53'W).



A grovne, submerged at high water during large tides, lies at the mouth of Rivière à Mars north of the Duncan wharf. An outfall pipe extends 755 feet (230 m) offshore, south of the Powell wharf, immediately south of a wharf in ruins.



Three private lights are situated on the groyne 87 located at the mouth of Rivière à Mars.



At La Baie, Powell and Duncan wharves are operated by Alcan. All of these wharves are built on piles and berthing is difficult with NE winds. The following table shows the characteristics of these wharves.

#### **LA BAIE** (2005)



In the residential district of Bagotville, there is an L-shaped public **wharf** being used as a terminal for cruise ships. The outer end, on pilings, has a length of 656 feet (200 m) which is terminated at each end by a dolphin, connected by causeways. The **floating docks** situated on the west side of the wharf are used by excursion boats; fuelling and septic tank pumping facilities are also available. In 2003, the small craft basin was dredged to a depth of 9.5 feet (2.9 m). A **ramp** is adjacent to the wharf. Two private **lights** are located on the west end of the longest pontoon.

90 A marina (Marina de la ville de La Baie) is located in Anse à Benjamin, 0.8 mile NE of Bagotville wharf; there are a series of floating docks and a ramp. For further information on facilities consult the Appendix. A water intake is located immediately west of the floating wharves.

91 **Supplies.** — Deck and engine stores are available; deliveries of fuels, diesel and other liquid fuels can be made by tanker truck. Fresh water and a variety of provisions are also available.

Harbour Facilities. — The service of linesmen for docking, departing, or for any vessel movement is provided by the *Alcan* Company.

Mobile **cranes** of various capacities are available with advance notice. There are warehouses for bauxite, silos for alumina and open spaces for coke, situated near the private wharves. The wharves are fitted with oil and water pipelines, power and telephone cables; they also have railway connections. Minor ship repairs can be made in local machine shops.

Tugs are mandatory for all vessels of more than 3,000 GWT that are docking or shifting at the Duncan wharf,

Table 4.2 La Baie: Wharves and Facilities

Berth	Length	Depth †	Remarks
	m	m	
Duncan Wharf			
1 (Western half)	192	11.9	Unloading dry bulk cargo (450 t/h); Mobile Crane: 10 t; Railway
2 (Eastern half)	194	11.9	Unloading dry bulk cargo (2,000 t/h); Railway
Powell Wharf			
1 (Southern side)	173	10.0	Western half; General cargo
2 (Southern side)	173	11.0	Eastern half; General cargo; Two cranes: 5 t each; Shed: 4,633 m <sup>2</sup>
3 (Pierhead)	67	10.1	Liquid Bulk Cargo; Bunker and caustic soda pumping stations
4 (Northern side)	147	11.0	Liquid Bulk Cargo; Two bunker pumping stations and one caustic soda pumping station Unloading fuel oil

<sup>†</sup> Depth below chart datum

<sup>\*</sup> Depth no longer maitained by dredging since 1988

# St. Lawrence River — Île Verte to Québec and Fjord du Saguenay

and for all tankers of more than 5,000 GWT docking or shifting at the Powell wharf. Furthermore, regardless of the vessel's tonnage, the port's management may impose, at any given time, the use of tugs. *Alcan* operates two tugs, one 3000 HP, the other 2400 HP.

Railway connects La Baie to Arvida, where it joins the CN Railway. The provincial roadway system links La Baie with major cities. Bagotville (La Baie) has flights to Québec City and Montréal.

# Cap à l'Est to Chicoutimi

Charts 1202, 1201

#### Port Saguenay

96 **General.** — **Port Saguenay**, administered by the *Saguenay Port Authority*, comprises the waters of the Saguenay above **Cap à l'Ouest** (48°22′N, 70°45′W) to below the downstream bridge at Chicoutimi. The channel above the bridge is very narrow and shallow. Port Saguenay includes four harbour operation sites.

97 The Fjord du Saguenay up to Grande-Anse Marine Terminal is open year-round; Canadian Coast Guard icebreakers ensure winter access. **Pilotage** is compulsory; consult the text that refers to pilotage in the section of Baie des Ha! Ha! In 2005, 311,000 tonnes of general cargo such as pulp and paper, lumber, liquid and solid bulk were handled.

98 The large city of Saguenay — with a population of 150,750 — was created by the amalgamation of surrounding municipalities. The residential district of **Chicoutimi** is situated approximately 15 miles above Cap à l'Ouest. Agriculture, lumber, pulp and paper, and aluminum industries are predominant in the surrounding area.

99 Arrival Information. — Granse-Anse Marine Terminal is a customs port of entry but not a quarantine station; however, Deratting Certificate Extensions or Deratting Exemption Certificates can be issued by the customs officer. For details on the *Quarantine Regulations* consult *ATL 100* — *General Information*. The fumigation of vessels is however within the jurisdiction of the Department of Agriculture and Agri-Food.

100 **Regulations**. — The applicable Regulations are the same as mentioned earlier for Baie des Ha! Ha!

Additionally, vessels manoeuvring or otherwise underway in the harbour shall at all times be under the orders of the *Marine Communications and Traffic Services (MCTS)*. There is a speed limit of 7 knots within 2 miles radius of Port Saguenay property.

Except for an emergency anchorage, anchoring within the port limits is prohibited without the permission of the harbour master, and then only at the assigned location.

Chart 1202

Pointe aux Pins is the southern extremity of a high, rocky headland projecting from the north shore of the Saguenay. Pointe aux Pins **light** (1799.5) is on the point (48°25′N, 70°50′W); it is shown from a tower with a fluorescent-orange daymark.

Jaseux (48°25'N, 70°49'W) gives access to the Parc regional du Cap-Jaseux. A pontoon is marked by a privately maintained **light**.

La Grande Anse is situated on the south side of Fjord du Saguenay opposite Pointe aux Pins; it has deep water close to shore and is relatively well sheltered from prevailing winds.

is 938 feet (286 m) long and it is marked by private **lights** at its extremities. Port Saguenay operates this terminal and its characteristics are described later in the harbour facilities table. There are storage tanks close above the wharf.

Pilotage is compulsory. A vessel, with a minimum deadweight tonnage of 17,500 tonnes, docking at the Grande-Anse wharf, is required to have a harbour pilot onboard; however, any vessel can request the services of a harbour pilot.

The municipality of **Saint-Fulgence**, with a population of 2237, is situated on the north shore of the Saguenay, 3 miles above Pointe aux Pins. The municipality is at the base of **Cap de la Mer**. A **ramp** is located just NE of Cap de la Mer. An **outfall pipe**, 250 m long, extends from the shore 0.7 mile east of Cap de la Mer. A **crib**, drying at 1.4 m, lies at the outer end of the outfall pipe. The ruins of a submerged **crib** lie 0.6 mile SE of Cap de la Mer.

There is a MCTS calling-in-point 1.8 miles west of Pointe aux Pins.

110 A **spoil ground** area is located on the north side of the channel, 1.2 miles SE of Cap de la Mer. Mariners should not navigate in this area.

There is good **anchorage** in depths of 30 m or less, on the north side of the river, between Pointe aux Pins and a position east of the spoil ground.

Chart 1201

The natural deepwater channel of the river ends off Saint-Fulgence, 2 miles above Pointe aux Pins. From this point the **channel** becomes narrow and shallow and is no longer maintained by dredging; it is marked by

#### **GRANDE-ANSE MARINE TERMINAL** (2005)



**leading lights** and **buoys**. The channel courses are indicated on the chart.

Above Saint-Fulgence, the Saguenay assumes the usual character of a river with drying mud and sand flats and **shoals** with large boulders on both sides; the water is fresh at low water.

113.1 There is a migratory bird sanctuary (Ministère du Développement durable, de l'Environnement et des Parcs du Québec) in the area of Battures de Saint-Fulgence; access regulations apply to this protected area.

114 The channel from Saint-Fulgence to the area adjacent to the Chicoutimi wharf is subject to **silting**. Depths may be less than shown on the chart.

Poste-Saint-Martin leading lights (1801, 1802) are in line bearing 287 ½°. Each light is shown from a tower with a fluorescent-orange daymark and black stripe; the lights are on both shores of the Saguenay River (48°27′N, 70°59′W), approximately 3 miles above Saint-Fulgence. These lights are visible only when in alignment.

Rivière Valin **leading lights** (1805, 1806) are in line bearing 314°. Each light is shown from a tower with a fluorescent-red daymark and black stripe, situated on the north shore close east of the mouth of **Rivière Valin** (48°28′N, 70°59′W). These lights are visible only when in alignment.

are in line bearing 283½°. Each light is shown from a tower with a fluorescent-orange daymark and black stripe, situated on the north shore, close east of the mouth of **Rivière** 

Caribou  $(48^{\circ}27'N, 71^{\circ}01'W)$ . These lights are visible only when in alignment.

118 An oil terminal, completely dismantled in 2008, is located on the south shore of the river, immediately east of **Pointe à l'Îlet** (48°27′N, 70°59′W). There are storage tanks SSE of Pointe à l'Îlet.

Simard **leading lights** (1811, 1812) are in line bearing 256°. Each light is shown from a tower with a fluorescent-orange daymark and black stripe, situated on the north shore, 0.5 mile SW of the mouth of Rivière Caribou (48°27′N, 71°01′W). The rear light is visible only when in alignment.

121 Rivière-du-Moulin Lower **leading lights** (1814, 1815) are in line bearing 215°. The front light is shown from a tower with a fluorescent-orange daymark and black stripe, situated on the south shore near the residential district of **Rivière-du-Moulin** (48°26′N, 71°02′W). The rear light is shown from a tower with a fluorescent-orange daymark.

Monument Price white **sector light** (1822) is the route to follow. The white sector covers an arc of 20 minutes, centred on the bearing of 232°. The light is shown from a tower situated on the south shore, about 0.4 mile west of the entrance to Rivière du Moulin (48°26′N, 71°03′W).

lights (1817, 1818) are in line bearing 081½°. The front light, visible only when in alignment, is shown from a tower with a fluorescent-orange daymark, situated on the south shore near Rivière-du-Moulin. The rear light, with a similar

Table 4.3 Port Saguenay: Wharves and Facilities

Berth	Length	Depth †	Remarks
	ft (m)	ft (m)	
Grande Anse Term	inal		
1 (East)	469 (143)	45 (13.7)	General cargo. Open space: 7.1 ha (71 000 m <sup>2</sup> ). Water and electricity.
2 (West)	469 (143)	45 (13.7)	General cargo. Shed area: 5 715 m <sup>2</sup> . Water and electricity.
Vieux-Port de Chico	outimi		
	2750 (838)	* 27 to 29 (8.2 to 8.8)	Naval Reserve and tour boats.

<sup>†</sup> Depths are referred to chart datum.

daymark, is shown from the same structure as the rear light of Rivière-du-Moulin Lower leading light (1815).

124 **Landmarks**. — • A chimney is situated 785 m SE of Club de Yacht de Chicoutimi. • A church with a spire is situated 975 m to the east of the same Yacht Club.

125 **Tides and Tidal Streams**. — As Chicoutimi is on the river, 8 miles above the head of the Fjord du Saguenay (Cap de la Mer), the tidal range is reduced somewhat by the river slope, especially during the freshet months, which are usually from April to the end of July. During this period, there may be a **strong seaward flow of water**, which reinforces the ebb tidal stream and can at times overcome the flood tidal stream.

126 At Chicoutimi, the rate of the **ebb stream** depends upon whether the flood gates above are opened or closed. It has been reported that during the freshet there is no **flood stream**, and the maximum **ebb rate** is 4 knots.



127 An **outfall pipe** extends off the south shore approximately 1 mile SW of Pointe à l'Îlet.

128 Chicoutimi Old Port **wharf** runs parallel to the Saguenay south shore and is located at the head of the city, 1 mile west of Rivière du Moulin. A fountain emerges from the water near the west extremity of the wharf. A division of Canada's Naval Reserve is located in the area.

129 **Bridges**. — At Chicoutimi, two bridges span the Saguenay River close above the Chicoutimi wharf. Approximately 244 m above this wharf, the first **bridge**, with a vertical clearance of 3.1 m, crosses from Chicoutimi to Chicoutimi-Nord; private air obstruction **lights** are shown from the bridge span. A **crib** in ruins is just above and below the bridge.

130 Close above the afore-mentioned bridge, there is a second **bridge**. It is a fixed highway bridge which stands on six piers 73 m apart. The minimum vertical clearance under the centre span of the bridge is 7.8 m. Above these two bridges the river channel is suitable only for small craft; local knowledge of the channel is essential for safe navigation. Further upstream, navigation is no longer possible due to the Shipshaw Hydro-Power Dam facilities.

The following table shows the characteristics of the **wharves** of Port Saguenay; consult the caution note previously mentioned concerning silting in the harbour.

132 A marina (Club de Yacht de Chicoutimi) is located on the east end of Chicoutimi wharf. In addition to the floating docks, the marina has a ramp. For further information on facilities consult the Appendix.

- Supplies. Deliveries of fuels, diesel and other liquid fuels can be made by tanker truck. A variety of provisions and stores can be obtained in town. Water supply is available at the Grande-Anse Marine Terminal.
- 134 **Harbour Services**. Boatmen are available to assist vessels in securing at the wharf. Various types of cranes can be rented. Minor ship repairs can be carried out. Tugs are available from La Baie as required.
- Small Craft Repairs. A small craft shipyard (Centre du Navigateur Marc Perron) is situated on the south shore of the river, below Poste Saint-Martin front leading light. The shipyard, with a maximum length of 42 feet (12.8 m) and a maximum width of 14 feet (4.3 m), carries out small craft repairs; it has a slipway, a ramp and a boat lift with a lifting capacity of 13 t.

136 **Communications**. — Provincial roads link Chicoutimi with major cities.

<sup>\*</sup> Depths not maintained by dredging since 1988.

# Sail Plan

Adapted from Transport Canada Publication TP 511E.

Fill out a sail plan for every boating trip you take and file it with a responsible person. Upon arrival at your destination, be sure to close (or deactivate) the sail plan. Forgetting to do so can result in an unwarranted search for you.

Sail Plan	
Owner Information	
Name:	
Address:	
Telephone Number:	Emergency Contact Number:
<b>Boat Information</b>	
Boat Name:	Licence or
	Registration Number:
	Length:Type:
	Deck:Cabin:
Engine Type:	Distinguishing Features:
Communications	
	HF:  VHF:  MF:  Number:
MMSI (Maritime Mobile Service Identity)	Number:
MMSI (Maritime Mobile Service Identity) Natellite or Cellular Telephone Number: _ Safety Equipment on Board	Number:
MMSI (Maritime Mobile Service Identity) Natellite or Cellular Telephone Number: _	Number:
MMSI (Maritime Mobile Service Identity) Note Satellite or Cellular Telephone Number:	Number:  Dinghy or Small Boat
MMSI (Maritime Mobile Service Identity) Natellite or Cellular Telephone Number: _  Safety Equipment on Board  Lifejackets and PFD's (include number):  Liferafts (include type and colour):  Flares (include number and type):	Number:  Dinghy or Small Boat  (include colour):
MMSI (Maritime Mobile Service Identity) Natellite or Cellular Telephone Number: _  Safety Equipment on Board  Lifejackets and PFD's (include number):  Liferafts (include type and colour):  Flares (include number and type):	Number:
MMSI (Maritime Mobile Service Identity) Natellite or Cellular Telephone Number: _  Safety Equipment on Board  Lifejackets and PFD's (include number):  Liferafts (include type and colour):  Flares (include number and type):	Number:  Dinghy or Small Boat  (include colour):
MMSI (Maritime Mobile Service Identity) Natellite or Cellular Telephone Number:  Safety Equipment on Board  Lifejackets and PFD's (include number):  Liferafts (include type and colour):  Flares (include number and type):  Other Safety Equipment:  Trip Details — Update These Defaults	Dinghy or Small Boat (include colour):
MMSI (Maritime Mobile Service Identity) Natellite or Cellular Telephone Number:  Safety Equipment on Board  Lifejackets and PFD's (include number):  Liferafts (include type and colour):  Flares (include number and type):  Other Safety Equipment:  Trip Details — Update These Details of Departure:	Dinghy or Small Boat (include colour):tails Every Trip Time of Departure:
MMSI (Maritime Mobile Service Identity) Natellite or Cellular Telephone Number:  Safety Equipment on Board  Lifejackets and PFD's (include number):  Liferafts (include type and colour):  Flares (include number and type):  Other Safety Equipment:  Trip Details — Update These Details of Departure:	Dinghy or Small Boat (include colour):  tails Every Trip  Time of Departure: Heading To:
MMSI (Maritime Mobile Service Identity) Natellite or Cellular Telephone Number:  Safety Equipment on Board  Lifejackets and PFD's (include number):  Liferafts (include type and colour):  Flares (include number and type):  Other Safety Equipment:  Trip Details — Update These Details of Departure:  Leaving From:  Proposed Route:  Stopover Points (include date and time):	Dinghy or Small Boat (include colour):  tails Every Trip  Time of Departure: Heading To:

The responsible person should contact the nearest Joint Rescue Coordination Centre (JRCC) or Maritime Rescue Sub-Centre (MRSC) if the vessel becomes overdue.

Act smart and call early in case of emergency. The sooner you call, the sooner help will arrive.

# JRCC Victoria (British Columbia and Yukon) 1-800-567-5111

+1-250-413-8933 (Satellite, Local or out of area)

# 727 (Cellular)

+1-250-413-8932 (fax)

jrccvictoria@sarnet.dnd.ca (Email)

# JRCC Trenton (Great Lakes and Arctic) 1-800-267-7270

+1-613-965-3870 (Satellite, Local or Out of Area)

+1-613-965-7279 (fax)

jrcctrenton@sarnet.dnd.ca (Email)

# MRSC Québec (Quebec Region) 1-800-463-4393

+1-418-648-3599 (Satellite, Local or out of area)

+1-418-648-3614 (fax)

mrscqbc@dfo-mpo.gc.ca (Email)

# JRCC Halifax (Maritimes Region) 1-800-565-1582

+1-902-427-8200 (Satellite, Local or out of area)

+1-902-427-2114 (fax)

<u>ircchalifax@sarnet.dnd.ca</u> (Email)

# MRSC St. John's (Newfoundland and Labrador Region) 1-800-563-2444

+1-709-772-5151 (Satellite, Local or out of area)

+1-709-772-2224 (fax)

mrscsj@sarnet.dnd.ca (Email)

# MCTS Sail Plan Service

Marine Communications and Traffic Services Centres provide a sail plan processing and alerting service. Mariners are encouraged to file Sail Plans with a responsible person. In circumstances where this is not possible, Sail Plans may be filed with any MCTS Centre by telephone or marine radio only. Should a vessel on a Sail Plan fail to arrive at its destination as expected, procedures will be initiated which may escalate to a full search and rescue effort. Participation in this program is voluntary. See Canadian Radio Aids to Marine Navigation.

# Saguenay—St. Lawrence Marine Park

#### The Park

The Department of Canadian Heritage (Parks Canada), in conjunction with Ministère de l'Environnement et de la Faune du Québec, has created the first park committed to the conservation of the marine environment in the province of Quebec. The Saguenay—St. Lawrence Marine Park (SSLMP) will benefit present and future generations by offering a greater degree of protection to the marine ecosystem of a representative portion of the Saguenay Fjord and the St. Lawrence estuary, while also encouraging development. The park includes the waters of the Saguenay River downstream from Cap de l'Est and also the northern half of the St. Lawrence Estuary — the upstream and downstream limits are Gros Cap à l'Aigle and Les Escoumins wharf, respectively — covering a total area of 1,138 km².

#### **Use of Marine Facilities**

In the park, various private and public services and facilities such as marinas, wharves, mooring buoys and a launching ramp, etc. are available for small craft operators; inquiries should be made to the appropriate authorities. Parks Canada manages the facilities at the wharf and the floating dock located in Baie Sainte-Catherine. The facilities are used for passengers to board and leave a vessel. The floating dock can be accessed by small craft for a maximum period of 15 minutes. The wharf face is used for commercial traffic only and all other sides of the wharf are prohibited for berthing except in case of an emergency.

#### **Summary of the Regulations**

The enforcement of regulations for the SSLMP or its periphery is summarized below. For more information on regulation implementation please contact the Park staff.

#### Transportation, Navigation and Aids to Navigation

As within all canadian navigable waters, transportation and navigation in the park are regulated by the *Canada Shipping Act*. Therefore, mariners must comply with aids to navigation specifically related to the Saguenay—St. Lawrence Marine Park: buoys, beacons, lights, signs or other aids which are provided for the purpose of safety, transportation, navigation and conservation of resources. In particular, mariners must always respect the maximum speed of 25 knots when proceeding in the protected area of the marine park.

#### **Islands**

The park environment and its periphery is strewn with islands and islets owned by various organizations. Several islands are bird sanctuaries, wildlife reserves, or areas that are safeguarded by provincial and federal governments for the conservation of wildlife and cultural resources. Although there are ground facilities, access to these islands is restricted and mariners wishing to visit must obtain information from the responsible organizations.

### **Hunting and Fishing**

Under provisions of federal or provincial laws, hunting and recreational or commercial fishing are permitted only in designated areas of the park; seasonal restrictions apply.

### **Marine Mammals**

The marine park has an important concentration of several species of marine mammals. All mariners must comply with the Marine Activities in the Saguenay—St. Lawrence Marine Park Regulations and follow the guidelines. These regulations are a means to oversee the marine activities, of which recreational navigation, to ensure a sufficient protection of the whales. Specifically, when observing marine mammals, the speed must be reduced gradually to a complete stop; it is forbidden to come within 200 metres of a marine animal and less than 400 metres of an endangered species, such as the beluga and the blue whale. The land sites allow the observation of marine mammals, therefore small craft operators are requested to navigate at least one nautical mile (1,852 m) off Cap de Bon-Désir and more than 0,22 nautical mile (400 m) off Pointe-Noire. In addition, just off the area between Grandes-Bergeronnes and Tadoussac, there are large concentrations of cetaceans and conditions of navigation are sometimes difficult. Therefore, mariners are requested to navigate with caution in order to avoid the risk of collision with tour boats.

### **Scuba Diving**

Scuba Diving is permitted in the marine park. Divers are requested to comply with the safety standards governing this activity and to safeguard the conservation of the seafloor and all natural and cultural submerged resources. Small craft operators must be vigilant in the coastal area between Les Escoumins and Cap de Bon-Désir, as it is the area most frequented by divers. In addition, small craft must keep at least 30 m off Diving buoys or vessels showing appropriate signal flags (red and white or blue and white) indicating that divers are underwater.

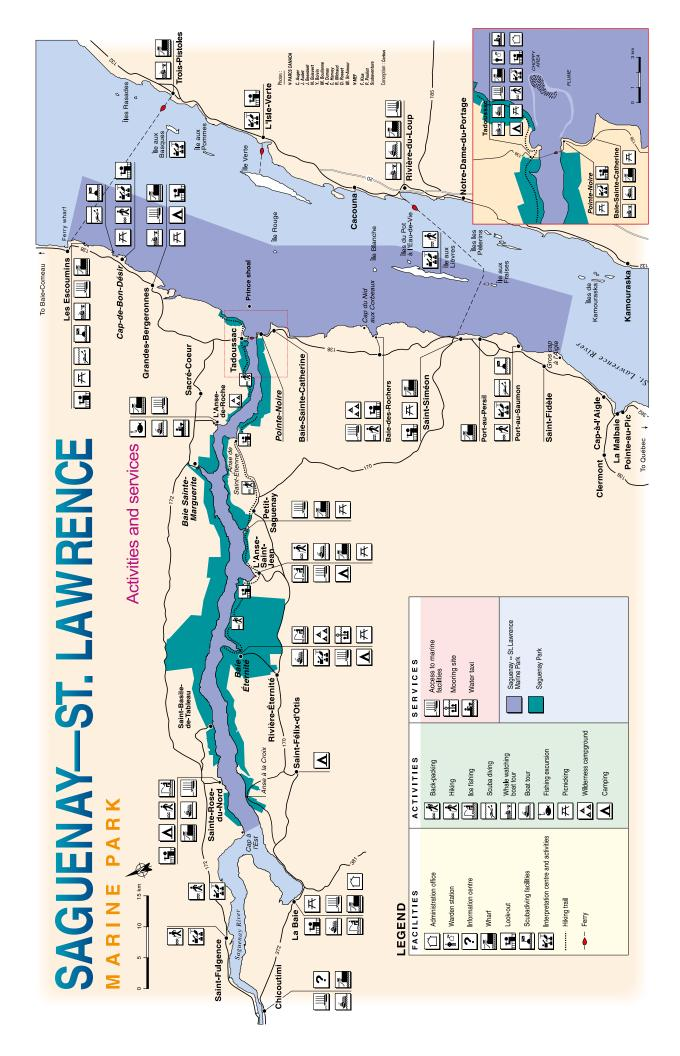
### **Natural Resources Conservation**

Mariners can participate and aid the efforts of conservation and protection of natural resources by respecting park regulations. Mariners who witness incidents or illegal activities such as poaching, grounding, oil spills, etc. should report them to the appropriate authorities or contact the Saguenay—St. Lawrence Marine Park Authorities.

### **Information**

More information is available at the marine park sites during the summer or by contacting the Administration Office at 182 de l'Église St., Tadoussac, P.Q., G0T 2A0, tel. (418) 235-4703, fax: (418) 235-4686.

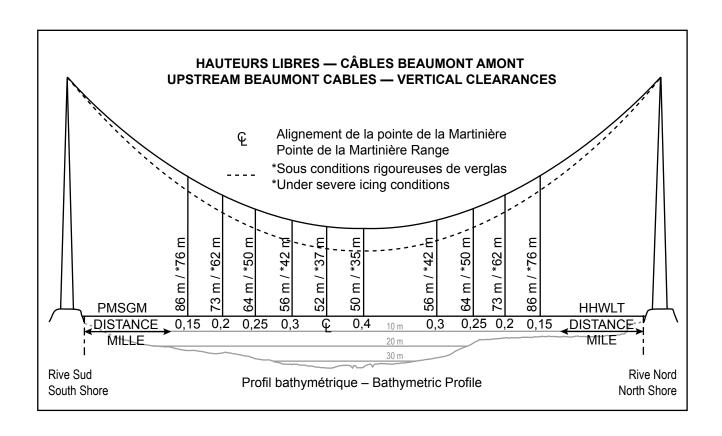
# **APPENDICES**

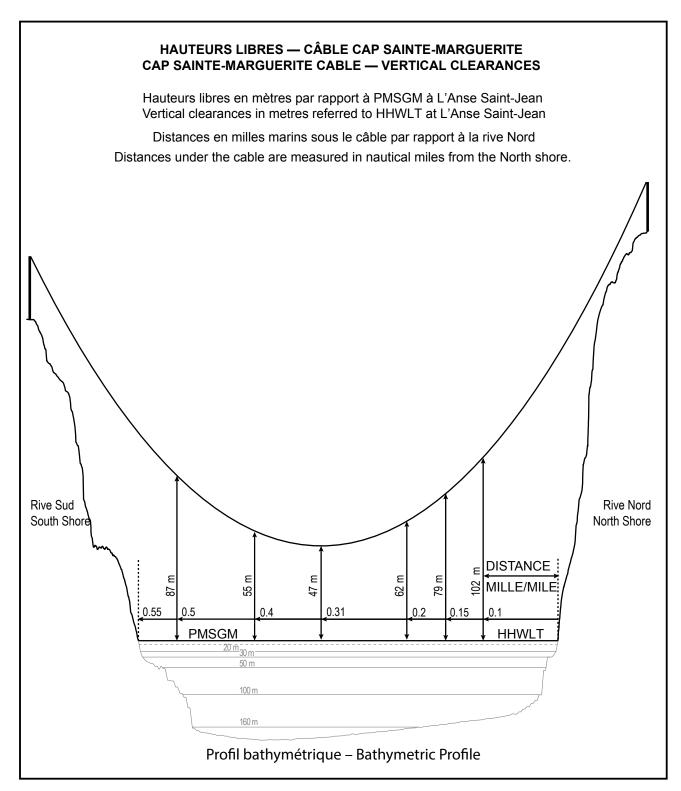


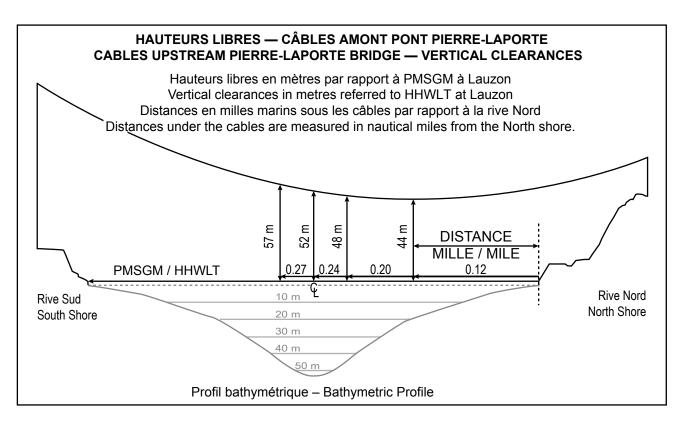
Tidal Currents Table

Location	Position	Port of reference	Turn to flood	Turn to ebb	Duration of flood	Duration of ebb
			h:min	h:min	h:min	h:min
Île Rouge (downstream)	48°07.2'N; 069°35.1'W	Pointe-au-Père	2:00 after LW	1:30 after HW	5:30	6:55
Île Rouge (upstream)	48°03.1'N; 069°36.7'W	Pointe-au-Père	3:00 before HW	1:40 after HW	4:50	7:35
Passe de l'Île aux Lièvres	47°47.2'N; 069°47.2'W	Pointe-au-Père	2:00 after LW	3:00 before LW	7:10	5:15
Cap aux Oies	47°28.6'N; 070°13.5'W	Pointe-au-Père	1:30 before HW	2:40 after HW	4:25	8:00
Saint-Joseph-de la-Rive	47°26.1'N; 070°24.1'W	Pointe-au-Père	2:00 before HW	3:00 before LW	5:20	7:05
Baie Saint-Paul	47°24.4'N; 070°27.3'W	Pointe-au-Père	1:40 before HW	2:30 before LW	5:20	7:05
Traverse de Saint-Roch	47°21.9'N; 070°15.0'W	Pointe-au-Père	2:40 before HW	2:30 before LW	6:20	6:05
Traverse du Nord	47°04.4'N; 070°43.8'W	Québec	0:20 before HW	0:10 before LW	5:15	7:10
Pont de Québec	46°44.7'N; 071°17.4'W	Québec	3:00 before HW	1:20 after HW	4:30	7:55

For more information, consult the Atlas of Tidal Currents — St. Lawrence Estuary, from Cap de Bon-Désir to Trois-Rivières.







### UNDER-KEEL CLEARANCE

### ST. LAWRENCE RIVER, BELOW QUÉBEC (Traverse du Nord)

For the purpose of promoting safe and efficient navigation, and environmental protection, the marine traffic regulator (MTR) is empowered by the Canada Shipping Act of 2001 (art. 126), in certain circumstances, to issue traffic directions to a ship. Within the exercise of their powers, MTRs will consider the under-keel clearance of the vessels transiting below Québec (Traverse du Nord). Marine Communications and Traffic Services will determine the under-keel clearance by way of the parameters reproduced in the table below:

Vessel Beam			Ve	essel's speed not	exceeding (knots	s)		
not exceeding (metres)	7	8	9	10	11	12	13	14
	Requ	ired under-keel cl	earance (metres;	this includes the	estimated squat	and the manoeuvr	ability/safety mar	gin)
31 m	0.86	0.95	1.06	1.17	1.38	1.60	1.84	2.09
34	0.87	0.97	1.08	1.20	1.41	1.64	1.89	2.15
37	0.89	0.98	1.10	1.22	1.44	1.68	1.93	2.20
40	0.90	1.00	1.11	1.25	1.47	1.72	1.97	2.25
43	0.91	1.01	1.13	1.27	1.50	1.75	2.01	2.29
46	0.92	1.03	1.15	1.29	1.53	1.78	2.05	2.34
49	0.93	1.04	1.17	1.32	1.56	1.81	2.09	2.38
52	0.94	1.05	1.18	1.34	1.58	1.85	2.13	2.42
				Estimated sq	uat (metres)			
31 m	0.25	0.34	0.45	0.56	0.70	0.84	1.00	1.18
34	0.27	0.36	0.47	0.59	0.73	0.88	1.05	1.23
37	0.28	0.37	0.49	0.62	0.76	0.92	1.09	1.28
40	0.29	0.39	0.51	0.64	0.79	0.95	1.14	1.33
43	0.30	0.40	0.52	0.66	0.82	0.99	1.18	1.38
46	0.31	0.42	0.54	0.68	0.84	1.02	1.21	1.42
49	0.32	0.43	0.56	0.71	0.87	1.05	1.25	1.47
52	0.33	0.44	0.57	0.73	0.90	1.08	1.29	1.51
			Ma	noeuvrability/safe	ety margin (metre	s)		
	0.61	0.61	0.61	0.61	0.69	0.76	0.84	0.91

The above parameters are presented on the basis that the vessel's Master or Officer-in-charge has given consideration to other specific elements which may have an impact on under-keel clearance, some of which are: the accurate determination of water level (including tides) during vessel's transit; the vessel's speed; the wind and waves effects and the vessel's response to it; the estimation of the vessel's draught (changes in ballast); and any additional squat effects due to passing within close proximity to the bank of the channel or when overtaking another vessel. The vessel's Master or Officer-in-charge has the ultimate responsibility for the vessel's safety at all times.

Source: Canadian Coast Guard (TC-L95-134; AMA8035-10-1; Notice to Mariners No. 479, Bi-weekly Edition No. 17/1995)

### Table of marina facilities

	of	umber berth	Mooring buoy	Hoisting Co.	Mast stepp	Fuels	Launching rann	Repairs	Food supply	Restaurant	Drinking water	Electricity	ToiletIShower	Laundry	Sewage pump our	VHF Channels	Coast Guard AuxIII	ilian
Name and location	Telephone		<u> </u>	7	<u> </u>	7	7 ,	<u> </u>	7 ,	<u>'</u>	<u>'</u>			ldot	ightharpoonup	$oldsymbol{ol}}}}}}}}}}}}}}}}}}$		<u>~ /</u>
Club de Yacht Sacré-Coeur L'Anse-de-Roche	418-236-4325	15	2					•			•	•	•	T/S			68	
Club Nautique de Charlevoix Baie-Saint-Paul	418-435-6030	15	3				Del.	•	M/H		•	•		T/S			68	
Club Nautique Bergeronnes		25	٥٢											T/C			68	
Bergeronnes Le Havre de Berthier-sur-Mer	418-232-6692	35	25					•			•	•	•	T/S			00	
Berthier-sur-Mer	418-259-2953	82	15				G	•			•	•	•	T/S	•		68	•
Port de Refuge de Cap-à-l'Aigle							G/D							., .				
Cap-à-l'Aigle	418-665-3698	58	20				Р	•	М	•	•	•	•	T/S	•	•	68	
Club de Yacht de Chicoutimi	440 540 0704		40				0/5							T/0			00	
Chicoutimi Marina du Gros Cap	418-549-3794	50	10				G/D	•				•	•	T/S		•	68	
île Verte		13																
Club Nautique Anse Saint-Jean																		
L'Anse-St-Jean	418-272-2144	40	15					•			•	•	•	T/S	•		68	
Marina de la ville de La Baie	440 544 0004	70	45				0/0	_				_	_	T/0			00	
La Baie Parc Nautique Lévy	418-544-3801	70	15				G/D	•				•	•	T/S	•	•	68	•
Lévis	418-833-9421	165	10			•	G/D	•					•	T/S	•	•	68	•
Marina de Montmagny	410-000-5421	100	10				OID							1/0			00	
Montmagny	418-248-3181	28	2				G	•	M/H			•	•	T/S	•			
Marina de Petite-Rivière																		
Petite-Rivière-Saint-François	418-632-5783	13	6					•					•					
Marina du Vieux-Port de Québec Québec	418-648-2233	425	150		50 t		G/D	•	M/H				_	T/S			71	
Club Nautique de Rivière-du-Loup	410-040-2233	425	100		50 t	•	G/D	•	IVI/H	•	•	•	•	1/5	•	•	/ 1	
Rivière-du-Loup	418-862-1138	62	15			•	G/D	•	M/H	•		•	•	T/S	•	•	68	•
Parc nautique Saint-Jean-Port-Joli						_			,									
Saint-Jean-Port-Joli	418-598-7374	56	25					•		•		•	•	T/S	•		68	•
Club Nautique lle Bacchus																		
Saint-Laurent-de-l'Île-d'Orléans	418-828-9447	105	10				G/D	•		•		•	•	T/S	•	•	68	•
Marina Anse Saint-Michel Saint-Michel	418-884-3015	75	10			•	Del.	•		•	•	•	•	T/S			68	•
Marina de la Chaudière																		
Saint-Romuald	418-839-7939	65	10					•				•	•	T/S			68	
Club Nautique Saint-Siméon Saint-Siméon	418-638-2248	6	2				Del.	•	М	•				T/S	•			
Halte Nautique Sainte-Rose-du-Nord	410-030-2240	0					Del.		IVI					1/0				
Sainte-Rose-du-Nord	418-675-7630	16	6	•			Del.	•	М	•	•		•	Т			68	
Yacht Club de Québec																		
Sillery	418-681-4617	350	150	•		•	G/D	•	M/H	•	•	•	•	T/S	•	•	68	•
Club Nautique de Tadoussac	440 005 4555	0.5	45				0/0							T/0			00	
Tadoussac	418-235-4585	95	45		Госол		G/D	•	Nonhi	•	•	•	•	T/S	•	<u> </u>	68	•

Information has been supplied by the marina operator.

G Essence D Diesel Del. Delivered N Naphta P Propane M Mechanic H Hull Toilet
Shower

### Distances between Montréal and Sept-Îles

	Montre	éal		]																
Sorel	38	Sorel			]															
Trois-Rivières	70	32	Trois-F	Rivières			_													
Québec	138	100	68	Québe	:C			_												
La Malbaie	207	169	137	69	La Mal	baie			_											
Rivière-du-Loup	232	194	162	94	41	Rivière	-du-Lo	up												
Île Rouge	242	204	172	104	35	14	Île Roı	uge			_									
Tadoussac	244	206	174	106	38	17	3	Tadou	ssac			_								
La Baie	295	257	225	157	89	68	54	51	La Bai	е			_							
Chicoutimi	304	266	234	166	99	78	64	61	10	Chicou	ıtimi									
Anse aux Basques	258	220	188	120	51	30	16	17	68	77	Anse a	aux Bas	sques		_					
Rimouski	289	251	219	151	84	63	49	52	103	112	34	Rimou	ski			_				
Betsiamites	308	270	238	170	103	82	68	71	122	131	53	29	Betsia	mites			_			
Baie-Comeau	335	297	265	197	130	109	95	98	149	158	80	49	34	Baie-C	omeau	1		_		
Matane	342	304	272	204	134	113	99	102	153	162	84	45	44	32	Matan	e				
Godbout	350	312	280	212	143	122	108	111	162	171	93	62	47	22	28	Godbo	out			
Port-Cartier	408	370	338	270	201	180	166	169	220	229	151	118	104	79	75	58	Port-C	artier		
Sept-Îles	426	388	356	288	216	195	181	184	235	244	166	134	121	97	92	75	18	Sept-Île	S	

Distances are expressed to the nearest even nautical mile.

### Distances between Québec and the North Shore of the St. Lawrence

		]																					
	Québe	C C		]																			
PRivSt-François	43	PRiv.	-St-Fra	nçois	]																		
Les Éboulements	54	11	Les Ét	oulem	ents	]																	
La Malbaie	69	26	15	La Ma	lbaie																		
Saint-Siméon	86	43	32	17	Saint-S	Siméon																	
Tadoussac	106	61	50	38	18	Tadou	ssac			_													
La Baie	157	112	101	89	69	51	La Bai	е			_												
Chicoutimi	166	122	111	99	79	61	10	Chicou	utimi			_											
Anse aux Basques	120	77	66	51	35	17	68	77	Anse a	ux Bas	ques												
Forestville	146	103	92	78	64	46	97	106	28	Forest	ville			_									
Baie-Comeau	197	155	145	130	113	98	149	158	80	52	Baie-C	omeau			_								
Port-Cartier	270	227	216	201	184	169	220	229	151	127	79	Port-C				_							
Sept-Îles	288	245	234	216	203	184	235	244	166	146	97	18	Sept-Îl	es									
Mingan	369	326	315	297	284	265	316	325	247	227	178	99	81	Minga	n								
Havre-Saint-Pierre	386	343	332	314	301	282	333	342	264	244	195	116	98	17	Havre-	-Saint-F	erre		_				
Baie-Johan-Beetz	421	378	367	349	336	317	368	377	299	279	230	151	133	52	35	Baie-J	ohan-B	eetz		_			
Natashquan	464	421	410	392	379	360	411	420	342	322	273	194	176	95	78	43	Natash	nquan			_		
Kegaska	496	453	442	424	411	392	443	452	374	354	305	226	208	127	110	74	32	Kegasl	ka			_	
La Romaine	525	482	471	453	440	421	472	481	403	383	334	255	237	156	139	103	61	29	La Roi	maine		<u> </u>	
Cap Whittle	549	506	495	477	464	445	496	505	427	407	358	279	261	180	163	127	85	53	24	Cap W	/hittle		
Harrington Harbour	589	546	535	517	504	485	536	545	467	447	398	319	301	220	203	167	125	93	64	40	Harrin	gton Harb	our
Blanc-Sablon	699	656	645	627	614	595	646	655	577	557	508	429	411	330	313	277	235	203	174	150	110	Blanc-Sa	blon
Belle-Isle	775	732	721	703	690	671	722	731	653	633	584	505	487	406	389	353	311	279	250	226	186	76 Be	elle-Isle

Distances are expressed to the nearest even nautical mile.

### Distances between Québec (QC) and:

		٧	ia Strait o	of
		Canso	Cabot	Belle Isle
Argentia (NL, Canada)	809			
Baltimore (MD, U.S.A.)		1,635		
Boston (MA, U.S.A.)		1,114	1,174	
Charleston (SC, U.S.A.)			1,866	
Charlottetown (PE, Canada)	574			
Chatham (NB, Canada)	493			
Cherbourg (France)			2,870	2,756
Churchill (MB, Canada)				2,310
Colon (Panama)			3,052	
Dalhousie (NB, Canada)	477			
Digby (NS, Canada)			950	
Frederiskshaab (Greenland)	1,767			
Gaspé (QC, Canada)	376			
Havana (Cuba)			2,399	
Halifax (NS, Canada)		761	821	
Hamilton (Bermuda)			1,498	
Ivigtut (Greenland)				1,338
Jacksonville (FL, U.S.A.)			2,065	
Key West (FL, U.S.A.)			2,338	
Lewisporte (NL, Canada)				868
Lisbon (Portugal)			2,809	
Liverpool (England)			2,837	2 ,712
London (England)			3,086	2,972
New York (New York, U.S.A.)			1,386	
Norfolk (VA, U.S.A.)			1,566	
Philadelphia (PA, U.S.A.)			1,537	
Ponta Delgada (Azores, Portugal)	2,153			
Port Hawkesbury (NS, Canada)		583		
Pictou (NS, Canada)	576			
Portland (ME, U.S.A.)			1,132	
Reykjavik (Iceland)				1,996
St. George's Harbour (NL, Canada)	573			
Saint-John (NB, Canada)			1,075	
St. John's (NL, Canada)			909	
Saint-Pierre (Île de Saint-Pierre, France)			703	
San Juan (Porto Rico)			2,301	
Savannah (GA, U.S.A.)			1,939	
Shelburne (NS, Canada)			916	
Southampton (England)			2,905	2 ,791
Sydney (NS, Canada)			601	
Yarmouth (NS, Canada)		976	1,036	

All distances are in nautical miles and by the most direct route.

QUÉBEC (QC) — 46°48'N, 71°23'W

		JAN	FEB	MAR	APR	MAY	JUNE	JULY	AUG	SEP	OCT	NOV	DEC	YEAR
Temperatures														
Daily Maximum Temperature	°C	-7.5	-6.0	0.0	7.9	16.8	22.3	24.9	23.1	17.9	11.1	3.2	-5.0	9.1
Daily Minimum Temperature	°C	-16.6	-15.6	-9.1	-1.5	4.8	10.4	13.2	11.9	7.2	2.1	-3.6	-13.1	-0.8
Daily Temperature Extreme Maximum Temperature	°C °C	-12.1	-10.8	-4.5	3.3	10.8	16.4 33.9	19.1	17.5	12.6 33.9	6.6	-0.2	-9.0	4.1
Extreme Minimum Temperature	°C	10.0 -35.0	11.7 -36.1	17.8 -30.0	26.7 -18.9	33.0 -7.8	-0.6	35.6 3.9	34.4 2.2	-4.8	28.3 -10.0	20.0 -24.0	13.9 -32.2	35.6 -36.1
Precipitation														
Rainfall	mm	17.2	11.2	26.1	55.1	85.9	109.9	116.6	117.1	119.4	86.4	62.9	28.6	836.4
Snowfall	cm	77.5	70.2	54.2	16.2	0.9	T	0.0	0.0	T	4.4	33.9	86.1	343.4
Total Precipitation	mm	89.8	78.1	82.0	72.8	86.9	109.9	116.6	117.1	119.4	90.7	97.1	113.6	1174.0
Rainfall in 24 hours	mm	34.2	33.0	56.9	55.4	43.2	78.0	59.9	55.4	81.2	56.9	45.5	43.4	81.2
Snowfall in 24 hours Greatest Precipitation in 24 hours	cm mm	32.3 41.0	29.2 39.6	43.9 63.5	33.0 55.4	7.1 43.2	0.3 78.0	0.0 59.9	0.0 55.4	T 81.2	17.3 56.9	30.5 45.7	35.6 47.8	43.9 81.2
	111111	41.0	39.0	03.3	33.4	43.2	76.0	39.9	33.4	01.2	30.9	43.7	47.0	01.2
Days with		2	2		10	12	1.4	1.4	1.4	1.4	12	10		115
Rain Snow		3 17	2 14	4 11	10 4	13	14 *	14 0	14 0	14 0	13 1	10 9	4 17	115 73
Precipitation		18	15	13	12	13	14	14	14	14	13	16	19	175
Fog		2	2	3	3	2	2	2	3	4	3	5	4	35
Thunder		*	0	*	1	2	5	7	5	3	1	*	*	24
Mean Sea Level Pressure	kPa	101.5	101.5	101.4	101.4	101.4	101.3	101.3	101.4	101.6	101.6	101.5	101.6	101.5
Relative Humidity	%	75	72	71	67	64	70	72	74	77	75	79	77	73
Cloud Amount Scale	0-10	6.6	6.3	5.9	6.3	6.3	6.4	5.9	5.5	5.8	6.1	7.4	6.8	6.3
Wind														
Percentage Frequency	N	4.2	4.5	4.8	4.9	6.2	5.8	6.5	7.7	7.0	6.2	5.4	5.3	5.7
	NNE	4.1	4.0	4.0	3.7	3.7	3.4	3.4	3.9	4.5	4.6	4.3	3.9	3.9
	NE ENE	6.3 12.6	6.9 14.4	8.0 16.6	8.0 19.5	7.4 18.4	4.7 12.0	6.7 7.6	5.7 8.0	7.1 10.6	7.8 13.1	7.7 15.6	7.2 14.7	7.0 13.6
	E	3.0	3.8	6.6	8.4	8.0	6.6	4.5	4.5	5.1	4.6	6.3	4.5	5.5
	ESE	0.4	0.5	0.9	1.4	1.2	1.0	1.0	0.8	0.8	0.8	0.8	0.6	0.8
	SE	0.3	0.3	0.5	0.7	0.7	0.9	0.8	0.8	0.7	0.4	0.4	0.4	0.6
	SSE	0.2	0.3	0.3	0.6	0.6	0.8	0.8	0.8	0.6	0.4	0.3	0.2	0.5
	S	1.1	0.8	1.2	1.5	1.6	2.1	2.2	1.6	1.5	1.2	0.9	1.0	1.4
	SSW SW	3.1 14.0	3.1 12.8	3.2 10.1	3.6 9.4	3.6 10.5	4.3 13.8	5.1 14.8	3.9 12.8	1.5 11.2	3.1 10.0	2.3 9.4	2.6 12.4	3.4 11.8
	WSW	22.7	20.8	13.3	10.4	11.9	15.3	16.4	16.2	14.3	15.9	16.3	19.3	16.1
	W	12.6	12.1	10.5	8.6	7.9	8.2	10.8	12.1	11.3	12.0	12.5	11.3	10.8
	WNW	4.0	4.2	5.8	5.5	4.7	3.8	4.7	4.4	5.1	4.9	5.0	3.9	4.7
	NW	3.1	3.1	5.1	5.4	4.9	4.0	3.7	4.2	4.3	4.0	3.4	3.1	4.0
	NNW	2.1	2.3	3.7 5.4	4.1	4.4	3.1 8.2	3.2	3.6	4.0	3.8 7.2	2.9	2.5 7.1	3.3
	Calm	6.2	6.1	3.4	4.3	4.5	6.2	9.8	9.0	8.4	1.2	6.5	/.1	6.9
Mean Speed (knots)	N NNE	4.7	5.5 4.9	5.7	5.8	5.9	5.2	4.8	5.0	4.8	5.2 4.8	4.9	5.3	5.2
	NE NE	4.8 9.0	9.1	5.1 8.3	5.1 7.9	5.1 4.7	4.8 7.6	4.2 6.2	4.5 7.1	4.5 6.9	7.9	4.5 7.9	4.6 8.5	4.8 7.8
	ENE	13.0	12.9	11.9	11.0	10.3	9.4	8.3	8.4	9.1	10.2	11.0	12.0	10.6
	E	9.4	9.6	9.7	9.7	9.0	8.0	6.6	7.3	7.1	8.1	9.8	10.6	8.7
	ESE	4.1	4.4	5.2	6.3	5.6	5.0	4.9	5.1	5.0	5.2	5.7	4.4	5.1
	SE	3.0	3.8	3.7	4.8	5.5	4.8	4.4	4.6	4.2	4.6	5.2	4.4	4.4
	SSE	3.5	3.9	3.6	4.4	5.5	4.4	4.5	4.2	3.6	4.3	4.4	3.9	4.2
	S SSW	4.9 8.5	4.9 8.9	5.1 8.9	5.1 8.4	6.6 8.9	5.8 8.4	5.4 8.2	5.0 7.4	5.5 7.6	6.0 7.7	4.8 8.3	5.0 7.9	5.3 8.3
	SW	12.0	12.2	11.9	9.9	10.9	10.1	9.1	8.8	9.3	9.5	10.6	11.0	10.5
	WSW	13.0	12.8	12.1	10.7	11.0	9.9	9.0	9.1	9.7	10.2	10.9	12.3	10.9
	W	11.5	11.4	11.8	10.3	10.3	8.9	8.3	8.5	8.7	9.8	10.2	11.4	10.1
	WNW	11.4	10.3	11.3	10.7	10.7	9.8	8.9	8.5	8.7	9.4	9.9	10.3	10.0
	NW NNW	8.8	9.9 8.6	10.1	9.4 8.5	9.9	8.3	7.3 6.3	7.2 6.2	7.7 6.3	9.1 7.7	8.2	9.1	8.7
	NNW Directions	7.3 10.2	8.6 10.2	9.4 9.7	8.5 9.0	9.1 8.9	7.0 7.8	6.3 6.9	6.2 7.0	6.3 7.2	7.7 8.1	7.5 8.7	9.7 9.6	7.8 8.6
Extreme Maximum Hourly Speed		45.4	52.4	44.3	38.9	38.9	34.6	41.6	34.6	38.9	43.2	47.0	38.9	52.4
• •		W	SW	sw	ENE	WSW	SW	NW	SW	ENE	WNW	ENE	**	SW
Gust		58.9	61.0	59.9	54.5	62.6	95.6	74.0	52.9	74.0	59.9	61.0	61.0	95.6
		W	ENE	ENE	NE	WSW	WNW	WNW	WNW	W	WNW	ENE	ENE	WNW

Notes:

<sup>\*</sup> Average of less than one but greater than zero \*\* More than one direction

T = Trace Amount (less than 0.1 mm liquid precipitation or less than 0.1 cm snowfall) Number of days with precipitation, indicates days with falls of 0.2 mm or more of rain, 0.2 cm or more of snow or 0.2 mm or more of water equivalent.

Aigle, Cap à l', C1/P76 Aigle, Gros cap à l', C1/P71 Alouettes, Batture aux, C1/P43 Alouettes, Îlet aux, C1/P43 Alouettes, Pointe aux, C1/P48 Anglais, Banc des, C1/P92 Argentenay, Pointe, C2/P22

Bagotville, C4/P67 Baie, Cap de la, C1/P123 Baie, La, C4/P67 Baie-Sainte-Catherine, C1/P44 Baie-Saint-Paul, C1/P125 Bardeaux, Anse aux, C1/P137 Barque, Anse à la, C4/P34 Barrett, Brisants, C3/P58 Basque, Cap du, C1/P50 Bassin, Le, C3/P125 Beaujeu, Banc de, C3/P112 Beaujeu, Chenal de, C3/P112 Beaujeu Ouest, Chenal de, C3/P113 Beaumont, C2/P41 Beauport, C2/P65 Beaupré, C2/P51 Bellechasse, Île de, C3/P140 Benjamin, Anse à, C4/P90 Berthier, Trou de, C3/P135 Berthier Est, Pointe de, C3/P137 Berthier-sur-Mer, C3/P135 Blanche, Île, C1/P53 Boeuf, Pointe au, C4/P50 Boischatel, C2/P62 Bon-Désir, Cap de, C1/P15 Boule, Cap de la, C4/P35 Bouleau, Pointe au, C1/P49 Bout d'en Bas, Pointe du, C1/P107 Bout d'en Haut, Pointe du, C3/P20 Brûlé, Cap, C1/P142 Brûlée, Île, C3/P81

Cacouna, C3/P54 Cacouna, Rocher de, C3/P35 Cacouna-Est, C3/P33 Camarine, Île, C1/P70 Cap-à-l'Aigle, C1/P75 Cap Brûlé, Banc du, C1/P143 Cap-Saint-Ignace, C3/P121 Caribou, Rivière, C4/P117 Carriole, Pointe à la, C1/P22 Centre, Haut-fond du, C3/P95 Chafaud aux Basques, Île du, C1/P50 Château-Richer, C2/P54 Chaudière, Rivière, C2/P116 Chenal, Haut-fond du, C3/P104 Chicoutimi, C4/P98 Claveau, Pointe, C4/P49 Cléophe, Anse à, C4/P62 Collège, Montagne du, C3/P92 Corbeaux, Cap aux, C1/P121 Corneilles, Île aux, C3/P81 Coudres, Île aux, C1/P106 Crêpes, Pointe aux, C4/P39 Croix, Anse à la, C4/P64

**D**auphine, Rivière, C2/P27 Diable, Cap au, C2/P30 Diable, Cap au, C3/P85 Diamant, Cap, C2/P104 Durand, Île à, C3/P131

**E**au, Anse à l', C4/P32 Éboulements, Mont des, C1/P90 Éboulis, Cap d', C1/P136 Église, Anse de l', C1/P129 Est, Cap à l', C4/P65 Etchemin, Rivière, C2/P112 Éternité, Baie, C4/P55 Éternité, Cap, C4/P55

**F**erme, Îlots de la, C3/P82 Fort, Pointe du, C4/P66 Fortin, Anse des, C4/P59 Foulon, Anse au, C2/P104

**G**agnon, Anse, C4/P47 Gouffre, Rivière du, C1/P124 Grande Anse, La, C4/P105 Grande-Anse Marine Terminal, C4/P106 Grande-Baie, C4/P67 Grande Batture, La, C1/P119 Grande Île, La, C3/P79 Grandes-Bergeronnes, C1/P18 Grandes Bergeronnes, Baies des, C1/P18 Grands Voiliers, Chenal des, C2/P29 Gribane, Cap, C1/P139 Gros Cacouna, Le, C3/P37 Gros-Cacouna, Port de, C3/P38 Gros Pèlerin, Le, C3/P77 Grosse Île, Haut-fond de la, C3/P132 Grosse Île, La, C3/P129 Grosse Île, Rocher de la, C3/P132 Grues, Île aux, C3/P117

**H**a! Ha!, Baie des, C4/P66 Hôpital, Rocher de l', C3/P113

lle aux Coudres, Passage de l', C1/P98 Île aux Fraises, Récif de l', C1/P69 Île aux Lièvres, Banc de l', C1/P52 Île aux Lièvres, Passe de l', C1/P65 Île aux Oies, Batture de l', C3/P111 Île Blanche, Battures de l', C1/P52 Île Blanche, Pilier de l', C1/P53 Île d'Orléans, Chenal de l', C2/P46 Île-d'Orléans, Pont de l', C2/P63 Île Rouge, Bancs de l', C1/P23 Île Rouge, Bancs de l', C3/P15 Îlet, Pointe à l', C4/P118 Îlets, Battures des, C2/P55 Îlets Rouges, Les, C4/P47 Île Verte, Rade de l', C3/P26 Islet, Pointe de l', C4/P26

Jaseux, Cap, C4/P104 John, Pointe à, C1/P19

**K**amouraska, C3/P83 Kamouraska, Îles de, C3/P79

Labranche, Cap à, C1/P119 Lacaille, Pointe à, C3/P124 Lafleur, Rivière, C2/P33 La Malbaie—Pointe-au-Pic, C1/P81 L'Ange-Gardien, C2/P59 L'Anse-à-Gilles, C3/P109 L'Anse-de-Roche, C4/P41 L'Anse-Saint-Jean, C4/P51
La Pocatière, C3/P92
La Richardière, C3/P21
Les Éboulements, C1/P105
Lévis, C2/P92
Lièvres, Île aux, C1/P64
L'Isle-aux-Coudres, C1/P113
L'Isle-aux-Grues, Archipel de, C3/P129
L'Isle-Verte, C3/P27
Long Pèlerin, Le, C3/P75
Longue Pointe, Récifs de, C1/P139
Louise, Bassin, C2/P97

**M**acPherson-LeMoine, Pointe, C3/P117 Madame, Île, C2/P24 Maheu, Rivière, C2/P33 Maillard, Cap, C1/P134 Malbaie, La, C1/P79 Malbaie, Rivière, C1/P79 Mars, Rivière à, C4/P86 Martin, Cap, C1/P103 Martinière, Pointe de la, C2/P44 Mer, Cap de la, C4/P108 Milieu, Hauts-fonds du, C3/P59 Milieu, Traverse du, C1/P96 Milieu, Traverse du, C3/P94 Montmagny, C3/P125 Montmorency, Chute, C2/P62 Montmorency, Rivière, C2/P62 Morin, Haut-fond, C1/P88 Moulin à Baude, Baie du, C1/P30 Moulin à Baude, Rivière du, C1/P30

Niche, La, C4/P58 Nid aux Corbeaux, Cap du, C1/P57 Noire, Pointe, C1/P40 Nord, Chenal du, C1/P52 Nord, Traverse du, C2/P14 Notre-Dame-des-Sept-Douleurs, C3/P20 Notre-Dame-du-Portage, C3/P72

**O**ies, Cap aux, C1/P91 Oies, Île aux, C3/P111 Orignaux, Pointe aux, C3/P87 Orléans, Île d', C2/P22 Ouelle, Rivière, C3/P90 Ouest, Cap à l', C4/P96

**P**èlerin du Jardin, Le, C3/P77 Pèlerin du Milieu, Le, C3/P77 Pèlerins, Battures des, C3/P74 Pèlerins, Les, C3/P75 Petite-Rivière-Saint-François, C1/P131 Petites Bergeronnes, Baie des, C1/P21 Petit Pèlerin, Le, C3/P77 Petit Saguenay, Anse du, C4/P48 Philippe, Anse à, C4/P85 Pierre-Laporte, Pont, C2/P119 Pierrot, Anse à, C4/P42 Pilier de Bois, Le, C3/P105 Pilier de Pierre, Le, C3/P105 Pilier du Milieu, Le, C3/P105 Pins, Pointe aux, C3/P115 Pins, Pointe aux, C4/P103 Pointe-au-Pic, see La Malbaie-Pointeau-Pic, C1/P81 Pointe-au-Pic, Port of, C1/P83 Pointe aux Vaches, Battures de la, C1/P33 Portage, Anse du, C4/P32 Port-Alfred, C4/P67 Port-au-Persil, C1/P67 Port-au-Saumon, C1/P70 Poste-Saint-Martin, C4/P115 Pot à l'Eau-de-Vie, Banc du, C3/P59 Pot à l'Eau-de-Vie, Chenal du, C3/P59 Pot à l'Eau-de-Vie, Îles du, C3/P60 Prairie, Pointe de la, C1/P118 Prêtres, Pointe aux, C2/P49 Prince, Haut-fond, C1/P35 Puiseaux, Pointe à, C2/P104

**Q**uébec, Pont de, C2/P119 Québec, Port of, C2/P66 Québec City, C2/P68 Quilles, Pointe aux, C1/P59 Quilles, Port aux, C1/P59

Reine, Quai de la, C2/P99 Rivière-du-Loup, C3/P70 Rivière du Loup, Pointe de la, C3/P65 Rivière-du-Moulin, C4/P121 Rivière-Ouelle, C3/P91 Rivière Ouelle, Pointe de la, C3/P90 Roche, Anse de, C4/P40 Rochers, Baie des, C1/P57 Rochers, Pointe des, C1/P68 Roches, Pointes des, C1/P108 Ronde, Île, C3/P32 Rouge, Cap, C1/P141 Rouge, Cap, C4/P61 Rouge, Île, C1/P24 Rouge, Île, C3/P15 Rouge, Pointe, C1/P34 Rouge, Pointe, C4/P61 Ruau, Île au, C2/P24

Sabère, Île, C1/P70
Sable, Anse de, C4/P37
Sacré-Coeur, C4/P41
Saguenay, Port, C4/P96
Saguenay, Rochers du, C1/P31
Saguenay—St. Lawrence
Marine Park, C1/P9

Saguenay-St. Lawrence Marine Park, C4/P17 Saint-André, C3/P78 Saint-André, Pointe, C3/P78 Saint-Anne, Mont, C2/P51 Saint-Basile-de-Tableau, C4/P60 Saint-Charles, Estuaire de la rivière, C2/P96 Saint-Charles, Rivière, C2/P96 Saint-Denis, C3/P86 Saint-Denis, Pointe, C3/P87 Sainte-Anne, Hauts-fonds de, C3/P95 Sainte-Anne, Rivière, C2/P51 Sainte-Anne-de-Beaupré, C2/P52 Sainte-Catherine, Baie, C1/P44 Sainte-Famille-de-l'Île-d'Orléans, C2/ P53 Sainte-Foy, C2/P125 Sainte-Marguerite, Batture, C3/P132 Sainte-Pétronille, C2/P45 Sainte-Rose-du-Nord, C4/P62 Saint-Étienne, Anse de, C4/P38 Saint-Étienne, Pointe de, C4/P38 Saint-Fidèle-de-Mont-Murray, C1/P74

Saint-François-de-l'Île-d'Orléans, C2/P23

Saint-François-Xavier-de-la-Petite-

Rivière, see Petite-Rivière-Saint-François, C1/P131 Saint-Fulgence, C4/P108 Saint-Ignace, Cap, C3/P121 Saint-Irénée, C1/P89 Saint-Jean, Anse, C4/P50 Saint-Jean, Lac, C4/P6 Saint-Jean-de-l'Île-d'Orléans, C2/P28 Saint-Jean-Port-Joli, C3/P100 Saint-Joachim, C2/P50 Saint-Joseph, Cap, C1/P108 Saint-Joseph-de-la-Rive, C1/P108 Saint-Laurent-de-l'Île-d'Orléans, C2/P35 Saint-Louis, Île, C4/P45 Saint-Michel-de-Bellechasse, C2/P31 Saint-Nicolas, Bras, C3/P125 Saint-Patrice, Trou, C2/P42 Saint-Paul, Baie, C1/P123 Saint-Pierre, Pointe, C2/P55

Saint-Roch, Hauts-fonds de, C3/P95

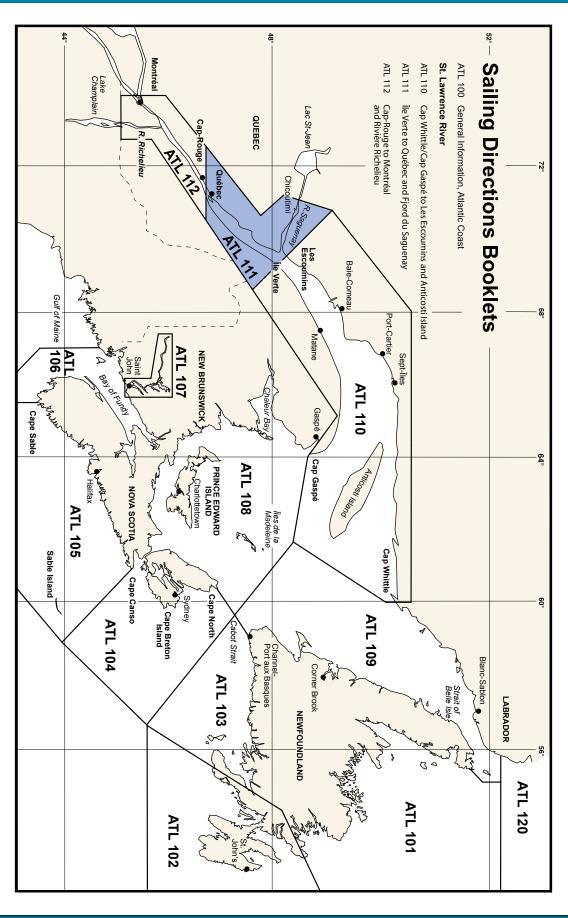
Saint-Roch, Traverse de, C3/P95 Saint-Roch-des-Aulnaies, C3/P98 Saint-Romuald, C2/P112 Saint-Siméon, C1/P60 Saint-Thomas, Banc de, C3/P122 Saint-Thomas, Chenal de, C3/P134 Saint-Thomas, Pointe, C3/P124 Saint-Vallier, C3/P141 Saint-Vallier, Pointe de, C3/P141 Sault, Le, C2/P123 Sault-au-Cochon, C1/P136 Saumon, Cap au, C1/P68 Sauvage, Pointe, C1/P21 Search and Rescue, C1/P14 Search and Rescue, C2/P83 Search and Rescue, C3/P13 Search and Rescue, C4/P22 Sillery, C2/P113 Sottise, Île la, C3/P132 Sud, Chenal du, C3/P14 Sud, Chenal du, C3/P89 Sud, Rivière du, C3/P125

Tabatière, Anse de, C4/P53
Tableau, Le, C4/P60
Tadoussac, C4/P25
Tadoussac, Baie de, C4/P24
Tête au Chien, Cap de la, C1/P58
Théophile, Anse, C4/P62
Tourmente, Cap, C2/P20
Trinité, Baie, C4/P59
Trinité, Cap, C4/P57

Vaches, Pointe aux, C1/P33 Valin, Rivière, C4/P116 Veillon, Roche à, C3/P105 Verte, Île, C3/P20 Verte, Pointe, C3/P135

Wye, Rocher, C3/P134

**X**avier, Anse, C4/P62 Xavier, Pointe à, C1/P60



### **Newfoundland and Labrador**

- ATL 101 Northeast and East Coasts
- L 102 East and South Coasts
- ATL 103 Southwest Coast
- ATL 120 Camp Islands to Hamilton Inlet (including Lake Melville)

## Nova Scotia (Atlantic Coast) and Bay of Fundy

- ATL 104 Cape North to Cape Canso (including Bras d'Or Lake)
- ATL 105 Cape Canso to Cape Sable (including Sable Island)
- ATL 106 Gulf of Maine and Bay of Fundy
- ATL 107 Saint John River

### Gulf of St. Lawrence

ATL 108 Gulf of St. Lawrence (Southwest Portion)
ATL 109 Gulf of St. Lawrence (Northeast Portion)

